



Nomination to UNESCO for Biosphere Reserve status of Voxnadalen Sweden, June $5\,2018$

Imprint

Application documents and contact details are available on our website: www.voxnadalen.org/nomination-form

Editors:

Hanna Alfredsson (Coordinator Biosphere Candidate Voxnadalen) Fia Johannessen (Ovanåker Municipality)

Authors:

Hanna Alfredsson (Coordinator Biosphere Candidate Voxnadalen), Katarina Eriksson (Balder Arkeologi), Olle Berglund (Biosphere Coordination Office), Jens Hansen (former coordinator Biosphere Candidate Voxnadalen), Fia Johannessen (Ovanåker Municipality), Daniel Jansson (Bollnäs Municipality), Kent Hägg (Swedish Forest Agency), Jan Hedman.

Maps:

Annika Ottenbäck, Jens Olsson, Marie Eriksson and Fia Johannessen (all Ovanåker Municipality)

Photograph on front cover:

View over Lake Sässman. Photography: Jonas Löf.

Acknowledgements

We are grateful to EVERYONE who has contributed ideas or expertise, provided inspiration or taken time to give us their views on the two draft documents. Your help has improved the application immensely. Our thanks also to Edsbyn Photography Club for providing photos for the application.

INTRODUCTION

Biosphere reserves are areas of terrestrial and coastal/marine ecosystems, or a combination thereof, which are internationally recognized within the framework of UNESCO's Programme on Man and the Biosphere (MAB) They are established to promote and demonstrate a balanced relationship between humans and the biosphere. Biosphere reserves are designated by the International Coordinating Council of the MAB Programme at the request of the State concerned. Individual biosphere reserves remain under the sovereign jurisdiction of the State where they are situated. Collectively, all biosphere reserves form a World Network in which participation by States is voluntary.

The World Network is governed by the Statutory Framework adopted by the UNESCO General Conference in 1995 which presents the definition, objectives, criteria and the designation procedure for biosphere reserves. The actions recommended for the implementation of biosphere reserves are set out in the "Seville Strategy" and were further developed in the Madrid Action Plan (2008–2013). These documents should be used as basic references for the completion of this nomination form.

The information presented on this nomination form will be used in a number of ways by UNESCO:

- a) for examination of the site by the International Advisory Committee for Biosphere Reserves and by the Bureau of the MAB International Coordinating Council;
- b) for use in a world-wide accessible information system, notably the UNESCO-MABnet and publications, facilitating communications and interaction amongst persons interested in biosphere reserves throughout the world.

The nomination form consists of three parts:

Part one is a summary indicating how the nominated area responds to the functions and criteria for biosphere reserves set out in the Statutory Framework, and presents the signatures of endorsements for the nomination from the authorities concerned. Part two is more descriptive and detailed, referring to the human, physical and biological characteristics as well as to the institutional aspects. Part three consists of two annexes: the first annex will be used to update the Directory of Biosphere Reserves on the MABnet, once the site has been approved as a biosphere reserve. The second annex will be used to provide promotional and communication materials of the biosphere reserve. Tables, illustrations and maps as appropriate throughout the nomination form are welcomed.

The form should be completed in English, French or Spanish. Two copies should be sent to the Secretariat, as follows:

- The original hard copy, with the original signatures, letters of endorsement, zonation map and supporting documents. This should be sent to the Secretariat through the Official UNESCO channels, i.e. via the National Commission for UNESCO and/or the Permanent Delegation to UNESCO;
- 2. An electronic version (on diskette, CD, etc.) of the nomination forms and of maps (especially the zonation map). This can be sent directly to the MAB Secretariat:

Contents

I	Sum	nmary	9
1	Prop	posed name of the biosphere reserve	10
2	Nan	ne of the country	10
3		illment of the three functions of Biosphere Reserves	11
	3.1	Conservation - contribute to the conservation of landscapes, ecosystems, species and genetic variation	S- 11
	3.3	culturally and ecologically sustainable Logistic support - support for demonstration projects, environmental education and training, research and monitoring related to local, regional, national and global issues of conservation and	16
		sustainable development	21
4		eria for designation as a Biosphere erve	28
	4.1	Encompass a mosaic of ecological systems representative of major biogeographic region(s), including a gradation of human in-	20
	4.2		28 30
	4.3	Provide an opportunity to explore and demonstrate approaches to sustainable development on a regional scale	32
	4.4	Have an appropriate size to serve the three functions of biosphere reserves	33
	4.5 4.6	Through appropriate zonation	33
	4.7	and the carrying out of the functions of a biosphere reserve Mechanisms for implementation	36 38
5.	Endo	prsements	41
II	Des	scription	57
6		ation (coordinates and map(s))	58
	6.1	Provide the biosphere reserve's standard geographical coordinates (all projected under WGS 84)	58

	6.2	Provide a map(s) on a topographic layer of the precise location and delimitation of the three zones of the biosphere reserve (Map(s) shall be provided in both paper and electronic copies). Shapefiles (also in WGS 84 projection system) used to produce the map must be attached to the electronic copy of the form	58
7		(see map) 3 Core Area, Buffer Zone, Transition Area	61 61
8	Biog	eographical region	67
9	9.1	Historical	68 68 73
	9.39.4	What are the rules (including customary or traditional) of land use in and access to each zone of the biosphere reserve? Describe women's and men's different levels of access to and control over resources	74 80
10	10.1- 10.4 10.5 10.6	an population of proposed Biosphere Reserve 3 Core Area, Buffer Zone, Transition Area Brief description of local communities living within or near the proposed biosphere reserve Name(s) of the major settlement(s) within and near the proposed biosphere reserve with reference to the map (section 6.2): Cultural significance Specify the number of spoken and written languages (including ethnic, minority and endangered languages) in the biosphere reserve.	81 81 81 81 82
11	11.1 11.2 11.3 11.4	hysical Characteristics Altitudinal range Climate Geology, geomorphology, soils Bioclimatic zone: Biological characteristics	95 95 95 97 98
12		•	113
	12.2	Specify whether indicators of ecosystem services are used to evaluate the three functions (conservation, development and logis-	- 113 117

	12.4	Specify whether any ecosystem services assessment has been done for the proposed biosphere reserve. If yes, is this assessment used to develop the management plan?	117
13		Describe the main objectives of the proposed biosphere reserve, integrating the three functions (conservation, development and logistic), presented below (sections 14 to 16), including components of biological and cultural diversity. Please specify the indi-	123
	13.2	rect pressures and/or organizational issues	123
	13.3	reserve	124
	13.4	the biosphere reserve	131132
	13.5	How will stakeholder involvement in implementing and managing the biosphere reserve be fostered?	136
	13.6	What are the expected main sources of resources (financial, material and human) to implement the objectives of the biosphere	
14	Con	reserve and projects within it?	137139
	14.114.2	At the level of landscapes and ecosystems (including soils, water and climate): At the level of species and ecosystem diversity: At the level of genetic diversity:	139 144 151
15	Dev	elopment Function	154
15	15.115.2	Potential for fostering economic and human development which is socio-culturally and ecologically sustainable	154 154 159
15	15.1 15.2 15.3	Potential for fostering economic and human development which is socio-culturally and ecologically sustainable	154
15	15.1 15.2 15.3 15.4	Potential for fostering economic and human development which is socio-culturally and ecologically sustainable	154 159
	15.1 15.2 15.3 15.4 15.5 15.6 Logi	Potential for fostering economic and human development which is socio-culturally and ecologically sustainable	154 159 163 165 169 170
	15.1 15.2 15.3 15.4 15.5 15.6 Logi 16.1 16.2 16.3	Potential for fostering economic and human development which is socio-culturally and ecologically sustainable	154 159 163 165 169 170
	15.1 15.2 15.3 15.4 15.5 15.6 Logi 16.1 16.2 16.3	Potential for fostering economic and human development which is socio-culturally and ecologically sustainable	154 159 163 165 169 170 173 173 177
16	15.1 15.2 15.3 15.4 15.5 15.6 Logi 16.1 16.2 16.3 16.4 Gov 17.1 17.2	Potential for fostering economic and human development which is socio-culturally and ecologically sustainable	154 159 163 165 169 170 173 177 179

	17.5 Conclusions:	197
18	Special designations	199
19	Supporting documents (to be submitted with nomination form) 19.1 Location and zonation map with coordinates	220
	19.4 List of land use and management/cooperation plans	245 254 258
20	Addresses 20.1 Contact address of the proposed biosphere reserve:	298 298
Ш	Annex	300
I	MABnet Directory of Biosphere Reserves Biosphere Reserve Description	301
II	Promotion and Communication Materials For the Proposed Biosphere Reserve	307

Part I Summary

1. PROPOSED NAME OF THE BIOSPHERE RESERVE

Voxnadalen

2. NAME OF THE COUNTRY

Sweden



Figure 2.1: Hamra National Park. Photography: Stefan Person

FULLFILLMENT OF THE THREE FUNCTIONS OF BIOSPHERE RESERVES

3.1. Conservation - contribute to the conservation of landscapes, ecosystems, species and genetic variation.

The planned biosphere reserve is 342 000 ha in size and is situated in the northern Scandinavian zone of coniferous forest. Currently, there are relatively few biosphere reserves in this part of the world.

The geographical area of the planned biosphere reserve largely encompasses the catchment area of the River Voxnan and involves two Swedish provinces: Hälsingland and Dalarna (Fig. 3.1). The geographical delimitation is therefore largely based on the natural conditions of the area, in contrast to administrative borders. This emphasises that the natural conditions are an essential basis in the sustainable use of the landscape.

Extensive boreal woodlands dominate the north-western and less populated parts, while open farmland is predominant in the south-easterly more densely populated areas. River Voxnan runs through the whole area. The source of the river is in the province of Härjedalen and it flows out into River Ljusnan; its total length is 190 km (Fig. 3.2).

Extensive woodlands

Woodlands cover 80–90% of the planned biosphere reserve. Most of the forests are impacted by humans, mainly through forestry work. Nevertheless, several core areas of the forest remain, chiefly in the form of protected areas. In the older part of Hamra National Park (1382 ha), which was established as early as in 1909, one of the few untouched coniferous forests in mid–Sweden is still standing (Fig. 3.6). Many of the nature



Figure 3.1: The location of the planned biosphere reserve in Sweden

reserves and Natura 2000 sites in the planned biosphere reserve contain forests with characteristics of natural woodland, where old pines (*Pinus sylvestris*) grow, several hundred years of age and scarred by fire; there are old mixed coniferous forests, an abundance of dead wood and many rare species of mosses, lichens, fungi and insects. Some of the insects



Figure 3.2: The River Voxnans and the River Ljusnans location to the planned biosphere reserve. (the River Ljusnan continues both in the north and south.)

encountered in the forests of the Grytaberg area (Table 7.2) are only rarely found and registered in other parts of the country. A total of 37 red listed species of insects have been observed in Grytaberg.

Parts of the woodlands are areas of National Interest for nature conservation and outdoor recreation. This means that the nature and outdoor recreation values of the woodland are estimated to be of weight for the whole country. Specific regulations are stated in Swedish environmental legislation (Section 9.3) concerning areas of national interest for nature conservation and outdoor recreation. In the forests of the area, there are also many cultural heritage sites, remains of the historical use of the forest; these include trapping pits and the bottom layer of old charcoal kilns. The multitude of charcoal production sites illustrate the significance of forest use during the era of iron production and industrial iron mills (Section 9.1).

River Voxnan – a life-giving artery through the landscape

The River Voxnan runs like a life-giving artery through the planned biosphere reserve. The river glistens with added splendour along the Hylströmmen rapids (Fig. 3.4); with its drop of 23 metres, it is the highest waterfall of southern Norrland. From the 1970s on until the mid-1990s, a long-term conflict raged between those who advocated for the regulation of Hylströmmen for hydroelectric power and those in support of keeping Hylströmmen intact. This political issue was determined in 1993, when the government decided to designate parts of the River Voxnan that are situated upstream from Vallhaga (i.e. including Hylströmmen) as an area of national interest for protected water (Fig. 9.3). This means that no new hydro power, regulation of water or transfer of water for the purpose of producing energy is permitted in the area. The upper parts of the River Voxnan are today the only long unregulated forest river left, with rapids and waterfalls, in southern Norrland.

The western part of River Voxnan is also a nature reserve (Fig. 4.5), which includes the river and all land within 10 metres of the shore and an extended area by Hylströmmen. The same area, or parts of it, is an area of national interest for nature conservation and outdoor recreation; it is furthermore included in EU's network of Natura 2000 sites. Further, the River Voxnan is designated as Valuable Waters in the *National Strategy for Protection of Natural*

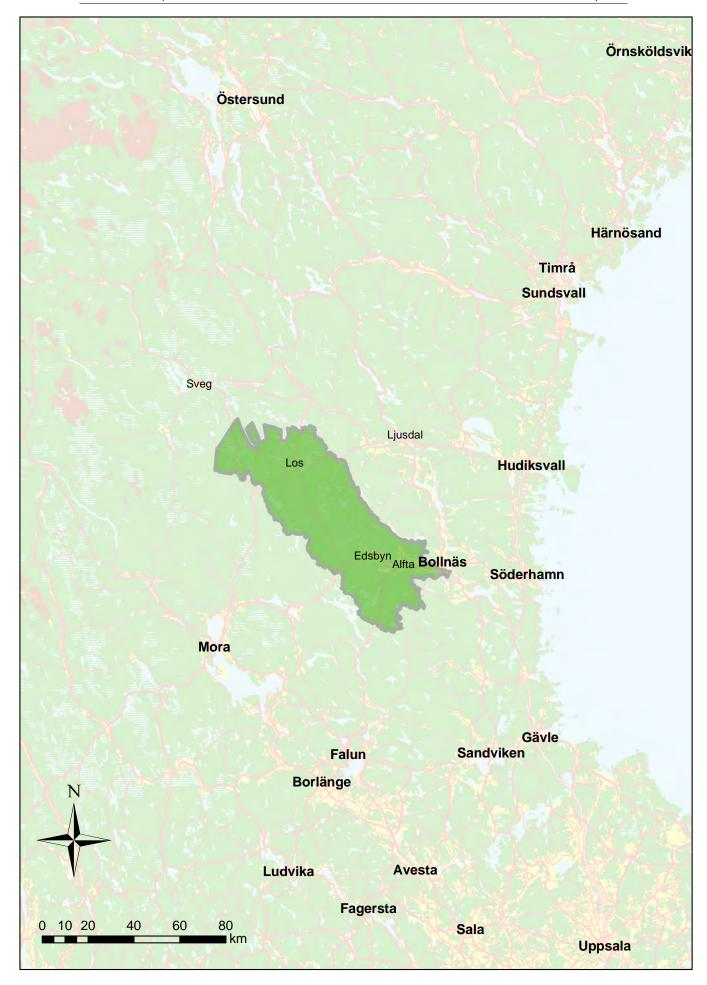


Figure 3.3: Mid-Sweden and the outer borders of the planned biosphere reserve



Figure 3.4: A beautiful winter scene at Hylströmmen rapids in the River Voxnan. Photography: Johnny Eng

and Heritage environments – intermediate objective 1, Flourishing Lakes and Streams.

Many red-listed species live in the River Voxnan and its tributaries, among others, freshwater pearl mussel (*Margaritifera margaritifera*) and noble crayfish (*Astacus astacus*). These are of considerable interest to conservation objectives both nationally and at a global level. Heritage environments alongside the River Voxnan and its tributaries, primarily the numerous remains from the log-driving era (Section 9.1), illustrate the history of the area and are a reminiscence of one of the foundation stones of the development and prosperity of the region (Section 10.6).

A large number of lakes and wetland environments occur in the area, many of these are significant localities for nesting and visiting birds. The Sässman area (Natura 2000) is a mosaic landscape of cultivated fields, deciduous forests, tarns and wetlands (Fig. 4.2), where over 200 different kinds of birds have been observed. Within easy access of the community, the Sässman area is thus one of Hälsingland's most interesting localities for migrating birds. Many rare and red-listed birds have been sighted here. Several of the wetland environments also have high botanical values; the occurrence of rare orchids and plants that require lime soils establish these plant localities as the most important rich fen environments of the region.

The landscape of the summer farms – a core value

The planned biosphere reserve is situated in the mid-Swedish woodlands and include the provinces of Hälsingland and Dalarna. In this part of Sweden, the transhumance practice of summer farming (Fact file 1, Section 10.6) is a characteristic feature and an important part of the cultural heritage of the area.

The history of summer farming can be traced back to the Middle Ages. Today, only a small proportion of the old summer farms are still farmed in the traditional way. However, the Gävleborg and Dalarna Counties belong to the parts of the country that still have the largest acreage of summer farm pasture in Sweden. In Gävleborg County, the best-preserved summer farm buildings, with their pasture and cultivated fields, are situated in the planned biosphere reserve. These areas of summer farms originate from a period between the eighteenth century and the mid-twentieth century. Together with the surrounding forests, with paths and roads between the summer farms and villages, boundary marks and traces of grazed land, an interesting entirety is formed that is unique in Sweden. Well-kept meadows and pastureland surrounding the summer farms have high natural values. Within the area, there are two

Fact file 1: Summer farming

In the traditional transhumance practice of summer farming, the animals (sheep, goats and cattle) of the farm are moved seasonally from the home farm to the pasture of the summer farm. The summer farms, usually consisting of a cottage, a small barn and a cellar, are situated in a forest or by a mountain. The purpose of summer farming is to utilise the natural forage resources of the forest or mountain. Traditionally, the grazing animals can roam freely. In the meantime, the land of the home farm can be used for cultivating crops of cereal and winter fodder. Section 11.6 contains a more detailed description of the history of summer farming. The photo below is taken at Våsbo summer farm around the year 1920; it shows the women who worked at the summer farm, looking after the cows and goats. Photography: Ovanåker Local History Society.



Natura 2000 sites and one culture heritage reserve (Table 7.2), with well-preserved meadows and semi-natural pastureland where there are haybarns and summer farm buildings (Fig. 3.5), and a flora that thrives on maintained land. Consequently, the summer farms of the area constitute important core values for the planned biosphere reserve, in reference to both natural values and the heritage environment.

Diversity of species and protected areas

In sum, the planned biosphere reserve contains a number of protected areas; together, these cover a manifold of valuable ecosystems and cultural heritage sites. In total, there is one National Park (Hamra National Park) in the area, 16 nature reserves, 25 Natura 2000 sites, one cultural heritage reserve (Våsbo Fäbodar Summer Farm) and one UNESCO World Heritage Site (The decorated Farmhouses of Hälsingland).

Land owners and forestry companies, moreover, have voluntarily set aside productive woodlands for nature conservation reasons. A total of approximately 7,700 ha of woodlands have been set aside from forestry work through voluntary nature conservation agreements, settled between landowners and involved authorities. Today, most of the forest owners of the

area are certified according to the certification system of FSC (Forest Stewardship Council) and/or PEFC (Programme for the Endorsement of Forest Certification). Areas of forest land are also voluntarily set aside for nature conservation purposes in accordance with these certification programmes.

So far, a total of 274 nationally red-listed species (*ArtDatabanken* – The Swedish Species Information Centre) and 16 internationally red-listed species (IUCN) have been observed in the area. Among the species listed in the EU Birds Directive and the EU Habitats Directive, 97 and 38 species, respectively, have been observed in the area.

3.2. Development – foster economic and human development which is socioculturally and ecologically sustainable

Local activity and partnerships

Various initiatives to promote sustainable development are undertaken in the area by a range of stakeholders, including the municipalities, different authorities, the local business sector and voluntary sector organisations. The proposed biosphere reserve (Fig. 3.3) involves four municipalities: Ovanåker, Ljusdal, Bollnäs and Rättvik (Table 6.2; Fig. 6.1). Sweden's municipalities are politically and democratically-controlled organisations for local self-government and have primary responsibility for management of the biosphere reserve.

The municipalities involved work on various sustainability issues based on Sweden's national environmental objectives (page 128). In adopting local environmental objectives, the municipalities are adapting Sweden's national environmental objectives to local circumstances and challenges (Annex IV – VI). Rättvik Municipality was quick to embark upon a political process to integrate the 2030 Agenda and the Sustainable Development Goals (SDGs) into work on sustainability at a local level. Ovanåker, Ljusdal and Bollnäs municipalities are also members of the non-profit making National Association of Swedish Eco-municipalities (Sveriges Ekokommuner, SEKOM). SEKOM is a national collaborative organisation for municipalities, county councils and regions whose aim is to foster community development that is ecologically, socially and financially sustainable.

The local environmental objectives have generated initiatives to reduce the impact of the municipalities on the climate, including energy efficiency measures and the introduction of fossil fuel-free energy systems in municipal buildings. The municipalities' Energy and Climate Advisers give residents free, independent advice on energy efficiency. Ovanåker, Ljusdal and Bollnäs municipalities have also invested in charging points for electric cars. These are located in the larger urban areas and are easily accessible.

Action is also being taken to increase the proportion of organic and locally-produced food in municipal kitchens (schools, care homes etc.). As part of Rättvik Municipality's 'Reclaim' (Återtag) project, cattle from the local college for land-based studies are allowed to graze on the municipality's grassland. The meat is then served in schools and serves as an example of a closed, locally-produced system. In Bollnäs Municipality kitchens, the proportion of the ingredients that are locally-produced is currently amongst the highest of all municipalities in Sweden.

There is some collaboration between the local municipalities around sustainability. For example:

• Work on the Development Plan for Fishery Resources and Water Conservation in the Ljusnan-Voxnan Catchment Area (*Utvecklingsplan för fiskresursen och vattenvård i Ljusnan-Voxnans avrinningsområde*) is being undertaken as a joint project by Bollnäs, Ljusdal and Ovanåker municipalities. The main aim is to produce a new fisheries conservation plan that will improve ecological values in the River Voxnan and its tributaries



Figure 3.5: Våsbo Fäbodar Summer Farm cultural heritage reserve. Animals graze here as they did before, but the buildings are now mainly used as holiday homes. Photography: lonas Löf.

- The "Fishing in the Middle of Sweden" (FIMS) project, which aims to attract European recreational anglers to the area, is funded by Region Gävleborg and the municipalities in Hälsingland province, including Ovanåker, Ljusdal and Bollnäs
- The municipalities' Energy and Climate Advisers work together on a variety of awareness campaigns targeted at the general public
- Region Gävleborg runs a collaboration platform for all the municipalities in the region, including Ovanåker, Ljusdal and Bollnäs, and Gävleborg County Administrative Board. The platform runs regional environmental, energy and climate-related projects

Designation as a biosphere reserve and the work of the associated body set up during the candidacy process (Section 13) will significantly boost collaboration between the municipalities and partnerships with other stakeholders. Broader collaboration between the various players in the area, including municipalities, authorities, businesspeople and voluntary sector organisations, will lead to a series of positive synergies in local and regional work on sustainability.

To implement the 2030 Agenda and the SDGs, the various sectors and players need to work together by sharing knowledge, expertise and resources. This can break down silo mentalities that create barriers between sectors. In this context, the proposed biosphere reserve (the organisation) has an important role to play in bringing the various players together and encouraging collaboration. The proposed biosphere reserve will thus complement existing authorities and organisations by acting as a neutral forum for collaboration between the various stakeholders in the area. This way of working is better able to stimulate an exchange of knowledge, learning and collaboration across non-traditional boundaries, both geographically (e.g. across municipal boundaries) and administratively (e.g. between authorities, special-interest organisations, companies and voluntary sector bodies).

Entrepreneurial spirit and an active community life

Characteristic of Voxnadalen is its entrepreneurial spirit and small-scale business activity, and also strong social networks in the form of Free Churches and sports clubs. The areas



Figure 3.6: Representatives of municipalities, authorities, companies and special-interest organisations gathered in Hamra National Park to discuss the proposed biosphere reserve. Photography: Kent Backeby.

around the two largest urban centres, Edsbyn and Alfta (Fig. 3.3) have evolved over the years from farming communities into industrialised communities. The many small businesses and the larger-scale industrial activity are very much associated with the forest, the area's greatest natural resource. In addition to forestry and timber processing activity, there are many companies and businesses involved in engineering and the development of modern technology. The area's two biggest firms, Svenska Fönster and Edsbyverken, are at the forefront nationally in terms of their attention to environmental and social issues. For example, Svenska Fönster and Edsbyverken, which manufacture windows and office furniture respectively, were the first companies in Sweden to offer products with the Swan ecolabel (the Swan is the official ecolabel for the Nordic countries). The state-owned ecolabelling company *Miljömärkning Sverige* is responsible for both the Swan and the EU Flower, operating on a non-profit basis on behalf of the government. The companies take their social responsibility in the area seriously, providing support for local clubs and societies, outdoor recreation and health promotion.

Volunteer-run community activity is a major force for stimulating engagement and a sense of fellowship in Voxnadalen, where the number of clubs and societies is amongst the highest in Sweden. Virtually every type of interest is catered for. Organisations range from major sports clubs with hundreds of members and impressive facilities to small, specialist groups with a few dozen active enthusiasts. Clubs, societies and businesses often come together on joint tourism projects, where they work with each other to help more people discover the potential of Voxnadalen's natural environment. One example of a partnership between local companies, associations, private individuals and Ovanåker Municipality was the joint project to build Sweden's first indoor bandy arena in Edsbyn in 2001. Another example was the initial development of the "Fishing in the Middle of Sweden" project, which is now run as a cooperative. The many Free Churches in the area are also important centres of voluntary activity, particularly in respect of social issues such as the reception and integration of refugees. Local history societies play an important role in managing and promoting the cultural heritage sites in the area. Several of the decorated Hälsingland farmhouses are managed on a voluntary basis by local history societies.

Diverse ecosystem services

Historically, the ecosystem services that forests, watercourses and cultivated land have generated for farmers have had a significant role to play in the economy, development and cultural history of the area. This is evidenced by the unique, well-preserved Hälsingland farmhouses that are now a valuable historical record of the area's development. The Decorated Farmhouses of Hälsingland were designated a World Heritage Site by UNESCO in 2009.

The areas around the two largest urban centres, Edsbyn and Alfta, have evolved from farming communities into industrialised communities. Despite this, the ecosystem services generated by forests, watercourses and cultivated land still have an important role to play in the economy and development of the area.

The innovation of new wood-based products is important for our development of a society independent of fossil fuels. A substantial portion of the economy in the region is directly related to the bioeconomy, and it is felt that there is great potential in the region for continued development in this field (Gävleborg Region – conditions and opportunities for a future bioeconomy' / Region Gävleborgs förutsättningar och möjligheter i en



Figure 3.7: Access to deadwood is important for the biodiversity of the forest. Here, in the Eco Park at Grytaberg, this dead tree is still upright. Photography: Stefan Persson.

framtida bioekonomi, NiNa Innovation, 2016). Among the region's strengths are good access to high-quality forest products, considerable expertise in and experience of handling different types of biomass, and a tradition and long experience of processing forest products. The domestic Scots pine (*Pinus sylvestris*) that grows in Hälsingland, known as *Hälsingefuran* ('Hälsingland pine'), has several sought-after properties that are directly associated with the climate in the area. Hälsingland pine (Fact file 7) is a well-known watchword for quality and particularly sought after in the furniture and woodworking industries. Svenska Fönster, the local joinery company (800 employees) mainly uses timber (Hälsingland pine) of local origin. Each day, 25 tonnes of processed timber are despatched from Svenska Fönster's Edsbyn factory.

Access to peaceful, undeveloped areas, and the right to unlimited public access to the countryside (*allemansrätten*, Section 9.3), generate cultural ecosystem services and provide a basis for the growth of nature tourism. Outdoor recreation also has health benefits, gives people an understanding of their natural surroundings and is a factor in regional development, and these are also the basis of Sweden's 10 national objectives for outdoor recreation (governmental decision, December 2012). The objectives aim to guarantee opportunities for people to enjoy the natural environment and pursue outdoor activities. Amongst the 10 objectives are 'a natural environment accessible to everyone', 'a high level of engagement and partnership working for outdoor recreation', 'sustainable regional growth and rural development' and 'outdoor recreation for good public health'. The proposed biosphere reserve is thus well placed to contribute to the fulfillment of these objectives.

Walking in the countryside is an increasingly popular pastime in Sweden, with most people saying they like to walk to experience the peace and tranquillity that nature offers. The *Helsingeskogen* cooperative was formed recently with the aim of developing the local system of trails for walking, cycling, skiing and snowmobiling, etc. The Biosphere Coordination

Office established during the process of candidacy for biosphere reserve status (Section 13) helped to set the cooperative up.

Fishing tourism, particularly that involving visitors from abroad, has also been shown to generate valuable income for rural areas ('Recreational fishing and fishing tourism for rural development' | Sportfiske och fisketurism för landsbygdens utveckling, Report 2017/18, the Swedish Board of Agriculture and the Swedish National Road and Transport Research Institute). The 'Fishing in the Middle of Sweden' project has been a success locally and has already generated sales of approximately SEK 2.6 million and 3,300 guest bednights in the project area.

Taking action to improve the ecological conditions for fish and other aquatic organisms in the Voxnan and its tributaries (Section 11) is very important for ensuring that fishing tourism in the area continues to develop. Ovanåker, Ljusdal and Bollnäs municipalities are currently developing new fishery conservation plans for the Voxnan and its tributaries. A good deal of work has already been done on water conservation (Fig. 3.8).

The Decorated Farmhouses of Hälsingland World Heritage Site, the well-preserved summer farm settings and the open, cultural landscape provide a basis for the continued development of cultural tourism in the area. The tourism offer relating to the World Heritage Site is continually being developed, to include concepts such as the 'Stay at a Hälsingland farmhouse' scheme. During the 2017 summer season, the Site had around 120,000 visitors and held over 200 events. It consists of seven selected Hälsingland farmhouses, three of which are located within the proposed biosphere reserve. Within the proposed reserve, a brown and white-signposted Hälsingland Farm Trail (*Stora Hälsingegårdars väg*) links several Hälsingland farms and other tourist attractions (Fig. 3.9).

The summer farms also bring in visitors to the area, and some of them, including Mittjasvallen and Svedbovallen, run visitor programmes. Volunteers from Sweden, and also from other parts of Europe, come to Svedbovallen (in Ljusdal Municipality) to experience the traditional summer farm way of life, looking after animals, milking cows or goats and making dairy products. The resumption of grazing on the summer farms also brings opportunities for local, small-scale and sustainable food production while conserving unique natural and cultural heritage sites.

Hunting is the oldest use of ecosystem services in human history. Although hunting is no longer essential for our survival, it still has a major impact on local food supply and the economy. Elk hunting in the area produces approximately 80 tonnes of pure elk meat each year. Hunting-based tourism in the area, and especially the hunting of brown bears, has been shown to generate valuable income. The almost sacred elk hunting week at the beginning of September attracts over 1,000 hunters annually. A high proportion of these are people who have moved away from home but come back so that they can keep in touch with the place where they were born.





Figure 3.8: Restoration of Kalvsån river, previously cleared for log driving. To the left, the river straightened for the transportation of timber; to the right, the same river during the restoration process. Photography: Peter Hallgren, Fiskevårdstjänst.

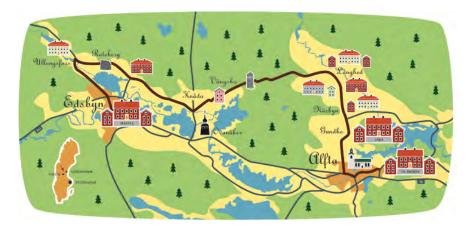


Figure 3.9: Postcard of the brown and white-signposted Hälsingland Farm Trail (*Stora Hälsingegårdars väg*). Illustrator: Åsa Jägergård.

Three focus areas

During the biosphere reserve candidacy process, three focus areas have been developed (Section 13) based on the natural and cultural assets of the area. The three focus areas are 'Forest as a sustainable resource', 'Living water' and 'An open, living landscape' (Section 13). The focus areas will guide the work and indicate the specific areas in which the proposed biosphere reserve can act as a model for sustainable development.

3.3. Logistic support - support for demonstration projects, environmental education and training, research and monitoring related to local, regional, national and global issues of conservation and sustainable development

3.3.1. Research

The intention of the planned biosphere reserve is to actively support research, environmental education and demonstration projects, as well as to attract research projects to Voxnadalen that focus on sustainable development.

No universities are located in the planned biosphere reserve. The nearest universities are The University of Gävle (Gävleborg County), Dalarna University (Dalarna County) and Mid Sweden University (Jämtland and Västernorrland Counties). However, the universities are all within commutable distance from Voxnadalen, either by car or by public transport. Research is conducted at these universities within several fields that are of relevance for the primary objectives of the planned biosphere reserve (Section 13).

The University of Gävle conducts research on built environments, with the goal of improving energy efficiency and increasing material efficiency in view of a transition to more sustainable and climate neutral energy systems. The University of Gävle is taking part in the conservation of the Decorated Farmhouses of Hälsingland World Heritage Site by promoting research on preservation and energy efficiency of the farm buildings. Tourist related matters are also included in the work of the university. Another aim is to increase interest in the Decorated Farmhouses of Hälsingland by encouraging students to study the World Heritage Sites in their independent projects.

The University of Gävle is renowned for its special competence within Geographical Information Systems (GIS) and is the only university in Sweden offering a postgraduate programme in Geospatial Information Science. Ovanåker Municipality has commenced a collaboration project with the University of Gävle (2017) with the purpose of building a digital tool (GIS-application) for the community planning of the municipality (local planning and structure planning), which takes climate changes into account and modern climate neutral use of energy. This work is performed as a degree project. Ljusdal Municipality has pre-



Figure 3.10: The Decorated Hälsingland Farm Löka, situated in the village of Långhed; the three main buildings of the farm are placed to look like a manor house with two detached wings and are surrounded by several outhouses. Photography: Ovanåker Picture Archive.

pared to receive students from educational programmes at the University of Gävle, offering paid internship. The first period of this cooperation between Ljusdal Municipality and the University of Gävle is in the spring of 2018.

In the field of biology, research is conducted on biological diversity, sustainable plant protection, ecology, physiology, plant-associated micro-organisms and insect communication. Subject didactic research is also conducted in this field. Further, research on sustainable fishing is performed in collaboration with the Gävleborg County Administrative Board and people who work professionally with fishing.

Dalarna University runs a knowledge platform, the Centre for Tourism and Leisure Research (*Centrum för besöksnäringsforskning*), based on research motivated by the challenges of the tourism industry. The goal is to strengthen the tourism industry and to accumulate knowledge concerning the needs of the tourism industry. The research mainly deals with the development of tourist destinations, marketing of destinations, the tourist industry as a labour market and questions about sustainable development – primarily in rural areas and in small communities. Current research projects include subjects such as: 'Entrepreneurial Behaviour in Micro-Tourism Firms in Rural Areas', 'Career Paths and Mobility in the Swedish Tourism Industry', 'Forest-based Experiences' and 'Swedish Fishing Tourism – Positive Examples and Success Factors'.

Dalarna University carries out interdisciplinary research on systems for solar heating and solar power and combinations of storage systems at the Solar Energy Research Centre (*Centrum för solenergiforskning*). Research is conducted on Energy Efficiency in Built Environments, focusing on timber construction and renovation with the purpose of energy efficiency. Both these research specialisations collaborate with industry and organisations. These research fields also offer Master's Degree courses within solar energy technology, building technology and energy technology.

Mid-Sweden University conducts specialised research within, among other subjects, tourism (The European Tourism Research Institute ETOUR) and development of new bio-based and sustainable materials of cellulose fibres, i.e. forest-based raw materials (*Fiber Science and Communication Network, FSCN*). One purpose of these research centres is to act as an arena for collaboration with financiers and other interested parties.

Current research within tourism research includes 'Slow adventures in Northern Territories' and 'Gastronomy and Creative Entrepreneurship in Rural Tourism'. The project 'Green Pro - Green Chemicals from Forest and Forest Products' is conducted at FSCN. Mid Sweden University also conducts research on many other fields of science such as biology.

Collaboration with universities

Contacts have been established with the above-mentioned universities during the candidature for the biosphere reserve, with the purpose of identifying and promoting possibilities of collaboration and of attracting interest in research on the area. The following fields of collaboration for education and research have been identified in dialogues between the biosphere reserve organisation and universities:

- Development of tourism based on the forest, rivers and the cultural heritage of the area as recreation for various groups
- Use of the forest as an educational environment for university students and for the integration of people newly arrived in Sweden
- Studies of the quality of water in rivers and streams, investigating possibilities for improvement and assessment during and after restoration work
- Development of GIS applications to create an overview and to map features in biotopes, or as a tool for sustainable community planning
- Continue the current research on the Decorated Farmhouses of the Hälsingland World Heritage Site
- Research associated with the formation and development process of the biosphere reserve; for example, on conflicts of resources in the area (Section 17.2).

The following forms of collaboration have been identified together with the involved universities:

- Inclusion of researchers representing one or several of the universities on the board of the biosphere reserve organisation (Section 13 and 17)
- Student projects carried out on questions concerning the planned biosphere reserve at a Bachelor's, Master's or Doctoral level. The contribution from the biosphere reserve would be local contacts/network of knowledge and possible financial support through project funding
- Locating student courses and excursions, concerning aspects of sustainability, to Voxnadalen
- Universities can contribute knowledge when courses, seminars and workshops etc. are held in Voxnadalen
- Dissemination of informative examples from the planned biosphere reserve through seminars and relevant courses at the universities

Environmental monitoring

In Sweden, environmental monitoring of forests, water, air and other natural resources is coordinated at a national (Swedish Environmental Protection Agency), regional (The County Administrative Boards) and local (associations, municipalities) level. The National Inventory of Landscapes in Sweden, NILS, is part of the national environmental monitoring in Sweden. NILS is funded by The Swedish Environmental Protection Agency and it is carried out by The Swedish University of Agricultural Sciences (SLU). The purpose of NILS is to monitor the biological diversity in all Swedish land-based environments and to provide follow-up information for the Swedish national environmental objectives. Information is gathered for NILS

through a combination of field surveys and interpretation of aerial photographs. Sampling for NILS is carried out in 631 quadrats (5×5 km) in a grid covering the entire country.

The regional environmental monitoring is organised by the County Administrative Boards. For the period 2015–2020, the environmental monitoring of Gävleborg County Administrative Board (the county where the major part of the planned biosphere reserve is located) is specifically engaged in the key topics of freshwater, health, environmental contaminants and farmland. The work concerning the key topic 'farmland' is focused on surveying the distribution and biological values of grasslands. The work of the County Administrative Board involves assessment of protected areas and the Conservation Programmes for Threatened Species and Habitats.

The Swedish National Forest Inventory is carried out by the Swedish University of Agricultural Sciences and is based on surveys of temporary and permanent sample plots in the forest. Within the planned biosphere reserve, there are around twenty areas containing 4–12 sample plots; an inventory of these is conducted every fifth year. Forest inventories are carried out by the Swedish Forest Agency of e.g. key biotopes, biological diversity and grazing damage of trees.

The quality of the air in the areas is monitored by Östra Sveriges Luftvårdsförbund (East Sweden's Air Conservation Association), which is a voluntary organisation including members from governmental authorities, municipalities and companies.

Control of receiving bodies of water is conducted by *Ljusnan-Voxnans Vattenvårdsförbund*, *LVVF* (Ljusnan-Voxnan Water Conservation Association) and concerns, for example, measurements of the content of nitrogen and phosphorus in lakes, rivers and streams in the area. Within the catchment area of the River Voxnan, there are 5 LVVF-sampling spots for control of receiving bodies of water. Water regulation companies, The Swedish Meteorological and Hydrological Institute (SMHI) and LVVF, measure the water level in around ten of the lakes in the area. SMHI are in charge of meteorological measurements (Section 11.2).

The Swedish Association for Hunting and Wildlife Management (*Svenska Jägareförbundet*) carry out systematic observations of elk and predatory animals, spending 70,000 work hours within the area every year. Information on shot animals of all species is collected annually, in order to keep a check on hunted species and to obtain a rough estimate of the development of populations of game. Surveys of droppings of roe deer and elk are organised every other year and of large predators when needed (latest during 2017/2018). The Association is a highly engaged voluntary workforce in the surveying of Sweden's large predators.

The municipalities are responsible for assessing the quality of water at bathing places in lakes and rivers of the area. Local surveys of natural environment and cultural heritage values are arranged by the municipality, often in the form of projects. For example, Ovanåker, Bollnäs and Ljusdal municipalities have conducted a survey of the River Voxnan and its tributaries (2016–2017). The results from the survey are used to produce new municipal fish conservation plans. Ovanåker have also carried out a number of inventories of occurring species of birds, plants and cultural heritage remains in the Sässman Natura 2000 site. The results of the inventory are presented in the form of a detailed landscape analysis (J. Hansen, 2014), which describes how values at Sässman should be preserved and developed.

Forestry companies carry out inventories in their own grounds. Valuable information about the environment and the state of species at a local level also comes from private persons, who are often engaged in voluntary associations.

Educational work

In order to promote sustainable development, eduction is carried out in the area through teaching in schools, focused authority work and through the commitment of companies and associations.

The educational work that is conducted in schools is an important tool for engaging the interest of children and young people. Many children and youngsters at school agree that



Figure 3.11: A bird watching walk in the Natura 2000 Sässman area for those who are interested. Photography: Jens Hansen.

questions of sustainability are essential. Some of the schools in the area are connected to the national communication platform *Skogen i skolan* ('The forest at school'). The pedagogical idea of 'The Forest at School' project is to link theory with practice in order to enhance the interest of teachers and children to know more about forests. Outdoor pedagogics and use of 'School Forests' near the school are important tools in this work. In the planned biosphere reserve, there are School Forests in the communities of Los, Viksjöfors and Edsbyn.

During the biosphere reserve candidature, outings have been arranged to the Eco Park at Grytaberg, for both school children and the public, by Ovanåker Municipality in collaboration with the forestry company, Sveaskog, the Swedish Society for Nature Conservation and the Predator Centre the Big Five. The purpose is to educate children and adults about questions concerning the forest and to inspire people to spend time outdoors in the local area.

Every year, Region Gävleborg and Region Dalarna arrange a three-day long conference for young people, *Miljötinget*, The Environmental Convention. *Miljötinget* is oriented towards young people at school (aged 13–18), giving 300 school pupils the chance to take part each year. The aim is to enhance their knowledge of the environment and the climate, as well as to provide them with tools to increase their influence in society. Ljusdal Municipality hosted *Miljötinget* in 2017.

Rovdjurscentret De 5 Stora (The Predator Centre The Big 5) is an independent knowledge and information centre focusing on the large predatory animals. The Predator Centre arranges a free Predator School for school children. In the Predator School, the children learn about Sweden's large predatory animals and the relationship between humans and these animals. The Predator Centre also runs a web-based Predator School. Apart from working with exhibitions, lectures, seminars and dialogue meetings, the centre collaborates with researchers and universities, for instance, regarding studies on people's feelings of fear of predators.

Guidance for farmers of the area is provided by the County Administrative Boards, among others. The County Administrative Boards run the projects *Greppa näringen* (Focus on Nutrients), *Ekologisk produktion* (Organic Production) and *Ett rikt odlingslandskap* (A varied



Figure 3.12: As part of the biosphere reserve candidature, a theme day on the use of outlying land in the Våsbo Fäbodar Summer Farm cultural heritage reserve was arranged in the autumn of 2017. Eighty people, interested in summer farming, local food production and the conservation of the open and biodiverse cultural landscape, assembled for the day. The day facilitated open discussions and was an occasion to gather ideas and views from interested persons. Photography: Fia Johannessen.

Agricultural Landscape). The aim of the Focus on Nutrients project is to reduce leaching of nutrients and impact on the environment.

The regionally based (Gävleborg County) business network *Företagare för Miljön* (Businesses for the Environment) is a collaborative organisation for sustainable, climate friendly and energy efficient business development, looking to the needs of small and medium-sized businesses. The network is intended to stimulate, support and rouse environmental awareness and attention to energy matters through inspiration meetings and education. During 2016, the network also trained local ambassadors.

Every year, the Swedish Association for Hunting and Wildlife Management (*Svenska Jägareförbundet*) carries out its Hunting and Wildlife Conservation Commission (governmental decision) through communication work concerning hunting and wildlife management. There is always a readiness to provide public support; for instance, by gathering data for research.

Voluntary organisations in the planned biosphere reserve are engaged in preserving and promoting natural values and the cultural heritage of the area. Local and regional sections of the Swedish Society for Nature Conservation arrange forest outings and lectures, as well as educating private persons in surveying forests with high natural values. Each occasion attracts 10–30 people of all ages.

Biosphere ambassadors and workshops

The planned biosphere reserve intends to support current and new educational operations promoting sustainable development in Voxnadalen, for example by:

 Training Biosphere Ambassadors. The five existing Swedish biosphere reserves have successfully educated Biosphere Ambassadors. The planned Voxnadalen Biosphere Reserve intends to follow their example and be inspired by the positive results of the other biosphere reserves. Material for a training programme for Biosphere Ambassadors, which is adapted to local conditions but still follows national guidelines, are to be produced during 2018–2019. The planned training of Biosphere Ambassadors is oriented towards the inhabitants and local companies

• Arranging lectures, workshops and theme days. The planned biosphere reserve intends to be a neutral and inclusive arena for the collaboration of interested parties in the area (Section 13). For example, this function can be fulfilled by arranging theme days and workshops that bring different interested parties together over current sustainability challenges (Fig. 3.12)

4. CRITERIA FOR DESIGNATION AS A BIOSPHERE RESERVE

4.1. Encompass a mosaic of ecological systems representative of major biogeographic region(s), including a gradation of human interventions

The planned biosphere reserve is situated in the region of the northern boreal needleleaf forests, in the border zone between the southern boreal zone, an area with low hills and river valleys, and the mid-boreal zone. The latter zone is typical of northern Sweden with high hills and undulating mountainous terrain with outcrops of primary rock. Due to the size (342,000 ha), topography (51–686 metres above sea level) and location of the area, it extends over four Swedish plant hardiness zones (zone IV-VII), which is a reason for the rich variation in the vegetation of the landscape.

The ecosystems and types of nature that are present in the area and are characteristic for the bio-geographical region are described below. The mentioned nature types are defined according to the standards of Natura 2000.

Forests

Woodland covers 80–90% of the planned biosphere reserve (Fig. 11.1), most of this is production forest. Coniferous trees such as pine (*Pinus sylvestris*) and spruce (*Picea abies*), and deciduous trees such as birch (*Betula pendula*, *B. pubescens*) aspen (*Populus tremula*), willow (*Salix caprea*), rowan (*Sorbus aucuparia*) and alder (*Alnus incana*) are the predominant tree species. Among the types of nature listed in the EU Habitats Directive, the following are found in the planned biosphere reserve: poor coniferous forest (acidic bedrock), rich coniferous forests (alkaline bedrock), western taiga, dry heaths with pine forest, swamp woods, bog woodland, alluvial forests and wooded pasture.

Lakes, rivers and streams

There are many lakes, rivers and streams in the area. The source of River Voxnan is located in the province of Härjedalen; the river extends throughout the entire biosphere reserve to its outflow into the River Ljusnan, just to the south of Bollnäs (corresponding to a total length of 190 km). The planned biosphere reserve is largely encompassed within the outer limits of the catchment area of the River Voxnan. The following habitat types occur in Voxnadalen and are listed in the EU Habitats Directive: nutrient poor forest lakes, nutrient rich lakes and oligotrophic to mesotrophic standing waters (*ävjestrandsjöar*), along with peatland lakes, brooks and streams.

Wetlands

Wetlands are characteristic of mid Sweden and northern Sweden. Many of the wetlands of the area are important localities for nesting and visiting birds, or valuable localities for plants and rare flora. Types of nature in the planned biosphere reserve that are specified in the EU Habitats Directive are transitional (open) mires and fens, springs and spring fens, rich fens and aapa mires.

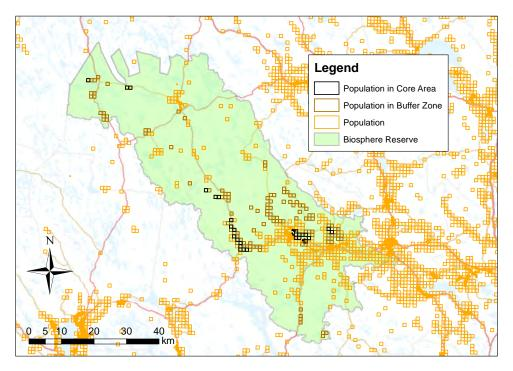


Figure 4.1: Distribution of the population in the planned biosphere reserve. Marked surfaces show where inhabitants live. Data from 2014.

Grassland

Grasslands belong to a large and varied group of environments with an exceedingly rich biological diversity of species. This rich biodiversity, which is often favoured when grassland is maintained, has evolved from the grazed lands of megafauna long before humans started to maintain and use the land. The many thousands of years that grasslands have been used by humans, for animal husbandry and grazing or mowing (Fig. 4.2), has kept up the favourable conditions for biodiversity and species that thrive on maintained land. Nature types that are included in the EU Habitats Directive, which occur in the planned biosphere reserve are siliceous grasslands, molinia (fen) meadows, tall herb fringe communities and lowland hay meadows. Semi-natural pastureland and hay meadows may be exposed to flooding at times, in many parts of the area.

Farmland

The farmland of the area is mainly located in the south-eastern parts adjacent to River Voxnan (Fig. 11.1). The most common form of crop rotation for cultivation is oats and cereals with seeded forage plants, followed by three or four years of forage plants. Crops for animal fodder are predominant, but bread cereals and oilseeds are also grown. Solitary trees, outcrops of non-arable land and clearance cairns, along with small bodies of water and wetlands are important small biotopes that benefit biodiversity in the farmland.

Communities

The south-eastern parts of the area are relatively built-up areas with a larger population compared with the sparsely populated north-easterly parts (Fig. 4.1). There is therefore a natural gradient in the human impact on the area. The two largest communities of the area, Edsbyn and Alfta, are situated near River Voxnan in the south-eastern parts of the area. Even here, in these two communities, the tranquillity offered by nature and the forest is always close at hand.



Figure 4.2: Cattle grazing in the Sässman Natura 2000 site, keeping the landscape open. Parts of the community of Edsbyn can be seen in the background. Photography: Stefan Persson.

4.2. Be of significance for biological diversity conservation

Within the planned biosphere reserve, 274 species have been observed, which are nationally red-listed in *ArtDatabanken* (The Swedish Species Information Centre), and 16 species that are internationally red-listed in IUNC. These belong to critically endangered (CR), endangered (EN), vulnerable (VU) and near threatened (NT) categories. Further red-listed species most likely occur in the area, particularly small invertebrates such as insects.

Among the species listed in the EU Habitats Directive, 38 species have been observed in the area; types of nature amount to 20. Several species and habitats are prioritised (p); these include wolf (*Canis lupus*) and wolverine (*Gulo gulo*), as well as the nature types aapa mires, bog woodland and siliceous grassland. At least 97 species listed in the EU Birds Directive have been seen to be nesting or visiting in the area.

Some of the species that occur in the area are described below, together with the national and international red-listing. Nature types that are significant for preserving the biological diversity at a local, regional or global level are also mentioned. For a more detailed description of species or groups of species of particular interest for environmental objectives, see Section 11 and 14.

Forests

All five of the large predators in Sweden are present in the planned biosphere reserve, these are wolf, *Canis lupus* VU/LC; bear, *Ursus arctos* NT/LC; lynx, *Lynx lynx* VU/LC; wolverine, *Gulo gulo* VU/LC; and golden eagle, *Aquila chrysaetos* NT/LC). In this respect, the area is unique among the existing biosphere reserves of Sweden; but at the same time, this offers a challenge for sustainable wildlife management.

In woodland with characteristics of natural forest, several rare and nationally red-listed species of moss, lichen, fungi, insects and vascular plants have been observed. A total of 37 red-listed insects have been noted only in the Eco Park at Grytaberg (Section 7.4); several of these have only rarely been registered in other parts of Sweden. The rare fairy slipper orchid (*Calypso bulbosa* NT), which is associated with woodland, also occurs in the planned biosphere reserve.

All species of woodpecker that currently occur in Sweden have been found in the planned

biosphere reserve, including the critically endangered white-backed woodpecker (*Dendroco-pos leucotos* CR/LC), which has been observed while foraging in the area on several occasions (latest 2016).

Lakes, rivers and streams

Robust populations of otter (*Lutra lutra* NT/NT) occur in the area, for instance, around the Hylströmmen waterfall (Section 7.4), in the parts of the River Voxnan that are not regulated for hydroelectric power. There are also strong populations of noble crayfish (*Astacus astacus* CR/VU) and regenerating populations of freshwater pearl mussel (*Margaritifera margaritifera* EN/EN). Since 1900, the populations of noble crayfish have been reduced by 97%, while regeneration of freshwater pearl mussel only occurs in 1/3 of the current Swedish populations.

Wetlands

The wetlands of the area are important localities for nesting and visiting birds. One of the most prominent localities for birds is the Sässman area (Section 7.4), which is located within easy access of the community. Here, 200 kinds of birds have been sighted (nesting, visiting or staying for a temporary rest), 97 of these have been observed to be nesting at the site (2013). Red-listed birds that have been seen in the area include the curlew (*Numenius arquata*, NT/NT), ruff (*Calidris pugnax* VU/LC) and meadow pipit (*Anthus pratensis*, NT/NT). There are several rich fens in Voxnadalen; these are environments with an unusually rich flora of, for example, orchids.

Grasslands

The abundantly varied and well-kept grasslands are characterised by an extremely rich biodiversity, particularly in the case of plants, insects (including pollinating insects) and birds. Species associated with continuous management that have been observed in the area include the vascular plants greater bur-marigold (*Bidens radiata*, VU/) and field gentian (*Gentianella campestris*, EN/), as well as the birds corn crake (*Crex crex*, NT/LC) and curlew (*Numenius arquata*, NT/NT).

Farmland

Some birds are highly associated with farmland; for example, the red-listed skylark *Alauda arvensis*, NT/LC). The skylark prefers an open landscape with a large proportion of fields where crops grow; it nests primarily in farmland. Today, the skylark is threatened by the discontinuation of farms, but also by certain agricultural activities (e.g. the mowing of fields during the nesting season).

Communities

Apart from their association with farm buildings, several species are drawn to built-up areas such as towns and communities. These include common swift (*Apus apus*, VU/LC), barn swallow (*Hirundo rustica*, LC/LC) and house sparrow (*Passer domesticus*, LC/LC, although falling population trend). Mammals that live in gardens, parks and green areas of communities include the common hedgehog (*Erinaceus europaeus*, LC/LC, although falling population trend) and squirrel (*Sciurus vulgaris*, LC/LC).



Figure 4.3: A female bear with two cubs. Photography: Håkan Vargas

4.3. Provide an opportunity to explore and demonstrate approaches to sustainable development on a regional scale

Local activity and partnerships

The four municipalities involved – Ovanåker, Ljusdal, Bollnäs and Rättvik – have primary responsibility for management of the area. The municipalities are actively engaged in long-term work on sustainability based on Sweden's national environmental objectives. The environmental objectives consist of an overall generational goal, 16 environmental quality objectives including clarifications and 28 milestone targets (page 128). In adopting their own local environmental objectives (Appendix IV – VI), Ovanåker, Ljusdas and Bollnäs municipalities are adapting Sweden's national environmental objectives to local circumstances and challenges. Rättvik Municipality was quick to embark upon a political process to instead integrate the 2030 Agenda and the Sustainable Development Goals (SDGs) into local environmental objectives. Ovanåker, Bollnäs and Ljusdal municipalities are also members of the non-profit National Association of Swedish Eco-municipalities (*Sveriges Ekokommuner, SEKOM*). SEKOM is a national collaborative organisation for municipalities, county councils and regions whose aim is to foster community development that is ecologically, socially and financially sustainable. Please see Section 15.1 for a more detailed description of the municipalities' work on sustainability.

Some joint work is already being done by a number of the municipalities on various sustainability issues. Ovanåker, Ljusdal and Bollnäs municipalities are working together on a new water and fisheries conservation plan for the River Voxnan and its tributaries ('Development plan for fishery resources and water conservation in the Ljusnan-Voxnan catchment area' | Utvecklingsplan för fiskeresursen och vattenvård i Ljusnan-Voxnans avrinningsområde). The Energy and Climate Advisers of the three municipalities work jointly on various campaigns to raise awareness and educate residents on issues around energy use and climate change. A new regional collaboration platform was recently introduced to assist the municipalities' work on environmental strategy.

The proposed biosphere reserve body (Section 17.1.8) that has been developed and launched during the candidacy period will provide an additional boost to the collaboration between municipalities, authorities, companies, special-interest organisations and voluntary sector bodies. Broader collaboration between the various players in the area creates the conditions for a range of positive synergies in local and regional work on sustainability.

Entrepreneurial spirit and an active community life

There is a strong entrepreneurial spirit in the area and a positive climate for businesses. The larger companies and the many small-scale businesses operate mainly in the forestry and timber processing sectors, but some are also involved in engineering and the development of modern technology. Several of the area's biggest companies are at the forefront nationally in terms of their attention to environmental and social issues.

A substantial portion of the economy in the region is directly related to the bioeconomy, and it is felt that there is great potential in the region for continued development in this field. The continued development of a biobased economy is an important factor in our development of a society independent of fossil fuels.

Volunteer-run community activity is a major force for stimulating involvement in Voxnadalen, as the area in which the biosphere reserve is situated has one of the highest numbers of clubs and societies in Sweden. Virtually every type of interest is catered for. Clubs, societies and businesses often come together on joint tourism projects, where they work with each other to help more people discover the potential of Voxnadalen's natural environment.

Three focus areas

The proposed biosphere reserve is largely based on the catchment area of the River Voxnan. The north-western, sparsely-populated parts are dominated by large areas of boreal forest, while the south-eastern, more densely-populated sections are mainly open, agricultural landscapes. The Voxnan flows through the entire area. During the candidacy process for biosphere reserve status, we have developed three focus areas based on these natural assets and the cultural values of the area.

The three focus areas are 'Forest as a sustainable resource', 'Living water' and 'An open, living landscape' (Section 13). The focus areas will guide the work and also indicate the specific areas in which Voxnadalen can act as a model reserve for sustainable development.

4.4. Have an appropriate size to serve the three functions of biosphere reserves

The proposed biosphere reserve extends over 342 000 ha, of which 22 000 ha are lakes and watercourses. Of the total area, approximately 2 % is core area and 32% buffer zone (Fig. 4.5). The remaining land and water are in the transition area. All three zones contain diverse ecosystems and habitats but also historic buildings such as the Decorated Farmhouses of Hälsingland World Heritage Site and the Våsbo Fäbodar Summer Farm cultural heritage reserve. Together, these will ensure that the biosphere reserve fulfills the three functions (see Section 4.5 for a more detailed description).

4.5. Through appropriate zonation

"(a) a legally constituted core area or areas devoted to long term protection, according to the conservation objectives of the biosphere reserve, and of sufficient size to meet these objectives"

There are 27 core areas in the proposed biosphere reserve (Section 7.4). The core areas coincide with existing protective structures that have been established under Swedish environmental legislation. In total, the core areas include a National Park, 10 nature reserves, 18 Natura 2000 sites, one cultural heritage reserve and three World Heritage Sites. Several (five) of the nature reserves are also Natura 2000 sites. Of the total area of the proposed biosphere reserve, approximately 2% is core area. As the zonation is based on existing regulations and protective structures, the proposed biosphere reserve will not entail any new

restrictions on rights of ownership, use and land use and outdoor access rights. Please see Section 9.3 for a more detailed description of the rules on land use in the core areas.

Several of the core areas are protected on account of their significant woodland assets. The oldest part of Hamra National Park, established as early as 1909, is one of the few untouched areas of coniferous forest in mid Sweden. In 2011, the Park was substantially extended to include a contiguous mire complex consisting of fen, streams, small tarns, quagmire and islets with pine trees (Fig. 4.4). Other areas of forest, under protection as nature reserves, feature natural woodland including mixed conifers, fireaffected pine trees that are several hundred years old, large amounts of deadwood and rare species



Figure 4.4: Peatlands, Hamra nationalpark. Photography: Johnny Eng.

The Natura 2000 sites include several different types of peatland, which are often of great interest in terms of birdlife and/or flora. One of the Natura 2000 sites is covered by the EUs Birds Directive (an SPA), 11 by the EU Habitats Directive and five by both directives. The northern and middle sections of the River Voxnan are nature reserves and/or Natura 2000 sites.

The Decorated Farmhouses of Hälsingland World Heritage Site and the Våsbo Fäbodar Summer Farm cultural heritage reserve are protected to ensure the preservation of these historical heritage environments. A detailed description of all core areas is given in Section 19.1.1.

"(b) a buffer zone or zones clearly identified and surrounding or contiguous to the core area or areas, where only activities compatible with the conservation objectives can take place"

The proposed biosphere reserve has 10 buffer zones, which surround and in some cases link together several of the core areas (Section 7.4). The buffer zones coincide with existing areas of national interest for nature conservation, outdoor recreation and/or conservation of the heritage environment and SOOs (large unexploited areas). Both the areas of national interest and the SOOs have been established under Swedish environmental legislation. 'National interest' means that any change of use of land or water must not damage the natural or cultural environment but ongoing use of the land (e.g. for forestry and hunting) is still permitted. A SOO environment must be protected as far as possible against actions or activity that could have a significant impact on its character.

One buffer zone coincides with the Eco Park at Grytaberg, which has been established on the basis of a woodland nature conservation agreement. Nature conservation agreements are voluntary, time-limited agreements made between a landowner (in this case Sveaskog) and an authority (the Swedish Forest Agency, County Administrative Board or a municipality), and are intended to conserve or develop the natural values of woodland areas. The buffer zones together comprise approximately 33% of the total area of the proposed biosphere reserve. Please see Section 9.3 for a more detailed description of the rules on land use in each of the buffer zones.

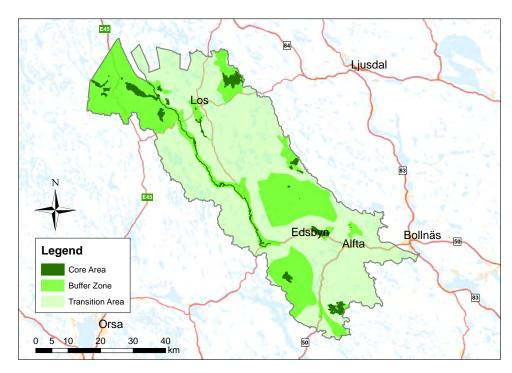


Figure 4.5: The zonation of the proposed biosphere reserve, showing the extent of the core areas, buffer zones and transition area.

"(c) an outer transition area where sustainable resource management practices are promoted and developed"

The outer transition area comprises approximately 66% of the total area of the proposed biosphere reserve. The population of the transition area is about 13,300. Most of the urban areas, with associated industry, are concentrated in the south-eastern part of the transition area. This includes the principal urban centres, Edsbyn and Alfta, which are the most heavily populated. The transition area also includes diverse ecosystems ranging from forest, grazing land and farmland to wetlands, lakes and watercourses, but also many historical buildings such as the Hälsingland farmhouses and summer farms. There are therefore several opportunities for demonstration projects that test and demonstrate models for sustainable resource use in a range of contexts – for example:

- The innovation of new products from local forest products, and continued development of a biobased economy
- The reinstatement of ecological values in watercourses that have been impacted by human activity, e.g. log driving, carrying out this work with due regard to cultural heritage and the development of the tourism offer
- New types of summer farming activity and local, small-scale, sustainable food production
- Safeguarding, learning about and communicating the legacy of traditional expertise in the area, e.g. regarding the cultivation of outfields
- The development of opportunities that connect the area's natural assets and cultural values with ecotourism and growth, outdoor recreation, health and integration
- The development of working models that foster local and regional collaboration between municipalities, authorities, businesses and voluntary sector bodies

(d) Please provide some additional information about the interaction between the three areas.

The core areas, buffer zones and transition area of the proposed biosphere reserve will interact in several respects. The overall biodiversity of the different zones will be linked through diverse ecological processes, both on land and in the limnic environment.

The residents of the transition area are dependent on the ecosystem services generated in the various zones. Many of the core areas are popular recreation areas that generate cultural ecosystem services in the form of experiences of the natural environment, cultural heritage experiences, outdoor recreation and berry and mushroom-picking opportunities. Many tourism businesses use one or all three zones for various nature-based experiences, including recreational fishing, dog sledding, horse-riding, canoeing and wild game watching.

Forest products from the buffer zones and the transition area are processed by many of the sawmills, businesses and woodworking companies in the transition area, creating employment for local people.

Thriving farming businesses in the buffer zones and transition area mean local people can be supplied with locally-produced food. This in turn makes it possible to continue grazing cattle at summer farms and other heritage sites, helping to preserve the area's unique natural values and cultural heritage.

4.6. Organizational arrangements should be provided for the involvement and participation of a suitable range of inter alia public authorities, local communities and private interests in the design and the carrying out of the functions of a biosphere reserve

4.6.1. Describe arrangements in place or foreseen

Ovanåker Municipality is the entity with legal responsibility for *Biosfärkandidat Voxnadalen* ('Biosphere Candidate Voxnadalen'), the project responsible for biosphere reserve candidacy. At the start of the official candidacy process in 2014, a special Steering Group was set up consisting of representatives of the offical management bodies for the area, special-interest organisations and voluntary sector groups (Section 13.4). The Group's task has been to lead the work on the application for biosphere reserve status. The following have been members of the Steering Group from 2014 to 2017:

- Ovanåker Municipality, 7 seats (4 elected politicians, 3 officers)
- Ljusdal Municipality, 2 seats (1 elected politician, 1 officer)
- Bollnäs Municipality, 2 seats (1 elected politician, 1 officer)
- Gävleborg County Administrative Board, 2 seats (1 officer each from nature conservation and cultural heritage sections). Sweden's County Administrative Boards represent the state at county level. Manages all the core areas in the proposed biosphere reserve
- **Region Gävleborg**, 1 seat (officer). Regional, politically-controlled organisation with responsibility for regional development
- Swedish Forest Agency, 1 seat (officer). National agency responsible for forest and forestry issues
- Federation of Swedish Farmers, 1 seat. Politically independent, special-interest organisation and trade association for agricultural, forestry and rural development issues
- **Mellanskog**, 1 seat. Association of forest owners, owned by its members, i.e, private forest owners

• Swedish Society for Nature Conservation, 1 seat. Voluntary sector organisation and the biggest environmental group in Sweden

In addition to the Steering Group, a Working Group has been established comprising a Coordinator, a Project Manager and other officers from Ovanåker, Ljusdal and Bollnäs municipalities. The Working Group is responsible for the practical work of writing the application, keeping people informed about the candidacy and undertaking extensive work to build support for the venture.

Rättvik Municipality supports the proposed biosphere reserve but has not been a part of the Steering Group or the Working Group. It has instead been involved in the process by means of presentations to the Rättvik Municipal Council and two separate opportunities to comment on the application (Section 13.4).

During the candidacy period, the Steering Group has produced a proposed organisational structure (Section 17.1.8). The organisation was launched in spring 2018, with the Steering Group handing over to the initial Management Board of the proposed biosphere reserve. The Board's task is to agree the biosphere reserve's development and operational plans, activities and allocated funds. The following organisations are members of the Board for 2018–2019, and are elected for a two-year period:

- Ovanåker Municipality, 1 seat, elected politician
- Ljusdal Municipality, 1 seat, elected politician
- Bollnäs Municipality, 1 seat, elected politician
- **Region Gävleborg**, 1 seat, officer. Regional, politically-controlled organisation whose responsibilities include regional development
- University of Gävle, 1 seat, Department of Biology
- Dalarna University, 1 seat, Centre for Tourism and Leisure Research
- Mellanskog, 1 seat. Association of forest owners, owned by its members, i.e, private forest owners
- Swedish Association for Hunting and Wildlife Management, Gävleborg, 1 seat. Member organisation focussing on hunting and wildlife issues. Manages aspects of wildlife conservation on behalf of the Swedish government
- Swedish Society for Nature Conservation, Gävleborg, 1 seat. Voluntary sector organisation and the biggest environmental group in Sweden
- Federation of Swedish Farmers, Gävleborg, 1 seat. Special-interest organisation and trade association for agricultural, forestry and rural development issues
- Swedish Association of Summer Farmers, 1 seat. Voluntary sector body that aims to support summer farming as a business activity

4.6.2. Have any cultural and social impact assessments been conducted, or similar tools and guidelines been used?

No, no specific cultural or social impact assessments have been undertaken as part of our candidacy for biosphere reserve status. The Swedish Discrimination Act (2008:567) aims to combat discrimination and promote equal rights and opportunities irrespective of sex, transgender identity or expression, ethnicity, religion or other belief, disability, sexual orientation or age. An important and self-evident objective for Voxnadalen is that all activity carried out within the proposed biosphere reserve must be fully inclusive and combat discrimination.

4.7. Mechanisms for implementation

Does the proposed biosphere reserve have:

(a) mechanisms to manage human use and activities in the buffer zone or zones?

Yes, there is Swedish legislation regulating human activity and the use of resources in all the buffer zones of the proposed reserve. Land use in the buffer zones is primarily regulated by the Swedish Environmental Code (*Miljöbalken*, *MB*), the Planning and Building Act (*Plan- och bygglagen*, *PBL*), the Swedish Forestry Act (*Skogsvårdslagen*) and the Heritage Conservation Act (*Kulturmiljölagen*). Please see Section 9.3 for more details.

(b) a management policy or plan for the area as a biosphere reserve?

It is primarily the four municipalities involved (Fig. 6.1), alongside a large number of national and regional authorities, that shoulder the main management responsibility in the area, for example in respect of land and water use (Section 9.3). The politically-controlled regional councils Region Gävleborg and Region Dalarna are responsible for coordinating and streamlining work on regional development, in accordance with regional development strategies (RUS's). Region Gävleborg's development strategy ('New Opportunities 2013–2020' / RUS – Nya Möjligheter 2013–2020) integrates all three aspects of sustainable development – the environmental, the social and the economic.

The body that will be responsible for the UNESCO remit that accompanies designation as a biosphere reserve is in the process of producing a five-year development plan. A draft of the Development Plan for Voxnadalen Biosphere Reserve 2020-2025 is appended to this application (Annex III). The completed development plan will include measurable, time-bound impact objectives for the biosphere reserve as a whole and for each of the three focus areas. The process and timetable for the completion of the plan is set out in Section 17.4.

(c) a designated authority or mechanism to implement this policy or plan?

The biosphere reserve's Management Board has ultimate responsibility for the implementation of the development plan (Section 17.4). The practical work will be coordinated from a Biosphere Coordination Office, which is currently staffed by a Coordinator and a Project Manager employed by Ovanåker Municipality. Ovanåker, Ljusdal and Bollnäs municipalities will also provide staff for the Working Group. Please see Section 17.1.8 for a more detailed description of the body that will be responsible for implementing the biosphere reserve development plan.

(d) programmes for research, monitoring, education and training?

Research

There are no higher education institutions within the proposed biosphere reserve. However, the University of Gävle (Högskolan i Gävle, HiG), Dalarna University (Högskolan Dalarna, HD) and Mid Sweden University (Mittuniversitetet, MiUn) are within commuting distance of Voxnadalen, either by car or by public transport. The universities also offer several distance-learning programmes. The three universities conduct research in several areas (Section 16) that ties in with the overall objectives and three focus areas of the proposed biosphere reserve (Section 13). During the biosphere reserve candidacy process, contact has been established with the three universities with the aim of identifying areas for collaboration so as to link additional research to Voxnadalen (Section 16).

Environmental monitoring

Environmental monitoring of Sweden's forests, water, air, wildlife and other natural resources is coordinated at the national level by the Swedish Environmental Protection Agency, at the regional level by the County Administrative Boards and at the local level by the municipalities. The monitoring is undertaken in order to check progress being made towards Sweden's 16 national environmental quality objectives. Please see Section 16 for more details.

Education

There are various educational initiatives focussing on sustainability in the area, including teaching in schools, targeted agency initiatives and input from local businesspeople and special-interest organisations. Sweden's five existing biosphere reserves have successfully trained a number of Biosphere Ambassadors. The proposed Voxnadalen Biosphere Reserve has been inspired by this example and plans to replicate the concept. Please see Section 16 for more details.

5. ENDORSEMENTS

5.1. Signed by the authority/authorities in charge of the management of the core area(s):

Gävleborg County Administrative Board (Länsstyrelsen Gävleborg)

Government/regional authority responsible for the management of Hamra National Park and the nature reserves and Natura 2000 sites that constitute the Core Areas of the biosphere reserve, and the decorated farmhouses of Hälsingland UNESCO World Heritage Site and the Våsbo summer farm cultural heritage reserve.

Address: Gävleborg County Administrative Board, 801 70 Gävle, Sweden

Email: gavleborg@lansstyrelsen.se

Tel: +46-10 225 10 00

Full name: Per Bill

Title: County Governor

Date: 2018-05-09

5.2. Signed by the authority/authorities in charge of the management of the buffer zone(s):

Ovanåker Municipality (Ovanåkers Kommun)

Responsible for an area of national interest for outdoor recreation, nature conservation and conservation of the heritage environment, and a Large Unexploited Area.

Address: Ovanåkers Municipality, 828 80 Edsbyn, Sweden

Email: kommun@ovanaker.se

Tel: +46-271 570 00

Full name: Your Reushour

Title: Kommunstyrelsens and.

Date: 17.04.2018

Ljusdal Municipality (Ljusdals Kommun)

Responsible for an area of national interest for outdoor recreation and nature conservation Address: Ljusdals kommun, 827 80 Ljusdal, Sweden

Email: kommun@ljusdal.se Tel: +46-651 180 00

Full name: Lavs Molin

Title: 16m munst velsens out forou Sl

Date: 08.05. 2018 Kan Molin

Bollnäs Municipality (Bollnäs Kommun)

Responsible for an area of national interest for nature conservation

Address: Bollnäs Municipality, 821 80 Bollnäs, Sweden

Email: bollnas@bollnas.se Tel: +46-278 250 00

Full name: Marie Centerwall

Ordf. kommunstyrelsen

Date:

24.04.2018 Klann Centenaun



Continuing Section 5.2: Signed by the authority/authorities in charge of the management of the buffer zone(s).

Rättvik Municipality (Rättviks Kommun)

Responsible for an area of national interest for outdoor recreation and nature conservation

Address: Rättviks Municipality, 795 80 Rättvik, Sweden

Email: rattvik@rattvik.se Tel: +46-248 700/00

Full name: Muster Scissfell

Title: Kommunicalist

Date: 2018-05-28



Continuing Section 5.2: Signed by the authority/authorities in charge of the management of the buffer zone(s).

Swedish Forest Agency - Gävleborg district (Skogsstyrelsen - Gävleborgs distrikt)

Responsible for forest and forestry issues, including the nature conservation agreement between Sveaskog and the Swedish Forest Agency in respect of Ekopark Grytaberg.

Address: Västra vägen 52, 803 24 Gävle, Sweden

Email: skogsstyrelsen@skogsstyrelsen.se

Tel: +46-26 23 51 00

Full name: PATRIK KARLISON

Title: Probable of Arees

Date: 20180522

Pakh Kaulsson



5.3. Signed as appropriate by the National (or State or Provincial) administration responsible for the management of the core area(s) and the buffer zone(s):

In Sweden, management of the forms of protection that constitute the Core Areas is the responsibility of government or municipal institutions.

There is no institutional management responsibility in Sweden for the forms of protection that constitute the Buffer Zones. However, there is a general responsibility, and in certain cases an express responsibility, for regulatory oversight in line with the relevant legislation.

See chapters 5.1 and 5.2 above.

5.4. Signed by the authority/authorities, elected local government recognized authority or spokesperson representative of the communities located in the transition area(s).

Ovanåker Municipality (Ovanåkers Kommun)

Address: Ovanåkers Municipality, 828 80 Edsbyn, Sweden

Email: kommun@ovanaker.se

Tel: +46-271 570 00

Full name: Youri Reus hom

Title: Kommunistyrelsens ordf.

Date: 17.04.2018

Ljusdal Municipality (Ljusdals Kommun)

Address: Ljusdals Municipality, 827 80 Ljusdal, Sweden

Email: kommun@ljusdal.se Tel: +46-651 180 00

Full name: Lars Cholin

Title: //cmmonstyrelsers or / foran de

Date: 64.05.2019

Une Male



Continuing Section 5.4: Signed by the authority/authorities, elected local government recognized authority or spokesperson representative of the communities located in the transition area(s).

Bollnäs Municipality (Bollnäs Kommun)

Address: Bollnäs Municipality, 821 80 Bollnäs, Sweden

Email: bollnas@bollnas.se Tel: +46-278 250 00

Full name: Marin Centerwall / Marie Centerwall
Title: Kommunalråd

2018 05 22 Date:



Continuing Section 5.4: Signed by the authority/authorities, elected local government recognized authority or spokesperson representative of the communities located in the transition area(s).

Rättvik Municipality (Rättviks Kommun)

Address: Rättviks Municipality , 795 80 Rättvik, Sweden

Email: rattvik@rattvik.se Tel: +46-248 700 00 Hultidustich Kommunalnid 2018-05-28

Full name:

Title:

Date:



5.5. Signed on behalf of the MAB National Committee or focal point:

Programme Committee of Biosphere Programme Sweden (Biosfärprogrammet Sverige)

Address: Swedish Environmental Protection Agency (Naturvardsverket), 106 48 Stockholm,

Sweden

Email: goran.blom@naturvardsverket.se

Tel: +46-10 698 17 11

Full name: SEran Biom

Title: chair Sue of 4 HAZ national com. He

Date: 180502

a m



Part II Description

6. LOCATION (COORDINATES AND MAP(S))

6.1. Provide the biosphere reserve's standard geographical coordinates (all projected under WGS 84).

Table 6.1: Coordinates of the planned biosphere reserve

Cardinal points:	Latitude	Longitude
Most central point	61 31′ 28″	15 27′ 42″
Northernmost point	61 54′ 7″	14 41′ 10″
Southernmost point	61 4′ 34″	15 59′ 24″
Westernmost point	61 42′ 0″	14 30′ 40″
Easternmost point	61 19′ 8″	16 26′ 53″

6.2. Provide a map(s) on a topographic layer of the precise location and delimitation of the three zones of the biosphere reserve (Map(s) shall be provided in both paper and electronic copies). Shapefiles (also in WGS 84 projection system) used to produce the map must be attached to the electronic copy of the form.

The planned biosphere reserve is largely encompassed within the outer limits of the catchment area of the River Voxnan (Fig. 6.1). The part of the catchment area that belongs to Härjedalen Municipality, where the source of River Voxnan is located, is not included in the planned biosphere reserve. In all, the biosphere reserve encompasses four partnering municipalities, two administrative counties and two provinces (see Fact file 2, Table 6.2). The municipalities of Ovanåker and Ljusdal constitute the largest proportion of the biosphere reserve. The biosphere reserve is divided into core areas, buffer zones and transition areas (Fig.6.2). For maps and a list of attached digital shape-files, see Section 19.

Table 6.2: Administrative division of the planned biosphere reserve

Municipality	Administrative County	Province
Ovanåker	Gävleborg	Hälsingland
Ljusdal	Gävleborg	Hälsingland and Dalarna
Bollnäs	Gävleborg	Hälsingland
Rättvik	Dalarna	Dalarna

Fact file 2: Administrative Counties, Municipalities and Provinces in Sweden

The government administration of Sweden is divided into 21 Administrative Counties. The County Administrative Board represents the government on a county level; there are 21 County Administrative Boards (one for each county) in Sweden. Each Administrative County also includes a County Council or a Region responsible for health care and public transport. In comparison with a County Council, a Region has greater responsibility for regional development. The County Councils and Regions are governed by politicians elected by the inhabitants of the Administrative County.

Administrative Counties are in turn divided into Municipalities; there are 290 Municipalities in Sweden. Municipalities are governed by politicians, who are elected by the inhabitants, and are responsible for the major part of the social welfare (schools, social services, geriatric care etc.). Sweden's municipalities cover extensive areas and usually include densely populated areas as well as rural areas.

Sweden is also divided into 25 Provinces. However, these no longer have any administrative relevance, but are often highly associated with the inhabitants' cultural and historical identity.

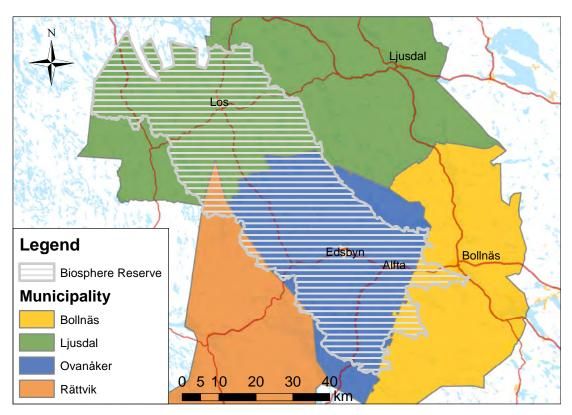


Figure 6.1: figure Municipalities included in the planned biosphere reserve.

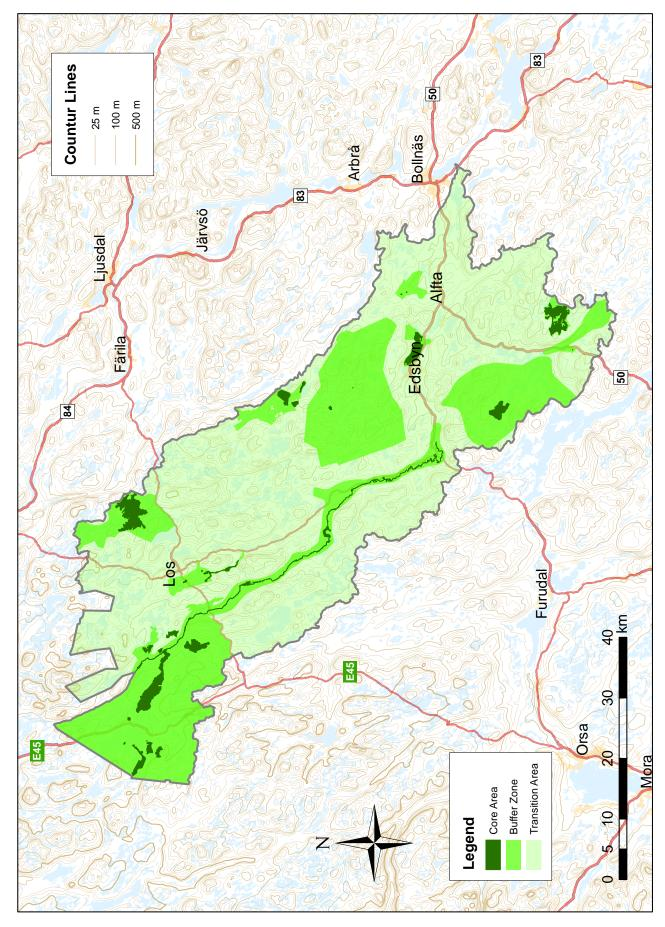


Figure 6.2: Zones of the planned biosphere reserve with core areas, buffer zones and one transition area. All core areas are surrounded by buffer zones. See Section 19.1.1 for maps showing greater detail.

7. AREA (SEE MAP)

7.1.-3. Core Area, Buffer Zone, Transition Area

Table 7.1: Area distribution, total and per zone, for the planned biosphere reserve

		Marine*	
	Terrestrial	(if applicable)	Total
Area of core area(s)	7218 ha	533 ha	7751 ha
Area of buffer zone(s)	102 253 ha	7 353 ha	109 606 ha
Area of transition area(s)	209 617 ha	14 559 ha	224 176 ha
Total	319 088 ha	22 445 ha	341 533 ha

^{*}As in previous Swedish biosphere applications, this is interpreted as limnetic

7.4. Brief rationale of this zonation in terms of the respective functions of the biosphere reserve. If a different type of zonation also exists indicate how it can coexist with the requirements of the biosphere reserve zonation.

The zone division of the planned biosphere reserve follows a nationally adapted model used for previously nominated biosphere reserves in Sweden. With a basis in UNESCO's guiding document for biosphere reserves (The Statutory Framework of Biosphere Reserves and the Seville Strategy), the national model takes Swedish law as its point of departure. The zone division in core areas, buffer zones and transition areas is thus based on existing regulations and protective structures. Consequently, the planned biosphere reserve will not entail any new restrictions concerning ownership, right of use of one's own land or the land of others, or Swedish outdoor access rights (allemansrätt) (Section 9.3).

Core areas shall constitute protected areas in accordance with UNESCO's guidelines. The core areas of the planned biosphere reserve include one National Park, 10 nature reserves, 18 Natura 2000 sites, one cultural heritage reserve and one World Heritage Site (Fig. 7.1, Table 7.2). Any enterprises within the core areas are therefore restricted to activity that is compatible with the aims of the respective protected areas. The core areas thus contribute to fulfil the preservation function of the biosphere reserve.

In accordance with UNESCO's guidelines, core areas should be surrounded by and/or contiguous with buffer zones. Buffer zones of the planned biosphere reserve include areas of national interest (*riksintresse*, *RI*) for nature conservation, cultural heritage and outdoor recreation, as well as one area covered by a nature conservation agreement (*naturvårdsavtal*) with the landowner and one so called SOO area (large unexploited area) (Fig. 7.1, Table 7.2). For a detailed description of how regulations of land use in core areas and buffer zones fulfil zone division requirements of biosphere reserves, see Section 9.3. 9.3.

The transition area includes all remaining land within the planned biosphere reserve. The planned biosphere reserve is largely encompassed within the outer limits of the catchment area of the River Voxnan (Fig. 6.1).

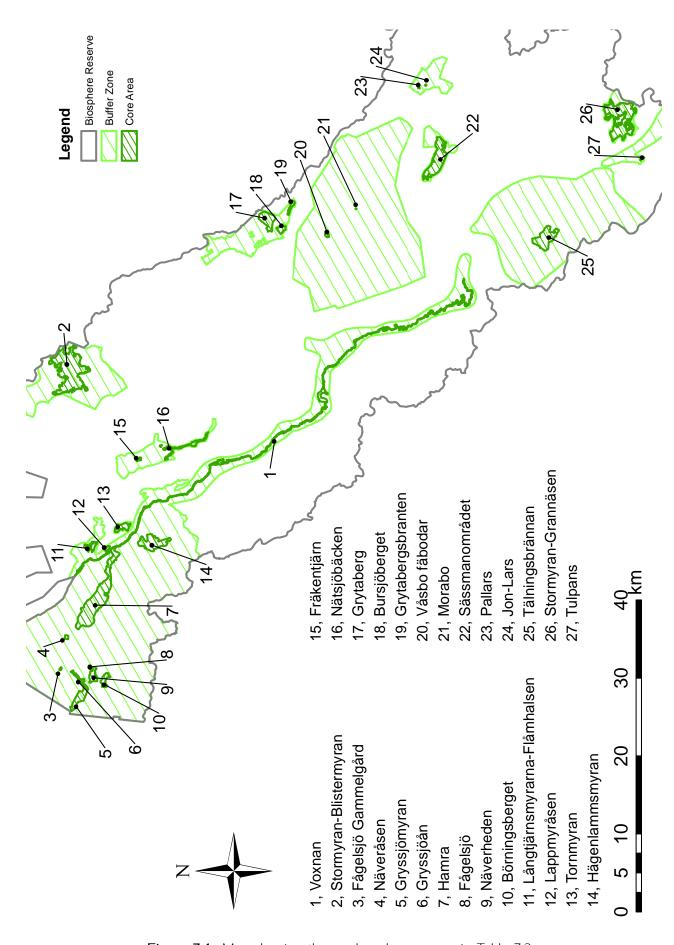


Figure 7.1: Map showing the numbered core areas in Table 7.2

Table 7.2: Short description of core areas of the planned biosphere reserve. Nature reserve UF means that designation process is underway. SPA stands for Natura 2000 according to the EU Birds Directive och SCI stands for Natura 2000 according to the EU Habitats Directive. RI: national interest.

No	Name	Area (ha)	Type of protection	Type of Buffer zone	Description
1	Voxnan	784	Natura 2000 (SCI), partly nature reserve	RI nature conservation, RI outdoor recreation	The River Voxnan extends through the entire planned biosphere reserve. Hylströmmen rapids with its fall of 23 metres is southern Norrland's highest waterfall.
2	Stormyran- Blistermyran	1524	Natura 2000 (SCI)	RI nature conservation	Large and varied complex of peatlands with ancient trees and very rich bird life.
3	Fågelsjö Gammelgård	6	World Heritage Site	RI nature conservation, RI outdoor recreation	The World Heritage Site farm Bortom Åa (Fact file 6) is a representative of a globally unique collection of more than 1,000 decorated Hälsingland farmhouses and approx. 400 decorated rooms in their original place
4	Näveråsen	20	Nature reserve, Natura 2000 (SCI)	RI outdoor recreation	Mixed coniferous woodland with charcteristics of ancient forest; spruce (<i>Picea abies</i>) and pines (<i>Pinus sylvestris</i>) many hundreds of years old tower like old lichen-clad giants.
5	Gryssjömyran	235	Nature reserve	RI nature conservation, RI outdoor recreation	A mosaic landscape of peatlands, small tarns and forest islands, in parts impacted by fire, pines that are many centuries old.
6	Gryssjöån	83	Nature reserve UF	RI nature conservation RI outdoor recreation	The stream Gryssjöån runs through the wetlands of Gryssjömyran (no 5). Traces of the log-driving epoch occur (Section 9.1), and of beaver (<i>Castor fiber</i>) in the form of beaver lodges and dams.
7	Hamra	1382	Natura 2000 (SPA, SCI)	RI nature conservation RI outdoor recreation	A mixture of untouched forest, large peatland complexes with pine-covered islands and unexploited streams. The oldest part of the national park is one of the few unexploited forests in mid-Sweden.
8	Fågelsjö	2	Natura 2000 (SCI)	RI outdoor recreation	Mixed coniferous forest, rich field layer of herbaceous plants and valuable orchids.

Continued on next page

No	Name	Area (ha)	Type of protection	Type of Buffer zone	Description
9	Näverheden	138	Nature reserve	RI outdoor recreation	Natural forest with ancient mixed coniferous trees interspersed with deciduous trees, peatlands and small pools. The nature reserve is the habitat of the three-toed woodpecker (<i>Picoides tridactylus</i>), the capercaillie (<i>Tetrao urogallus</i>), black grouse (<i>Lyrurus tetrix</i>) and hazel grouse (<i>Tetrastes bonasia</i>).
10	Börnings- berget	102	Nature reserve, Natura 2000 (SCI)	RI outdoor recreation	Old mixed coniferous forest with up to 300-year-old pines with fire scars. The nature reserve includes a forest museum with charcoal-burners' huts, tools, sledges and other equipment for forestry work.
11	Långtjärns- myrarna- Flåmhalsen	95	Natura 2000 (SCI)	RI nature conservation	Complex of peatlands with unusually rich flora including several rare plants that thrive on lime soils. One of Hälsingland's most interesting plant habitats.
12	Lappmyråsen	30	Natura 2000 (SCI)	RI nature conservation, RI outdoor recreation	A mosaic of forested and open fens with small forested hills. Forest vegetation rich in herbaceous plants. Locality for vascular plants typical of lime soils and for many rare types of moss, lichen and fungi.
13	Tornmyran	118	Nature reserve, Natura 2000 (SPA, SCI)	RI nature conservation	Varied flark fen with almost unaffected hydrological conditions, which contributes to the high nature values. The area has an interesting and valuable fauna of wetland birds such as waders, passerines and wild ducks.
14	Hägenlamms- myran	457	Nature reserve, Natura 2000 (SPA, SCI)	RI nature conservation, RI outdoor recreation	Large and contiguous complex of mixed peatlands, including rich fens with localities for several kinds of orchid. Abundant occurrence of breeding and visiting birds.
15	Fräkentjärn	13	Natura 2000 (SCI)	RI nature conservation	Peatland area, in parts rich fen, vegetation associated with the lime bedrock of the area. One of the most valuable localities in Gävleborg County of extremely rich fen and a classical plant locality for orchids e.g. lady's slipper (<i>Cypripedium calceolus</i>).
16	Nätsjöbäcken	138	Natura 2000 (SCI)	RI nature conservation	Varied and calcareous peatland complex with high botanical values. Continued on next page

No	Name	Area (ha)	Type of protection	Type of Buffer zone	Description
17	Grytaberget	303	Natura 2000 (SPA, SCI)	Nature conservation agreement (Eco Park)	Areas of natural forests with several rare kinds of moss, lichen, fungi and insects. Also, a rich bird life with various kinds of woodpecker and grouse.
18	Bursjöberget	67	Nature reserve	Nature conservation agreement (Eco Park)	Forest severely affected by fire with plenty of 250–300-year-old pine trees on a steep bouldery east slope. A pine forest grows below the slope having slightly lower natural values where the area was intentionally burnt in 2006 to promote conservation.
19	Grytabergs- branten	52	Natura 2000 (SPA, SCI)	Nature conservation agreement (Eco Park)	Woodland with characteristics of natural forest containing a large proportion of deciduous trees and a rich flora. The old forests are the habitat of various kinds of woodpeckers and grouse as well as moss, lichen and fungi.
20	Våsbo fäbodar	22	Cultural heritage reserve	RI nature conservation, RI heritage environ- ment conservation	The environment at Våsbo Fäbodar Summer Farm represents part of the daily landscape as it appeared to the nineteenth century farmers of Hälsingland (Section 9.1). Well preserved summer-farm buildings, well-kept pasture and meadows with rich flora.
21	Morabo	1	Natura 2000 (SCI)	RI nature conservation, RI heritage environ- ment conservation	Long continuity of use has produced grassland that is poor in nutrition but rich in species. A locality for threatened vascular plants and meadow fungi. The cultural history values of Morabo are high.
22	Sässman- området	644	Natura 2000 (SPA)	RI nature conservation, RI heritage environ- ment conservation	Voxnan meanders gently through the Sässman area surrounded by a mosaic landscape of cultivated fields, deciduous forest, tarns and wetland. Rich bird life and one of Hälsingland's most interesting localities for migrating birds.
23	Pallars	3	World Heritage Site	RI heritage environ- ment conservation	The World Heritage Site farm Pallars (Fact file 5), is a representative of a globally unique collection of more than 1,000 decorated Hälsingland farmhouses and approx. 400 decorated rooms in their original place.
24	Jon-Lars	2	World Heritage Site	RI heritage environ- ment conservation	The World Heritage Site farm Jon-Lars (Fact file 4) is a representative of a globally unique collection of more than 1,000 decorated Hälsingland farmhouses and approx.400 decorated rooms in their original place. Continued on next page

No	Name	Area (ha)	Type of protection	Type of Buffer zone	Description
25	Tälnings- brännan	493	Nature reserve UF	Large unexploited area	Area of wilderness with pine forest.
26	Stormyran- Grannäsen	1039	Natura 2000 (SPA, SCI)	RI nature conservation	Large complex of wetlands with bog- and fen land, tarns, streams and areas of dry land. Rich bird life with e.g. waders and grouse.
27	Tulpans	1	Natura 2000 (SCI)	RI nature conservation, RI heritage environ- ment conservation	1

8. BIOGEOGRAPHICAL REGION

The valley of the River Voxnan, Voxnadalen, is situated in the region of the northern boreal needleleaf forests, between the southern boreal zone, an area with low hills and rivers, and the mid-boreal zone. The latter zone is typical of northern Sweden with high hills and undulating mountainous terrain with outcrops of primary rock.

9. LAND USE

9.1. Historical

The history of the region is characterised by a considerable variation in land use. Differences occur in the land use of the north-western parts and the south-eastern parts of the planned biosphere reserve. This is mainly due to characteristics of the terrain, variations in types of soil and the size of the population. The parts situated on an elevation higher than the marine limit (ML, see Fact file 3, Fig. 9.1) have traditionally not been as attractive for settlement and cultivation as the sedimentary soils of the river valley (areas below ML).

Early land use

Humans have moved around in the area since the early Stone Age, around 5000–3900 BC. Initially, land was used in an extensive way across vast areas, for hunting, fishing, trapping and gathering. Seasonal mobility between different settlement sites occurred. These sites were mainly situated along the coasts, by the side of lakes and rivers and in the river valleys. This is a settlement pattern that continues throughout the history of the area.

The terrain consisted of forests of pine (*Pinus sylvestris*), birch (*Betula pendula*, *B. pubescens*) and hazel (*Corylus avellana*). The late Stone Age (3900–1700 BC) was a lively period in Hälsingland's history, with intensive contacts in various directions, and people moving over extensive parts of the region. The main means of subsistence was still hunting, gathering and fishing. Hunting elk appears to have been an important part of the culture. Around 2000 BC, a hunting culture with an even higher degree of mobility seems to have taken over, which would have involved a more extensive use of the landscape.

Fact file 3: The glacial ice and the marine limit

In the past 250,000 years, three interglacial stages with forest vegetation have succeeded three Ice Ages. During the glacial periods, the Ice Ages, shorter periods of more favourable climate occurred, termed interstadials, with the growth of arctic vegetation. When the latest Ice Age, the Weichsel-glaciation (115,000-10,000 years ago), was at its height, 20,000 years ago, it covered the whole of Scandinavia, the Baltic region and parts of southern Germany. The glacial ice started to melt during a marked climate change that occurred around 20,000 years ago and continued until around 10,000 years ago.

The pressure of the glacial ice caused the crust of the earth to be pressed down at least 800 metres compared with the current level. Moreover, when so much water was bound by the glacial ice, the sea level of the oceans of the world was at least 100 metres lower than the present-day sea level. The surface of the earth strived to return to its original level at the same rate as the glacial ice melted — i.e. a land rise occurred. During the deglaciation, extensive areas of land that were pressed down were flooded by the sea. The highest level of the shoreline, i.e. the marine limit (LM), can be found at different altitudes in different parts of Sweden. This depended on how much the crust of the earth was pressed down by the ice, at what point in time the area became free of ice and the speed of sea level rise.

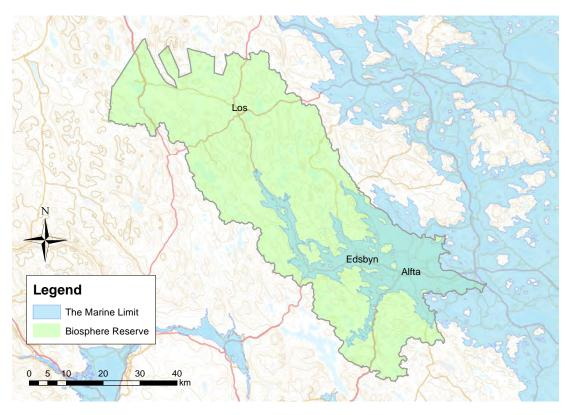


Figure 9.1: The marine limit is 230 metres above the present-day sea level in the planned biosphere reserve.

The emergence and development of farming and summer farms in the region

At the end of the late Stone Age and in the early Bronze Age (2300 BC-1100 BC) some of the population became farmers and cattle herders. Archaeological finds in the area around Alfta indicate that agriculture, combined with use of forest resources, was introduced to the south-eastern parts of the region as early as the Bronze Age (1100 BC-500 BC). This was a period when large areas were grazed, including forests and shoreside meadows. The intensive grazing probably also meant that there was a greater need for collecting leaves. Cultivation may have started during this period. The increasing intensity of grazing started the gradual transformation of the land into an open cultural landscape. With woodland grazing, a tradition of land management was founded that continued for many thousands of years.

In the early Iron Age (500 BC-AD 550), land use was characterised by grazing of extensive areas, cultivation close to the farms, haymaking and gathering of leaves. The landscape of this period was most likely highly dominated by meadows, and pollarded or coppiced trees. Grazing in the forest continued to be predominant. Animals started to be stabled during the same period, which provided the conditions for permanent and manured fields. When the use of iron became common at Iron Age farms, it was easier to reap winter fodder for the animals. Finds of burials dating from this period indicate that areas around Ovanåker and Alfta were permanently settled, and that people were occupied with cultivation of grain, sheep husbandry, timber work, fishing and hunting of furred animals.

Two global natural catastrophes (probably volcano eruptions) occurred in the years AD 536-537 and around AD 542, which caused crop failures, severely affecting human society for a long time. Land use appears to have changed radically due to these crises; many farms were abandoned and a large number of fields became overgrown. A phase of recovery did not occur until the late Iron Age.

During the late Iron Age (AD 550-1050), a new system of transhumance was established,

with a home farm and a summer farm (fäbod). The summer farm could be located at a great distance from the home farm (where people lived in the village). The summer farm usually consisted of a cottage with a stove, a shed for the animals and a cellar. Cows and smaller animals were grazed on the grassland and woodland surrounding the summer farm (on the outlying land). Such a system of summer farms was a way to maximise grazing resources for the farm animals. The new system of summer farms intensified grazing in the outlying land, but allowed the grass near the home village to be harvested for winter fodder. This was harvested as hay and stored in barns located in the meadows. Meadows and other grassland were spread over quite large areas, which meant that there was one barn for each hayfield. Summer farms continued to be a predominant part of animal husbandry during the Middle Ages (AD 1050-1500). In the western parts of the region, however, farmland was still of less importance for the economy and subsistence. In these parts, the first summer farms and fields were probably only established in the thirteenth century.

At the beginning of the sixteenth century, there was a steady expansion of settlement and farmland. This meant that 200 farmers lived in each of the parishes of Alfta, Arbrå and Ljusdal in 1535, making these church parishes the largest in Hälsingland. Bollnäs and Ljusdal were also among the parishes with the greatest number of villages. Early tax records dating from the sixteenth century specify that the parishes in southern Hälsingland should pay tax in cloth and skins, while the northerly parishes should pay tax in grain. An interpretation of this is that cultivation of grain was the principal production in northern Hälsingland, and cultivation of flax along with hunting and trapping was the main subsistence in the southern parts. More or less the same sites were settled in the seventeenth and eighteenth centuries as during the late Iron Age. Later settlement expanded from these established locations.

The land, with hayfields and meadows, belonging to farms that were settled at an earlier date was often spread over large areas in an unsystematic way due to ancient standards, while the land belonging to farms of a later date was more geographically clustered. Meadows were much more common in the open cultural landscape than cultivated fields would have been. However, from the middle of the eighteenth century, meadows were converted into cultivated fields in line with technical agricultural advancements.

An early method of crop rotation, termed *svaljord* in Swedish, alternating flax, grain and grass, was typical for this region and for Hälsingland generally during this period. This kind of crop rotation meant that the nutrition of the soil did not deteriorate, and therefore yielded a better harvest. In the first year, flax was sown in fields that were not manured but only ploughed. The following year, the field was manured and cereals were sown. After that, several years of grass followed. Large crops of flax were grown by this method of *svaljord* agriculture. Flax cultivation in the region and in Hälsingland was considerable from the eighteenth century until the time of World War II, particularly during the first half of the nineteenth century.

The system of summer farms was at its height during the nineteenth century and was largely concentrated to areas of poor soils on moraine land on the outer edges of the central settlement. Historical maps from the middle of the eighteenth century, of the parishes of Alfta, Bollnäs and Ovanåker, show that all the woodlands belonged to summer farms. By the middle of the nineteenth century there had been almost a twofold increase in the number of summer farms. At the end of the nineteenth century, practically all land that was possible to cultivate was ploughed. However, the use of summer farms along with hunting and fishing lost its economic importance during the course of the twentieth century. In Hälsingland, the total acreage of cultivated land peaked during the 1930s, after which cultivation gradually became less important. Throughout the course of time, the region of Alfta, Ovanåker and the entire lower part of the River Voxnan valley has been considered extremely fertile and has traditionally been said to be the 'granary of Hälsingland'.

Forest use

Forest management was introduced to the region during the Bronze Age (1100–500 BC), at least in the south-eastern parts. In the late Iron Age (AD 550–1050), slash-and-burn farming was practiced in the forests to establish new fields for cultivation around the settled villages. At the same time, extensive iron production (seventh century) started up in the region. There was a demand for iron, which was malleable and durable. During this period, there was a strong increase in iron production in Hälsingland, and it grew in economic importance, for instance along the valleys of the River Voxnan. The iron ore was extracted from the bogs of the area. Large amounts of charcoal were produced by burning forest raw material; it was used for the process of refining the iron ore in hand built bloomery furnaces. Plenty of remains of earth pits or mounds for burning charcoal can still be seen in the region today; these are all testimonies of ancient use of the woods.

Owing to the Black Death, agricultural crisis and failure of crops in the Middle Ages (fourteenth century), large-scale production of iron became a survival strategy for the farmers of the region. In some parts, the large-scale iron production continued until the nineteenth century. In the eighteenth century and early nineteenth century large iron works, like those in the villages of Svabensverk and Voxnabruk, were established in the woodlands. This caused a great increase in charcoal-related work in the region, resulting in deforestation of large areas.

The wave of industrialisation that occurred in the nineteenth century involved the construction of large sawmills in Hälsingland. Forest management was further intensified through the development of new economic politics, along with continuous expansion of settlement, when woodland was utilised for building housing for workers. During the course of the twentieth century, the woodlands gradually transformed into cultivated production forests. It was only in the latter part of the twentieth century that demand arose for preserving the remaining natural forests.

Settlement of Forest Finns

Migration of people referred to as 'Forest Finns' or 'Burn-Beating Finns' to areas of coniferous forest in Scandinavia commenced in the late sixteenth century and early seventeenth century. The Forest Finns originally came from Savolax in Finland. Thousands of Forest Finns settled in woodlands in mid- and north Sweden. Towards the middle of the seventeenth century, they also settled in parts of Norway and New Sweden in North America. Since Finland was part of the Swedish nation during this period (thirteenth century until 1809), the Forest Finns were in a strict sense also Swedes.

Pioneers among the Forest Finns sought out uninhabited areas of state owned common land. Forest Finns who came later, usually found that the state owned common land was already occupied. Instead, they bought a piece of woodland from farmers. Some of the Forest Finns settled in the forests of summer farms, either by buying land from the joint owners of the summer farm, or by taking over the management of the summer farm in exchange for the use of its land and housing (termed as *vallvaktare* – pasture keepers). This system of pasture keepers was peculiar to the Finn Forests of southern Hälsingland, and particularly the forests of Bollnäs.

Slash-and-burn agriculture, which made it possible to farm land that was entirely forested, was the Forest Finns' primary means of making a living during the first settlement phase. Areas of spruce forest were chosen, since spruce (*Picea abies*) thrives on rich soils and was therefore an indicator of soils suitable for slash-and-burn agriculture. In the early spring, trees were cut down or ringbarked; the trees were then left to dry for a period of one to two years. Around midsummer in the third year, the ground was burnt and swidden rye was sown on the field when the ashes had cooled. In a favourable year, one litre of seed could yield 100 litres of rye.



Figure 9.2: A runner for a sledge found to the north of Edsbyn, dating from 3500 BC. The picture shows the runner from above and beneath. Photography: Joakim Wehlin

Slash-and-burn agriculture required extensive areas; only one to two crops could be harvested from the same place. After a few years, the swidden fields were then abandoned or reused as fields for cultivation of other crops. Rich grass grew on swidden fields the first few years after they were abandoned, making them attractive land for pasture; they could either be mowed or be used for grazing. Other important means of subsistence for the Forest Finns included cattle husbandry, cultivation, fishing and hunting.

The Finnish settlements constituted islands of habitation in previously entirely unpopulated woodlands. However, during a period of 200 years, the economic resources of the Forest Finns deteriorated at the same rate as more timber was needed for the iron works. Owners of the ironworks regarded Forest Finns as competitors for forest resources and timber needed for producing charcoal. When the state realised the economic possibilities of iron production, they started to favour this group at the expense of the new settlement of the Forest Finns.

Water use

Lakes, rivers and streams of the area have historically functioned as important waterways from a variety of aspects. Sledges were useful in wintertime for transportation. The remains of Hälsingland's oldest sledge, dating from 3700 BC, have been found in Ovanåker parish (Fig. 9.2).

In the Middle Ages, a substantial expansion of settlement occurred along the water system of the region; this meant that extensive areas were deforested and settled, for example in Alfta and Bollnäs. During this period, the environment in and around the rivers and streams started to be affected by the construction of water mills used for a variety of purposes (thirteenth century). From a historical perspective, the use of water power has been of considerable significance for the production of flax and linen in the region. Flax-processing was mechanised even during the seventeenth and eighteenth centuries. Water powered flax processing mills replaced heavy manual stages of the work. In 1825, there were around 1500 water powered flax processing mills in Hälsingland. Water power was invaluable for the iron works too. During the Middle Ages and the sixteenth century, the state had interests in fish trapping in the River Voxnan valley, for example, eel fishing in Bollnäs, Ljusdal and Alfta Kyrkby.

In the nineteenth century, transporting timber by floating it in waterways, log-driving (flottning), developed into an important business in the region. The routes for driving logs in the River Voxnan and its tributaries made it possible to transport timber to the sawmills of the district, where the raw material of the forest could be transformed into planks and boards for construction work. Log driving was made easier by smoothing the river bed, removing stones and other protruding hindrances, straightening streams and making them narrower (by constructing stone banks). In 1854, the owners of the iron works, Voxna Bruk, built a steam powered saw mill at the mouth of the Rivers Ljusnan and Voxnan. A large-scale state-funded enterprise of adapting River Voxnan to become a route for log-driving then commenced. In 1869, a log-driving company started up; they took charge of all log driving in the river in exchange for a fee from the sawmills. Around a hundred years later, the log-driving epoch of the region ended (1966), when the labour-intensive log-driving was no longer profitable. Throughout the course of this epoch, around 4-5 million logs had floated down-stream to the coastal sawmills during a few hectic summer weeks each year. The log-driving epoch had an extensive impact on the cultural landscape of the region (Section 10.6), as well as on the ecology of the waterways (Section 11.5).

In the mid-twentieth century, large-scale construction started of hydroelectric power stations and regulating dams in Voxnan and its main tributaries. Today, there are 8 hydraulic power stations and regulating dams that have greatly impacted the cultural landscape of the region and the ecology of the waterways (Section 11.5).

9.2. Who are the main users of the biosphere reserve? (for each zone, and main resources used). If applicable, describe the level of involvement of indigenous people taking into account the "United Nations Declaration on the Rights of Indigenous Peoples".

No land use within the planned biosphere reserve is related to the indigenous people, the Sami's traditional reindeer herding, or other related conflicts of interest. The main users of each zone are described below.

Core areas

The core areas mainly constitute a place for outdoor life and recreation (cultural ecosystem services). Picking berries and mushrooms is permitted in the core area (provisioning ecosystem services), as long as it is not specified otherwise in the regulations of each core area.

Hunting and fishing (with fishing licence) may be permitted in certain cases. Some of the core areas covered by Natura 2000 regulations are inhabited and the inhabitants can use their land in agreement with the current regulations.

Buffer zones

Buffer zones are used for outdoor life, recreation, for picking berries and mushrooms, and for hunting and fishing. Several villages and small communities, permanently inhabited or only inhabited in summer months, are situated in buffer zones. A large proportion of the buffer zones consist of woodlands, used by private forest owners and larger companies for forest raw material. 40% of the private owners are women (2010). The proportion of farmland in the buffer zones is small.

Transition areas

The major part of the inhabitants of the planned biosphere reserve live in the transition area. In addition, a great number of visitors come to the area each year. Access to outdoor life, recreation, mushroom and berry picking, as well as hunting and fishing is excellent even in the transition area. Within close range of communities, there are several popular open-air recreation areas with signposted walking trails. Woodlands are used for timber by private forest owners and larger companies. A large proportion of the transition area is farmland.

9.3. What are the rules (including customary or traditional) of land use in and access to each zone of the biosphere reserve?

The starting points for the national zonation model (Section 7.4) are UNESCO's guidance on biosphere reserves (The Statutory Framework of Biosphere Reserves and the Seville Strategy) and existing Swedish legislation. Swedish environmental legislation and other general rules governing land use are outlined below, both in general terms and in relation to each zone.

The Planning and Building Act (Plan- och bygglagen)

All planning relating to land, water and construction is regulated by the Swedish Planning and Building Act (PBL). Swedish municipalities have a 'planning monopoly' – this means that they themselves decide how land in their areas is to be used and developed. Under the terms of the PBL, all municipalities must have a current Structure Plan (ÖP) that states how areas of land and water are to be used and the nature of urban development across the municipality. An ÖP must also show how the municipality will safeguard national interests in the local area (see buffer zones).

The Swedish Environmental Code (Miljöbalken)

Swedish environmental legislation is set out in the 1999 Swedish Environmental Code (MB). The aim of the MB is to promote sustainable development so that future generations are able to live in a positive, healthy environment. The law contains various provisions that together help to maintain the varying natural environment in all the zones of the proposed biosphere reserve. Selected examples are given below.

MB Chapters 1–6 contain several overarching provisions, including the general provisions. The general provisions are implemented through the designation of areas of national interest for nature conservation, conservation of the heritage environment and outdoor recreation.

MB Chapters 7-8 contain provisions on the protection of nature; for example, Chapter 7 supports the designation of nature reserves. Chapter 7 also contains the 'shore protection provisions'. The shore protection provisions cover all lakes and watercourses, irrespective

of size, and ensure that an area 100 m in each direction from the shore is protected from exploitation (e.g. the erection of new buildings). In special cases, the protection areas may be extended to 300 m each side of the shoreline. The aim of shore protection is to preserve public access to shore areas for recreation and to protect plants and animals who live on or near shores or in the water. Applications for exemption from the shore protection provisions can be made to the County Administrative Board.

MB Chapter 8 sets out the Species Protection Ordinance (*Artskyddsförordningen*), whose detailed provisions relate to the protection of species and the regulation of the import, export, transportation, storage, trade, preparation and display of species from the wild. The Species Protection Ordinance implements a significant number of the regulations contained in the EU Habitats Directive and the EU Birds Directive.

MB Chapter 11 regulates water operations and structures. Projects such as the construction of dams, installations to regulate water level and the abstraction of ground water generally require a permit from the Land and Environment Court or the County Administrative Board.

MB Chapter 12 contains regulations relating to the duty to consult. Those proposing actions or activity that may have a significant impact on the natural environment but are not covered by permit or notification requirements in other MB provisions must submit a notice of consultation to the County Administrative Board or the Swedish Forest Agency. The duty to consult with the authorities may apply to activity such as the clearance of vegetation from lakes and watercourses, quarrying for domestic use, energy forestry and organised outdoor events.

The MB also contains provisions on environmentally-hazardous activities, health protection, waste and producer responsibility.

The Heritage Environment Act (Kulturmiljölagen)

Protecting and conserving our heritage environments, buildings and ancient remains is a national responsibility, as stated in the Swedish Heritage Environment Act (*Kulturmiljölagen, KML*). The aim of the KML is to safeguard a diverse cultural heritage for future generations. The KML provides particularly strong protection for ancient monuments and remains. It has the power to designate certain buildings as 'historic buildings', which should be seen as the highest level of protection a building can have. There are several historic buildings in the proposed biosphere reserve.

Hunting and fishing

In Sweden, the hunting of game is regulated by the Hunting Act/Hunting Ordinance (*Jaktla-gen/Jaktförordningen*). Hunting takes place on most agricultural or forestry land that has not been set aside to be left unmanaged. Sections of the EU Habitats Directive and EU Birds Directive have been partially incorporated into the Hunting Act/Hunting Ordinance

Recreational fishing is regulated by the Fisheries Act (*Fiskelagen*) and the Fishing, Aquaculture and Fishing Industry Regulation (*Förordningen om fisket, vattenbruket och fiskenäringen*), as well as the regulations issued by the Swedish Agency for Marine and Water Management (*Havs- och Vattenmyndigheten*).

Outdoor access rights and other customary rights

The Swedish *allemansrätten* gives everyone the right to access to the natural environment and can be seen as part of the country's national heritage. This right has been upheld in the Swedish constitution since 1994. In practice, it confers both rights and responsibilities on those enjoying the countryside. The guiding principle for use might be said to be encapsulated in the motto "don't disturb – don't destroy." Every person is entitled to cross another person's property (i.e. land and water), on foot at least, and also to access the land for short

periods for such purposes as gathering berries or mushrooms or camping overnight in a tent. In return, we have certain responsibilities in terms of showing consideration to landowners, nature and wildlife and other people. Access is not permitted to private land close to housing or cultivated land if there is a danger that crops might be damaged.

Another customary Swedish right is general grazing rights in the outlying parts of a forest (*Lag 1933:269 om ägofred*). This means summer farmers may allow their animals to graze freely on forest pasture, although the right is currently seldom exercised.

Core areas

The core areas of the proposed biosphere reserve coincide with existing legally-protected areas (a National Park, nature reserves, Natura 2000 sites, a cultural heritage reserve and a World Heritage Site). The core areas in the biosphere reserve and their formal protected status are shown in Section 7.4. A detailed description of all core areas is given in Section 19.1.1.

National Parks

An area with national park status enjoys the highest possible level of protection in order to ensure the conservation of its unique natural assets. Land in national parks is owned by the state and managed by the County Administrative Board. The proposed biosphere reserve includes Hamra National Park, where forest and peatland have mostly been left unmanaged. Controlled burning is sometimes carried out to maintain specific natural assets in the national park. Ditches in the Park have also been filled in to recreate the original hydrological conditions.

The Park is open to the general public and easily accessible. Visitors may roam freely across the entire national park area. The regulations applying to Hamra National Park stipulate what activities are permitted or not permitted within the Park and what visiting members of the public may or may not do. For example, visitors are allowed to pick flowers, berries or mushrooms for their own use and also camp overnight in a tent for two consecutive nights. Activities not permitted include damaging or removing living/dead plant material, moss or lichen or driving a motor vehicle anywhere other than on a public road. Hunting (except mink culling) is also forbidden.

Nature reserves

The land in a nature reserve may be owned by a municipality, privately owned or state owned and it may be managed by the County Administrative Board or a municipality. When a nature reserve (or a national park) is established, all or some of the ownership rights are transferred from the landowner to the state in return for financial compensation.

Each nature reserve is subject to unique regulations that aim to protect the unique natural values of the area in question. The regulations may be targeted at landowners or the general public, and they must not prohibit more than is strictly necessary to conserve and foster the natural and recreational values of the area. For example, fishing and hunting are permitted provided that there is no specific reason to protect a valuable species. There is often a ban on cutting down forests, digging, quarrying or impacting the ground in some other way and on erecting buildings. However, some management tasks, such as controlled burning, clearing excessive undergrowth, constructing walking trails and traditional haymaking and grazing are allowed if they are necessary for conserving the area's natural values.

A nature reserve can also serve to meet recreational needs. Visitors can roam freely across all parts of all the nature reserves in Voxnadalen. As in Hamra National Park, members of the public can pick flowers, berries and mushrooms for their own use unless otherwise indicated in the specific regulations for an individual reserve.

Natura 2000

Natura 2000 sites form part of the EU network of protected areas and are designated under the terms of the EU Habitats Directive and the EU Birds Directive. The County Administrative Boards are responsible for management, protection and oversight, and must produce a conservation management plan for each separate Natura 2000 site. Land use such as farming may be permitted at a Natura 2000 site, but there must be no risk of significant impact on the natural values that the site has been established to protect. The decision as to whether a particular use of land may continue or be permitted in a Natura 2000 site is made on an individual case basis by the County Administrative Board. Natura 2000 designation does not normally entail restrictions on hunting or fishing.

Cultural heritage reserves

In a cultural heritage reserve, a heritage environment is given protection against deterioration and damage through the regulations set out as part of the decision-making process. There is one cultural heritage reserve in the proposed biosphere reserve – Våsbo Fäbodar Summer Farm. The management plan for Våsbo Fäbodar Summer Farm stipulates continued and careful use of land and buildings using traditional methods. The reserve is managed by the County Administrative Board.

World Heritage Site

Three of the seven decorated farmhouses listed as a UNESCO World Heritage Site are located within the proposed biosphere reserve. Sweden's ratification of the World Heritage Convention and acceptance of the World Heritage Site nomination constitutes a promise to preserve the unique Hälsingland farmhouses. All the villages where the World Heritage Site farmhouses are situated are also covered by specific area regulations that give every building in the villages individual protection. It was Ovanåker Municipality's work on a comprehensive buildings survey between 1998 and 2001 that led to the adoption of specific area regulations that apply to particular villages with large numbers of cultural assets.

Buffer zones

The buffer zones in the proposed biosphere reserve coincide with existing areas of national interest for nature conservation, outdoor recreation and heritage environment conservation, an SOO (large unexploited area) and an area with a nature conservation agreement. The buffer zones in the biosphere reserve are listed along with their formal status in Section 7.4.

Areas of national interest for nature conservation, conservation of the heritage environment and outdoor recreation

An area designated as being of national interest for nature conservation, outdoor recreation and heritage environment conservation is an area whose natural, recreational or heritage environment values are so significant that they are important for the country as a whole. These national interests are regulated through the general provisions in Chapter 3 of the Environmental Code, and the interests must be given priority over other general or individual interests when determining issues around land use. Requests for changes in land or water use must not lead to material damage to natural or heritage environments. Precisely how a particular national interest is to be upheld is clarified during permit application processes. Ongoing uses of land in areas of national interest, such as forestry, are not prohibited.

The national interest may even be seen as passive in so far as it does not require any positive action to be taken, such as retaining areas of open cultivated land, for the designation to remain valid. The Swedish Environmental Protection Agency (*Naturvårdsverket*) is

responsible for designations of areas of national interest for nature conservation and outdoor recreation while designations of areas of national interest for heritage environment conservation are the responsibility of the Swedish National Heritage Board (*Riksantikvarieämbetet*). Responsibility for the areas of national interest is shared by the relevant County Administrative Boards and municipalities

Large unexploited areas (Stora opåverkade områden)

Chapter 3 of the MB (Environmental Code) stipulates that large areas of land and water that are only slightly or not at all affected by development projects or other intrusions in the environment (*stora opåverkade områden, SOO*) must be protected against actions or activity that could have a significant effect on their character. Municipalities have to show in their Structure Plan which areas have SOO characteristics. Ovanåker Municipality has designated one SOO in its Thematic Structure Plan – Wind power and large unexploited areas (*Tematisk översiktsplan – Vindkraft och stora opåverkade områden*).

A SOO reported in a municipal Structure Plan has no absolute legal protection, but municipalities, governmental bodies and stakeholder groups may argue for a SOO to be given consideration and protection when dealing with matters requiring permits (such as the construction of wind turbines or new, larger roads, or establishing extraction sites, storage areas and tips).

Woodland nature conservation agreements

Woodland nature conservation agreements are voluntary agreements made between a land-owner and an authority (the Swedish Forest Agency, County Administrative Board or a municipality). Agreements are valid for a fixed period of no more than 50 years. These agreements are put in place to conserve and develop the high natural values already in place.

Sveaskog, the state-owned forestry company, is establishing 'eco parks' on the basis of a conservation agreement between Sveaskog (the landowner) and the Swedish Forest Agency. Sveaskog has 37 eco parks in Sweden, and one, the Eco Park at Grytaberg (2,700 hectares), is part of the proposed biosphere reserve. An eco park must be at least 1,000 hectares in size, and at least 50% of the forested area must not be used for forestry but either left undisturbed or managed so as to enhance its natural values. In parts of an eco park where the natural values are low, or where they may take a long time to restore, forestry activity may continue even after the eco park has been established provided due attention is given to the environment. The ecological objectives for the management of the Eco Park at Grytaberg are set out in Sveaskog's eco park plan for Grytaberg.

The Swedish Forestry Act (Skogsvårdslagen) and other voluntary commitments

Forestry in Sweden is regulated by the Swedish Forestry Act (Skogsvårdslagen), which sets out how the forestry industry should take account of natural and heritage environment assets. The Swedish Forest Agency is responsible for processing and reviewing applications for felling and for monitoring felling activities and action taken for regeneration. The law states that reafforestation, or any other action to facilitate natural regeneration, must be undertaken no later than three years after felling. Swedish forestry policy is based on the principle of 'freedom with responsibility', meaning that in order to protect areas of productive forest land, landowners are expected to voluntarily set aside land with substantial numbers of natural, cultural or social assets without financial compensation. The voluntary set–aside land must consist of at least 0.5 hectares of contiguous productive forest land.

County Administrative Boards give an opinion any proposals for felling that affect high natural values, areas adjoining farmland or particularly valuable watercourses, lakes and wetlands. In addition, felling applications affecting known occurrences of species protected

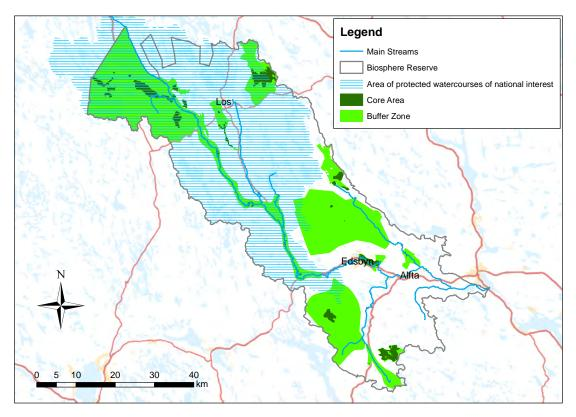


Figure 9.3: The Environmental Code prohibits hydropower power stations and water regulation or water diversion schemes for power generation purposes within the area of protected watercourses of national interest.

under the Species Protection Ordinance must be referred by the Swedish Forest Agency to the County Administrative Board for comment.

Forest owners who have signed up voluntarily to the Forest Stewardship Council (FSC) and Programme for the Endorsement of Forest Certification (PEFC) schemes adhere to the commitments made by each of these organisations. The FSC and PEFC aim to promote a balance between the environmental, social and financial interests in forestry. The current inclusion of forestry in various environmental and quality standards (including the FSC and PEFC) has driven an increase in the proportion of land set aside voluntarily. The FSC standard requires at least 5% of land holdings to be set aside for nature conservation purposes.

The transition area

The transition area is subject to the same overarching rules and environmental legislation set out above. Forestry in the transition area is regulated by the Swedish Forestry Act. The majority of private forest owners and major companies are also members of the FSC and PEFC. Within the transition area there are private forest owners who have entered into fixed-period nature conservation agreements with the Swedish Forest Agency or County Administrative Board.

Small areas of land and water that are valuable habitats for endangered species or species deserving of protection can be given statutory protection through the establishment of biotope protection areas. The conservation of small biotopes is very important for biodiversity. There are several woodland biotope protection areas in both the transition area and the buffer zones.

In addition to the biotope protection areas agreed by the County Administrative Board, the municipality or the Swedish Forest Agency on a case by case basis, there are areas

throughout the country that have general protection by virtue of biotope protection area status. Avenues of mainly mature deciduous trees, springs with surrounding wetlands, clearance cairns, stone walls and non-arable outcrops are all examples of the types of natural sites that are covered by general biotope protection.

Parts of the River Voxnan's catchment area have also been designated as protected watercourses of national interest (Fig. 9.3). The area of national interest covers the Voxnan plus its headwaters and tributaries upstream of Vallhaga power station. Chapter 4 of the Environmental Code prohibits hydropower schemes, water regulation and water diversion schemes for power generation purposes within the specified area.

9.4. Describe women's and men's different levels of access to and control over resources.

The majority of forest owners in the area are men, which is representative of the position in the country as a whole (61% men, 2012). The same applies to ownership of agricultural land. This division of ownership is evidence of the survival of the traditional patriarchal system in which men and women took responsibility for different areas. In the case of hunting and fishing too, men have traditionally been involved to a greater extent than women. However, there is increasing interest in hunting amongst women and young people in Sweden.

Women and men will have equal access to the area's ecosystem services. Two of the four municipalities involved in the proposed biosphere reserve (Ovanåker and Ljusdal) have signed the Council of European Municipalities and Regions' 'European Charter for Equality of Women and Men in Local Life'. In doing so, they have committed themselves to working actively towards gender equality as a fundamental right, to abolishing stereotypical perceptions of gender and to achieving balanced representation of women and men in various decision–making processes.

10. HUMAN POPULATION OF PROPOSED BIOSPHERE RE-SERVE

10.1.-3. Core Area, Buffer Zone, Transition Area

Table 10.1: Number of inhabitants in the planned biosphere reserve

Area	Permanently	Seasonally
Core area(s)	560	200
Buffer zone(s)	1350	700
Transition area(s)	11330	3600
Total	13240	4500

10.4. Brief description of local communities living within or near the proposed biosphere reserve

The population of the planned biosphere reserve amounts to ca 13,200 people, most people live in the transition area (Table 10.1). The major part of the built-up areas are concentrated in the River Voxnan valley and its connected lake system, while the rest of the population is spread out in smaller villages. These villages are usually located along main roads.

The two largest communities (\geq 2000 inhabitants) are Edsbyn and Alfta (Table 10.2, Fig. 10.1). There are several small communities (50–199 inhabitants) in the area. The river valley, Voxnadalen, is in its entirety a sparsely populated rural area with approximately 8 inhabitants/km², which can be compared with the national average and the EU average of ca 22 and ca 115 inhabitants/km², respectively.

The population largely comprises ethnic Swedes. During the past years, there has been an increase in the number of people born in other countries. In 2015, this group was 7% of the total population. The main part of the population consists of people of working age (20–64). Predictions for the future indicate that the proportion of people over 65 will increase, while there will be a decrease in the number of people of working age. The latter is a relatively common trend in Sweden's rural areas. However, the number of people between the ages 0–19 is estimated to continue to be fairly stable during the coming 15 years.

Most of the population work in the industries of the area, or at any of the numerous small companies. Local industries and small companies largely encompass forestry industry, engineering businesses and modern technology. Two of the largest private employers, Edsbyverken and Svenska Fönster, have a long history; they were established in 1899 and 1962, respectively. Both companies are located in Edsbyn.

10.5. Name(s) of the major settlement(s) within and near the proposed biosphere reserve with reference to the map (section 6.2):

The names, population and geographical location of the main inhabited areas are shown in Table 10.2 and in Fig. 10.1. Two communities, Bollnäs (12,842 inhabitants) and Sveg (2,547)

Table 10.2: Communities in the planned biosphere reserve.

Community	Inhabitants			
Edsbyn	3985			
Alfta	2155			
Roteberg	393			
Los	387			
Runemo	263			
Viksjöfors	244			
Ovanåker	212			
Freluga	194			
Voxnabruk	135			
Ullungsfors	130			
Hamra	93			
Norra Knåda	93			
Södra Knåda	63			
Söräng	65			
Bodåker	64			
Tandsjöborg	61			
Långhed	55			
Edstuga	55			
Ämnebo	51			

are situated close to the planned biosphere reserve, on the south-eastern and north-western sides, respectively (Fig. 3.3).

10.6. Cultural significance

From a historical perspective, ecosystem services that are generated by forests, waterways, and farmland have had a considerable influence on the economic and cultural historical development of the area. Favourable economic conditions, combined with the absence of a powerful aristocracy, provided space for a strong and homogeneous group of independent farmers. Today, the area is characterised by a strong spirit of enterprise, entrepreneurship and strong social networks in the form of, for example, Free Churches and sports associations.

Forest use and the log-driving epoch

Forest use has a central role in Voxnadalen's cultural history. The forest provided the farmers of the area, not only with timber, material for fences and birch bark for roofs, but also forest pasture for the animals, winter fodder from mowing the peatlands and gathering leaves. Bogiron ore and charcoal, important raw materials for iron production, were other products of the forest. The forest continues to be an important source of income for the area even to this day.

In a historical perspective, hunting and gathering in the forest were vital means of subsistence for the first inhabitants. Hunting continued to be an important source of meat and skins. Today, hunting is a significant leisure activity in the area and a way of life for many people.

There are still many signs of the historical use of the forests of the river valley. Near the River Voxnan, there are plenty of remains of charcoal production sites (Fig. 10.2) from the time when forest resources supplied the iron works with the charcoal that was necessary for processing iron. Charcoal burners worked in the forests, burning timber into charcoal, right up until charcoal was replaced by coal.

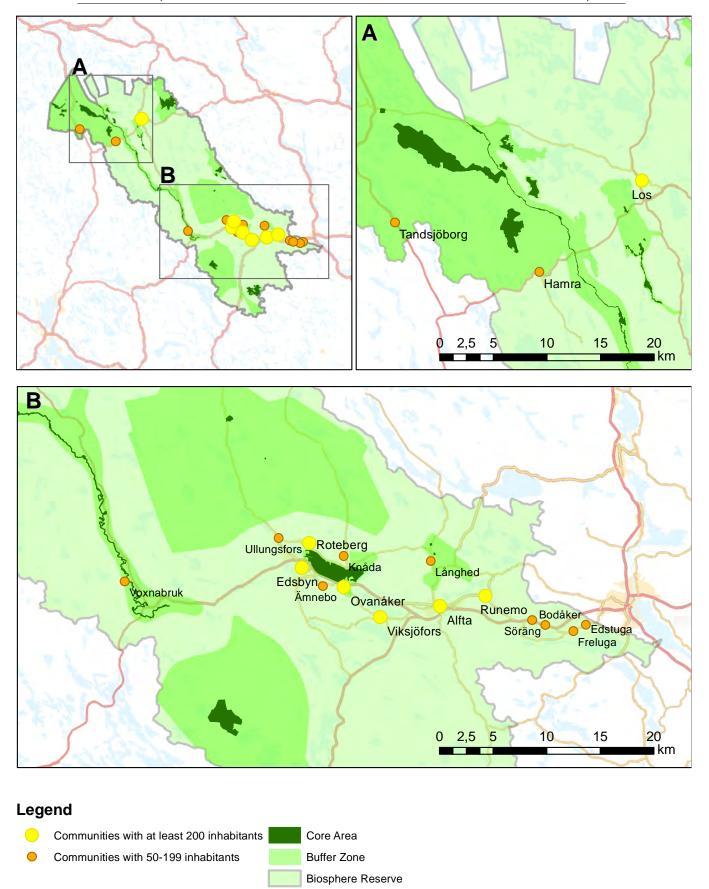


Figure 10.1: Communities with at least 50 inhabitants in the planned biosphere reserve.

The farmers of Hälsingland have a long tradition of handling timber. Consequently, the industrialisation that swept over the country in the nineteenth century was based on forestry work in this area. Large sawmills were constructed, but initially the establishment of modern sawmills was inhibited by the iron industry that needed charcoal for the iron works. In the mid-nineteenth century, the farmers started to sell rights to cut timber on their property. At the same time, there was an increase in de-



Figure 10.2: A cross-section of a charcoal stack that is lit at the centre. The timber is placed standing on end and is then covered with earth and brushwood to prevent the air-flow. Illustration: Fia Johannessen.

mand for timber in other countries. Local raw materials supplied by Hälsingland farmers thus became attractive. The profit from timber and sales of timber rights provided a good income; the farmers had more money than ever to spend.

Log driving along the River Voxnan became a considerable industry in the nineteenth century and early twentieth century. The log-driving epoch had a severe impact on the cultural landscape. Waterways were cleared of stones and other hindrances to facilitate the transport of timber. Stone and wooden structures were built on a large scale to steer the timber. Sometimes side streams were blocked, which affected the flow and depth of the water. The labour-intensive log driving was often dangerous work that was performed during a few hectic weeks in early summer (Fig. 10.4). Log driving was finished at the end of July when the so-called rump (sw. *rumpan*) passed down the river. This was when the log drivers went down the river in boats to make sure that no timber had become stuck or had been left behind on land.

Log driving in the River Voxnan ended (in the 1960s) when it was no longer profitable, after an epoch that had lasted almost a hundred years. Many remains of the log-driving epoch (Fig. 10.3) can still be seen in the waterways of the area. A 7-kilometre walking trail has been created alongside the River Voxnan as a reminder of the epoch when the river was an important route for transporting timber. Information panels about the log-driving epoch and the natural environment by the river are set up along the trail.



Figure 10.3: Historical remains of the log-driving epoch include built-up banks along the river. The picture shows a particularly substantial stone banking at the Hylströmmen rapids. Photography: Anders Persson/Linda Jonsson



Figure 10.4: Log driving in 1952 at Mödänge in the southern part of the River Voxnan. Photography: Georg Gagnehed, with permission from Ovanåker Local History Society.

The settlement of Forest Finns

The settlement of Forest Finns during the end of the sixteenth century and early seventeenth century has affected the cultural history of the area. Forest Finns were in actual fact Swedes during this period, but their background and culture differed from Swedish tradition.

The Forest Finns brought their own building traditions. A characteristic of the Forest Finns was their smoke cottage with its large stone oven, a so-called smoke oven, placed in the corner of the building. The smoke cottage had no chimney, instead the smoke was led through a wooden flue from the ceiling out through the roof. The big smoke oven stored the heat efficiently and it only needed to be fired up once a day. If the house was constructed correctly, the smoke was not troublesome. Other buildings of the Forest Finns were the smoke sauna, and the drying house that was used to dry swidden rye.

The Forest Finns spoke an east Finnish dialect, which can still be traced in Forest Finnish place names. Many bogs, tarns and hills still have Finnish names. Forest Finnish food, for example porridge made of barley flour and water (*Motti*), is still eaten today. Motti used to be food for the poor, but today it is made for festive occasions such as 'Homecoming events' and 'Forest Finn Evenings'.

The Finn Forest Museum in Skräddrabo (25 km to the south of Alfta) is the only cross-Scandinavian museum with Forest Finnish culture as its theme. The ambition of the Finn Forest Museum is to collect information and material from the Finn Forest regions in both Sweden and Norway. Currently, the museum has an exhibition consisting of 300 objects, and it has an extensive reference library.

The landscape of barns and summer farms

Throughout the course of the centuries, the agriculture of Hälsingland adapted to the climate, the fertility of the soil and the terrain; the whole landscape was used for farming. Hälsingland was more suited for animal husbandry than for growing crops due to a short season for cultivation and a scarcity of fertile soil. A characteristic for the mid-Swedish woodlands (including Hälsingland and Dalarna) is the transhumance practice of summer farms. This is a distinguishing feature of this region and an essential part of its culture. The practice of summer farms was a way for the farmers to maximise possibilities of grazing for the animals of the farm. The history of summer farms can be traced back to the Middle Ages.

Whereas the home farms were located in the villages, which grew up along the river valleys and along waterways, the summer farms were situated far away from the home farm, often in elevated parts of the landscape. Most of the summer, the animals of the farm grazed in the forests of the summer farm, which usually consisted of a cottage with a stove, a shed for the animals (a small barn) and a cellar. As a result of this, the fields of the villages could be used for growing crops and hay. In the summer months, the summer farm was a lively work place. The maids walked long distances with the animals (cows and goats) to get there. Since each summer farm consisted of several buildings and different summer farms were often situated close to each other, this meant that small villages were formed in the forest. Several place names in Voxnadalen indicate that early summer farms gradually transformed into permanent villages.

The milk was processed at the summer farm into less perishable milk products (butter and cheese), which could be stored for the winter when cows and goats stopped milking. Summer farms were the work places of women, who bore the heavy responsibility for the life and health of the animals. Butter that was produced during the summer was an essential part of the economy of the farm. Butter from Hälsingland was considered particularly good and was sold to neighbouring towns and industrial sites, which provided ready money for the household. The traditional system of summer farms was most widespread during the nineteenth century and gradually declined during the twentieth century, when farming was modernised and it became more practical to graze the animals at the home farm.

Nowadays, only a tiny proportion of the old summer farms in the mid-Swedish woodlands are farmed traditionally. However, within the planned biosphere reserve, the best-preserved summer farm environments of the county still remain. Parts of the biosphere reserve are therefore designated as of national interest for heritage environment conservation. Most of these summer farms, with their meadows and cultivated fields, date from a period between the eighteenth century and the beginning of the nineteenth century. Among these summer farms, Våsbo Fäbodar Summer Farm has been designated a cultural heritage reserve (2008), also constituting one of the core areas of the planned biosphere reserve. Distinctive features at Våsbo include well-preserved buildings and well-kept land with a rich flora. The cultural heritage reserve is therefore a worthy representation of how summer farming in Hälsingland would have been at the end of the nineteenth century.

The ancient farm landscape is an important part of the Swedish cultural heritage. Buildings that belonged to the old farming society were numerous and have often become redundant in the modern agriculture of our present day. The multitude of barns were part of the landscape, but these are now disappearing from the farmland, even in Voxnadalen. Unlike southern Sweden where the barns were usually situated close to the rest of the farm buildings, the northern Swedish barns were located in the meadows. When meadows and other fields that were mown were commonly spread over large areas, there was one barn for each hayfield. Hay was stored in the barn until winter and was transported to the farm on a sledge.

The first barns were built of round logs. At the beginning of the twentieth century, it became more common to use sawn timber for building barns. The 'clump barn' (klumplada) is an ancient type of barn mainly occurring in Ovanåker. This type of barn is often small (2)

x 3.5 m), with a low roof and a small door centrally placed on the long side of the building. The large number of barns are an essential part of the scenery; they have a direct connection with the history of the area since they are evidence of the location of old meadows.

Flax and linen

Hälsingland has a long tradition of linen production and was previously one of Sweden's most prominent producers, with the quantitatively largest production. Linen had an important role in the cultural history of the area, which is symbolised by the flax flower, used as an emblem for the Hälsingland County (Fig. 10.5).



Figure 10.5: Flax flower (Linum usi-

tatissimum). Photography: Fia Johannessen

simum) was grown for household use almost all over Sweden. However, there was not enough in some parts of the country. The demand for linen was instead covered by surplus from other areas. Surplus cultivation of flax occurred in Hälsingland as early as in the Middle Ages. There was a considerable upswing in the production as a result of years of peace in the eighteenth century - a favourable period for domestic business generally – this continued during the nineteenth century and on until the Second World War. Growing flax was particularly important during the nineteenth century; cultivation was concentrated to places such as Voxnadalen during this period. The significance of flax cultivation and the linen industry for the area diminished when cotton weaving had its breakthrough in the 1850s.

Use of plant fibres for producing cloth has an ancient history. In historic times, flax (Linum usitatis-

Processing flax was labour intensive work involving several stages. Rivers and streams of the area became important for flax processing even as early as the seventeenth and eighteenth centuries, when water powered flax processing mills could replace several

heavy stages of the work.

Flax and linen were a vital part of the farmers' economy and prosperity. Merchants from coastal towns purchased linen cloth from the farmers. Export records from the ports of Hudiksvall and Söderhamn show that several million aln¹ of linen were exported annually. In addition, the farmers themselves travelled to markets to sell their linen products as well as butter from the summer farm. In this way, the linen production provided ready money for consumption and for paying tax in an economy that still depended on self-subsistence. Linen was also needed at home at the farm; linen was the main textile in use before the introduction of cotton.

There is no contemporary large-scale or economically profitable production of linen in Sweden as a whole. However, the knowledge about growing, processing and refining flax is kept alive in Hälsingland by local enthusiasts and Hälsingland's flax association, Hälsinglands Linförening. The company Växbo Lin, located just outside the planned biosphere reserve, weaves, sews and sells linen products, keeping up the valuable cultural heritage of the area.

¹old length unit, 1 aln = 59.38 cm

Buildings and local characteristics

Building traditions in Hälsingland have undergone a long and interesting development from the Middle Ages until the present day. Medieval times were strongly influenced by the introduction of Christianity; many stone churches were constructed in the region during this period (for example, Alfta Church). Churches represent the most prominent of our medieval monuments.

The art of timber construction has had a consequential cultural impact on the building tradition of the area. Many preserved timber buildings in the provinces of Hälsingland and Dalarna were built in the Middle Ages. These timber buildings are all raised log cabins, in Swedish called *härbre*, which were free-standing small buildings used for storage. Knowledge of dwelling houses from this period is therefore limited. Medieval timber constructions are also preserved in several of the churches.



Figure 10.6: Alfta town centre with typical late nineteenth century buildings. Alfta Church can be seen in the background. Photography: Picture Archive of Ovanåker Municipality.

A usual seventeenth- and eighteenth-century layout of a farm was to place the buildings around four sides of a yard to close it in. A common kind of farmhouse was called a *parstuga* in Swedish, a paired cottage, it had a room on each side, with a hall and a smaller room in the middle. Each building of the farm had its specific function either for dwelling or for various farm purposes.

In the mid-eighteenth century, the farmers in Hälsingland became more affluent, which resulted in a considerable population increase. A marked expansion in the construction of buildings most likely occurred during this period. The last decades of the eighteenth century were, moreover, a period when it became usual to build and decorate buildings for the sole purpose of having festive gatherings. The farms of the Hälsingland farmers were renowned for their size; during this period, the authorities started to criticise the farmers, stating that the buildings were too large – it was considered a waste of timber.

In the nineteenth century a change of ideal occurred in the building tradition. Instead of farms with four buildings surrounding a yard, there was a shift to constructing buildings on three sides of a yard. One main farmhouse was flanked by two detached wings, making the farms look like manor-houses. The buildings were larger and were built with a height of two and sometimes three storeys. Another common feature was to join the farmhouse with the barn via an indoor connection. The grandest examples of this building-style can be found in Voxnadalen. It became popular to paint the outside of the house red; previously, the houses were grey and tarnished by the sun. In the late nineteenth century it became fashionable to paint the farmhouses in pale oil colours. After the commencement of the industrial era, the appearance of houses altered further when mass-produced sawn timber

and other building details meant that the houses could be decorated with fretwork and large verandas. Furthermore, this was the golden age for painted interior decorations (Section 10.6).

Travellers in Hälsingland were often astonished when they saw the elaborately designed farms – but why did the farmers build such big houses, bigger than what they needed for practical purposes? The large farms were sometimes called 'wooden palaces' or 'timber castles', but today they are called *Hälsingegårdar* 'Decorated Farmhouses of Hälsingland'. The tradition of building decorated farmhouses in Hälsingland most likely arose because of several coinciding reasons.

- Tradition The large houses of the Hälsingland farmers were mentioned as early as the seventeenth and eighteenth centuries.
- Easy access to suitable raw material (pine timber) in the nineteenth century an ordinary freehold farm owned approximately 100–500 ha of forest land.
- Trading conditions and economic surplus the proceeds from flax and forestry industries provided ready money for paying workers and the purchase of tiled stoves, bricks/roof tiles, doors and windows. Further, farming was more profitable here than in other regions of northern Sweden (Norrland).
- Surplus labour during certain times of the year in the winter, the farmer himself and his farmhands could saw the timber themselves in the forest.
- Fashion and ambition people were inspired by the new buildings and interior decoration of neighbours and relatives.
- Status Owning a large elaborately decorated farmhouse was an important status symbol.

Currently, seven out of the approximately 1000 large magnificent decorated Hälsingland farmhouses have been listed by UNESCO as a World Heritage Site (2012). Three out of these seven are situated within the planned biosphere reserve (Fact files 4, 5 and 6). Decorated Hälsingland farms are valuable historical testimonies and a unique signum for the cultural history of the area.

The strong and free position of the land-owning farmers was unique in a European perspective. Even so, there was also immense poverty among some groups such as landless people, soldiers and craftspeople. The number of cottages and other simple dwellings, often called *utanvidsbebyggelse* in Hälsingland, increased during the nineteenth century. These buildings stood on non-freehold property and were attached to freehold farms, industrial estates and vicarages. Many of these buildings are still standing and are used as houses to live in.

During the late nineteenth century Alfta and Edsbyn grew into small towns with social classes, including merchants and an upper class. Even now the typical architecture of the merchant houses characterises Alfta and Edsbyn; small wooden palaces, often architect designed, with elements of rococo and classicism (Fig. 10.6).

Compared with the farm villages, the milieu of the industrial estates of the iron mills would have constituted an entirely different world. The iron mills had a substantial influence on economy, supplies of raw materials, building traditions, architecture, geographical mobility and social mobility. Large amounts of slag, a waste product from iron production, were produced by the iron mills. The slag was used as building material; houses were built of slag stones. These characteristic slag stone buildings can be seen in the old industrial estates of Voxnadalen.

Characteristics of Hälsingland farmhouses and decorative painting

The building tradition of Hälsingland differs considerably from the rest of Sweden, but even within Hälsingland there are distinct differences in form, expression and details. Farmers of Hälsingland probably spent more of their economic surplus on their houses than was usual in other parts of the country. Decorative interior painting occurred as early as the sixteenth century, and from the seventeenth century onwards, several travellers' accounts mention the well-built and handsome farms of Hälsingland. Initially, the interior painting (Fig. 10.7) was produced on tapestries, but it became more common to paint the decorations straight on the walls in the early eighteenth century.



Figure 10.7: Wall paintings in a bedchamber in the World Heritage Site farm Pallars in Långhed. Photography: Jakob Dahlström

Homes entirely covered with decorative paintings became common in the beginning of the nineteenth century, although the golden age of decorative interior painting occurred in the mid-nineteenth century, when people in Hälsingland earned additional income from forestry work. Farmers who built and managed Hälsingland farms were often open to new ideas concerning interior decoration and fashion. Many interior decorators came from Dalarna, but a local tradition arose in Ovanåker – 'Ovanåker painting'. Typical features of Ovanåker painting included columns, draperies and urns with flowers. Interior decoration with wall-paper also occurred at an early stage. Wallpaper was a costly but cherished feature of the decoration, often placed side by side with decorative paintings.

The entrance to the house was important, so the farmers of Hälsingland built grand porches to signify status and quality (Fig. 10.8). These magnificent porches have become a unique signum for Hälsingland. Many of the farmhouses in Voxnadalen have porches with a profusion of moulding, dentils and tassels (Classicism).

Decorated Hälsingland farmhouses with their impressive porches, carpentry work and interior painting are a central part of the cultural heritage of the area. The large number of well-preserved decorated interior features in their original position in nineteenth century farmhouses is unique to Hälsingland and Sweden. Due to the exceptional interior painting and building traditions of the decorated Hälsingland farms, these seven farms became a World Heritage Site in the summer of 2012.

The role of religion and Free Churches

The Free Church movement, which started over 150 years ago, is strong in the region of Alfta and Edsbyn in Voxnadalen. Before the twentieth century, Sweden had no freedom of religion;







Figure 10.8: A magnificent porch signified status. Typical mid-nineteenth century porches are shown to the left (Ol-Anders, Alfta) and in the middle (Löka, Långhed). To the right (Pallas, Roteberg) is an example of a porch that was rebuilt at the turn of the century, to become a veranda suited to the ideals of the time. Photography: Fia Johannessen

the church was both a secular and ecclesiastic institution of power. In the middle of the 1800s, there was an outbreak of religious devotion and pietism in Hälsingland, challenging the state church's monopoly of people's faith. The separatists were called 'Erik-Jansarna' after their self-appointed prophet Erik Jansson. This religious revolt was directed towards the state, which still prosecuted people who wanted to pursue their religion freely, even if this was a Christian faith. Alfta was one of the main strongholds of the Erik-Jansarna. As a result of religious persecution, a great number of Erik-Jansarna migrated over the Atlantic to establish the settlement Bishop Hill in Illinois, America. This was the commencement of the extensive emigration from Hälsingland that occurred. Furthermore, it opened the door for the Free Church era.

Food tradition

Historically, the food of the region is mainly based on milk products. In the old days, the farmers only ate butter as a delicacy on festive occasions. Butter made in Hälsingland by the girls at summer farms was celebrated and considered particularly good. A dish with a special place in the food tradition of the region is Hälsingeostkakan (Hälsingland curd cake). The recipe is slightly different depending on where in Hälsingland it is served. Hälsingland curd cake is traditionally eaten as a pudding; it is heated in cream and served warm with whipped cream, fruit syrup, jam or fresh berries. Another common traditional dish is



Figure 10.9: Preparing *kolbulle* (Charcoal burner's thick pancake with pork); it is fried in a hot pan over an open fire or on a barbeque. Photography: Ovanåkers kommun

kolbulle (Charcoal burner's pancake), this is like a thick pancake that is fried in a pan over an open fire, pork is either an ingredient or is served with the Charcoal burner's pancake.

There are several local food producers in the area, who make and sell their own cheese,

Fact file 4: The World Heritage Site Jon-Lars in Långhed

The World Heritage Site farm, Jon-Lars, is situated in the village of Långhed, near Alfta. The main house is one of the largest farmhouses among Hälsingland farms. Moreover, the layout of the spacious farmhouse is unusual; it was constructed as two apartments, one the mirror of the other, with a front door each leading from the same porch, which is one of the largest in Voxnadalen. The living space amounts to 700 square metres, divided into 17 rooms, which together have over 60 windows. In addition to the farmhouse, there



Photography: Jakob Dahlström

are a further 10 outhouses at the farm. The house was built by two brothers after the original farmhouse was destroyed in a fire (1851). The brothers and their wives lived in an apartment each. The two households had one common room, *herrstugan* (the gentleman's room), which was used on festive occasions. Half the building has now been modernised, while the nineteenth century interior of the other half has been preserved. The people who live in the building now are of the same family that built it.

Fact file 5: The World Heritage Site farm Pallars in Långhed



Photography: Annika Röstberg Hagelin

One of Hälsingland's largest farms is the World Heritage Site farm Pallars, which is also situated in the village of Långhed near Alfta. The substantial white farmhouse was built in 1858. It has two and a half storeys and is unusually wide, with space for three windows in a row on the short end of the house. The grandiose impression is further enhanced by the special shape of the roof; it has a

hipped gambrel roof. The farm dates from the time when the building of large farmhouses, so called wooden palaces, was at its peak in Hälsingland. The oral tradition is that the house was built for the wedding of the couple Jonas Nilsson and Brita Olofsdotter. Brita insisted on a house that was as impressive as her own parent's home Sjols in Näsbyn.

honey, Swedish hard bread, jams and/or meat from animals grazed on semi-natural pasture. A few of Voxnadalen's food producers have entered the Swedish championship in the craft of cooking and have been awarded prizes, both gold and silver medals, for their products. For example, Lotta-Boden in Loos were awarded prizes (in 2014, 2015 and 2016) for their cloudberry jam, raspberry jam and spruce-tip preserve. Hard bread baked by Söromsjöss Gårdsbageri (farm bakery) was another winner.

Folk music

Folk music is a strong tradition in the area; even today, it is in a state of continuous development, played by musicians of all ages. The tradition of playing folk music is strongest in Hälsingland and Dalarna. A gathering of folk musicians (*Bingsjöstämman*) is held annually near the southern border of the planned biosphere reserve. Typical for folk music is the large number of musicians; the audience of the music are often amateur musicians themselves. Folk dance is another tradition closely associated with folk music.

Fact file 6: The world Heritage Site farm Fågelsjö Gammelgård, Bortom Åa

The world Heritage Site farm Bortom Åa, also known as Fågelsjö gammelgård is situated in the forest village of Fågelsjö in the border-region between Dalarna and Hälsingland. The farm is one of Sweden's best preserved nineteenth century farmer's homes. For many years, this was the home and workplace of one single family with its roots in Finland. Throughout the centuries, the owners were an affluent family and the



Photography: Jakob Dahlström

farm had a broad economy based on farming, trading and production of rifles in their own gunsmith's workshop. In 1910, a new farmhouse was built, the 'America House'. When the family moved into the America House, the old house, Bortom Åa, was locked and everything was left as it was, making the farm a fascinating time capsule. The history of Bortom Åa is uncommonly well documented through diaries written by the family father, Jonas Olsson. Apart from the old farm, Bortom Åa, and the America House, the farm consists of around ten outhouses, among others, a store house with as many as seven locks. Gammelgården is the type of house that is termed *parhus* in Swedish (a paired house), the one side is the match of the other. It has two storeys with twelve rooms decorated with remarkably well-preserved paintings and nineteenth century wallpaper. The farm is now owned by Ljusdal Municipality and is a museum run by Fågelsjö Local History Society.

Sports

Organised activities in associations, societies and clubs comprise an important and active part of life in Voxnadalen, largely within sports. There are several successful sports clubs with elite players and participants at both national and international level, particularly in orienteering, archery, frisbee and motocross. Bandy (Fig. 10.10) has a central role in the sports tradition in the region of Edsbyn, Bollnäs and Ljusdal. With the attraction of two elite level club teams (Edsbyns IF Bandy and Bollnäs GIF Bandy), thousands of spectators and supporters follow the matches. Sweden's first indoor arena for bandy was built in Edsbyn, popularly spoken of as 'the Bandy Church'

Art

Johan Erik Olsson (1865–1944), also known as Lim-Johan, is one of the most renowned and celebrated naïve artists of our time. Lim-Johan was born and grew up near Edsbyn. His art was not known during his lifetime; it was found by chance when his home was cleaned out



Figure 10.10: Bandy. Photography: Christer Asentorp

after he had passed away. A few of his works of art were burnt, as they were considered worthless. Only 28 paintings remain and Lim-Johan's art is now estimated to be worth millions (SEK). A modern artist and author is Erik Olof Wiklund (born 1989 in Alfta). His art and literature are often based on local history and the encounter between history and contemporary conditions.

A tour of art galleries, displaying the art of both amateur artists and professional artists, is arranged annually in the region of Edsbyn and Alfta. There are several active artisans in the area who produce textile crafts, metalwork and pottery. The Viksjöfors ballet (Viksjöfors) arrange dance activities, for instance, an annual dance gathering that attracts people from the whole world. There are also several small museums in the area.

10.7. Specify the number of spoken and written languages (including ethnic, minority and endangered languages) in the biosphere reserve.

The language spoken in the area is mainly various Swedish dialects; these include the dialects *Ovanåkersmål*, *Alftamål*, *Oremål*, *Härjedalska* as well as *Bollnäs-*, *Ljusdals-* and *Färiladialekt*. Among these dialects, it is really only those who speak Oremål who might be described as bilingual. All the dialects have their roots in ancient Nordic language. Just outside the planned biosphere reserve, in Härjedalen Municipality, there is an area with a minority of Sami-speaking people.

Refugees and migrants from other countries bring their languages to the region. Consequently, other languages spoken in the involved municipalities are Tigrinya, Arabic, Somali, Dari and several other languages. Schools provide home-language education for children with a native language other than Swedish, with the purpose of improving their language skills in Swedish as well as in their native language.

11. BIOPHYSICAL CHARACTERISTICS

The landscape of the area is characterised by distant blue mountains, vast forests and peatlands with a covering of pine trees. The River Voxnan runs through the landscape, which is interspersed with a multitude of lakes, and the open countryside alongside the valleys is dotted with decorated farmhouses (*Hälsingegårdar*) and barns. The River Voxnan has its source in the province of Härjedalen and feeds the River Ljusnan down-stream from the community of Bollnäs.

The area is situated in the border zone between the south boreal zone, with its low hills and river valleys, and the mid-boreal zone with undulating mountainous terrain and outcrops of primary rock. The main part of the river valley, Voxnadalen, is located at an elevation above the marine limit (Fact file 3, p. 68). Soils in this area can therefore be characterised as moraine deposit and sediment that was never washed by the sea (Fig. 11.3). Vegetation is dominated by coniferous forests interspersed with deciduous trees. The open farmland is mainly situated on well-sorted soils alongside the River Voxnan, along main waterways and in the glacial valleys. Besides the River Voxnan, the numerous lakes and smaller rivers and streams contribute to the character of the countryside (Fig. 11.1). Within the area, there is 30,000 ha of wetlands, which corresponds to 8% of the total surface. The wetlands are mainly located in the northern and western parts of Voxnadalen. Most of these are poor fens, but because of the bedrock in the surroundings of Los (Section 11.3), extreme rich fens are found in these parts.

11.1. Altitudinal range

11.1.1. Highest elevation above sea level

Highest point: Garpkölen 650 metres above sea level.

11.1.2. Lowest elevation above sea level

Lowest point: Outlet into the River Ljusnan, 51 metres above sea level.

11.1.3. For coastal/marine areas, maximum depth below mean sea level

_

11.2. Climate

Voxnadalen is situated in climate zone Dfc (Köppen climate classification). This means a cold temperate climate with precipitation all times of the year. Precipitation increases in the higher parts of the landscape. The weather is often changeable, with cool summers and less than four months per year with an average temperature of ≥ 10 °C. Cold winters and plenty of snow are characteristic for the area. The vegetation period is estimated to be around 130 – 150 days per year.

The average annual temperature in the region of the catchment area of the River Voxnan during the normal period 1961–1990 was approximately 3 $^{\circ}$ C. The number of sunshine hours

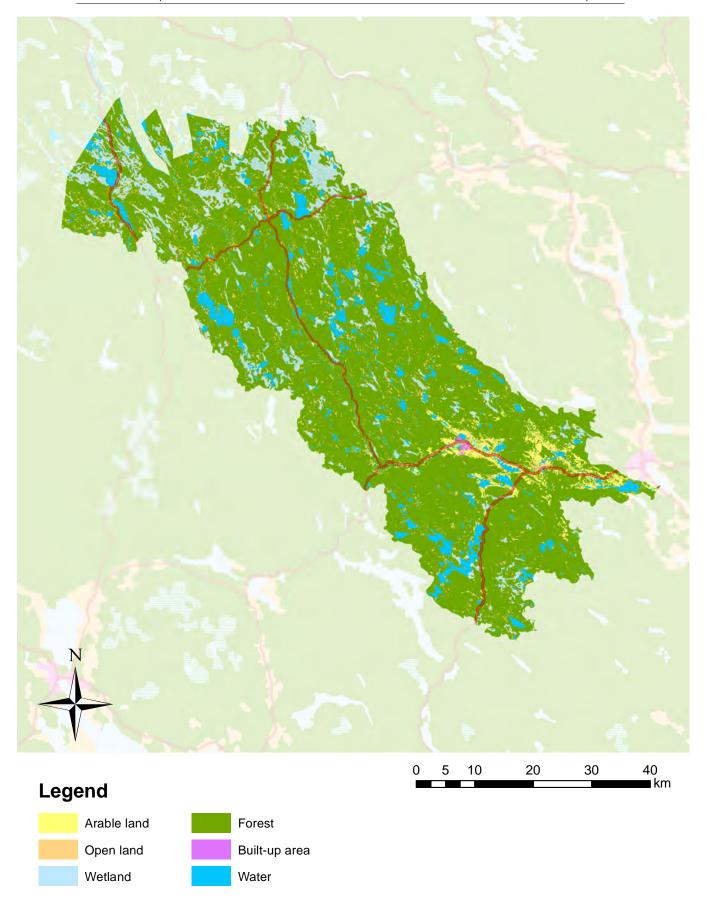


Figure 11.1: Map of land use in the planned biosphere reserve.

is around 1,700 per year and the average annual precipitation is 600–800 mm. Average values specified in Section 11.3.1–11.3.3 are based on data from meteorological stations in Edsbyn A and Hamra A (Table 11.1).

11.2.1. Average temperature of the warmest month

Edsbyn: 15.8 °C (July) Hamra: 14.7 °C (July)

11.2.2. Average temperature of the coldest month

Edsbyn: -6.2 °C (January) Hamra: -5.3 °C (January)

11.2.3. Mean annual precipitation, recorded at an elevation of

Edsbyn: 585 mm, 184 MASL Hamra: 671 mm, 454 MASL

11.2.4. Is there a meteorological station in or near the proposed biosphere reserve? If so, what is its name and location and how long has it been operating?

There are several meteorological stations in the planned biosphere reserve; these are managed by the Swedish Meteorological and Hydrological Institute (SMHI).

Table 11.1: SMHI's meteorological stations in the planned biosphere reserve

Name of	Position	Elevation	WMO-	In use	Meteorological obs.			5.	
station	(lat; lon)	MASL	number	from date	Α	В	C	D	Ε
Edsbyn A	61.3613; 15.7175	184	2-338	1995-09-01*	Χ	15 min	Χ	Χ	
Hamra A	61.6606; 14.9948	454	2-329	1995-12-01*	X	15 min	X		
Fågelsjö A	61.7984; 14.6477	410	-	1961-01-01		24 h			X
Los D	61.7256; 15.1783	406	-	1967-10-01		24 h			X
Lobonäs D	61.5338; 15.3444	220	_	1961-01-01		24 h			X

^{*}These two stations have replaced earlier stations, see Table 11.2. Distance between old and new stations in Edsbyn, 6.5 km; and in Hamra, 100 m.

Legend for meteorological observations:

A: Air temperature

B: Precipitation (in liquid form) every 15 minutes, every 24 hours

C: Precipitation intensity (15 min), wind speed, wind direction, wind in gusts (max/h), relative humidity, air pressure, visibility, current weather. All parameters are measured per hour, except precipitation intensity and wind in gusts.

D: Total cloud cover per hour

E: Type of precipitation, snow depth, both measured per 24 hours

11.3. Geology, geomorphology, soils

The bedrock of the area is dominated by granite and belongs to the category of acid rocks. However, deviations of the bedrock do occur. In the surroundings of Loos, there are occurrences of greenstone and diabase (alkaline rocks). A zone of sedimentary and metamorphic rock extends from the western side of Alfta up towards Los (Fig. 11.2).

 Name of Station
 Position (lat; lon)
 Period of use

 Edsbyn
 61.3784;15.8352
 1941-01-01 - 1996-01-31

 Hamra
 61.6577;14.9943
 1901-02-01 - 1911-01-01, 1973-03-01 - 1995-11-30

 Finsthögst
 61.3161;15.4969
 1893-02-01 - 1954-01-31

Table 11.2: Meteorological stations no longer in use

Voxnadalen is mainly situated above the marine limit (Fact file 4, Fig. 9.1). Traces from the Ice Age of the glacial ice are clearly visible in the landscape, for example in the form of large erratic boulders and eskers (long ridges of glacial sediment). Moraine, consisting of unsorted sediment deposited by the glacial ice, is the dominating type of soil (Fig. 11.3). A zone of glacial sediment extends alongside the major part of the River Voxnan and its tributaries. In the surroundings of the communities of Edsbyn and Alfta, there are also patches of post-glacial deposits of sand and gravel. Smaller areas consisting of organic layers of peat are dispersed like islands in the landscape. The soil of the upper part of the ground is dominated by podsol with a medium to thick leached horizon.

Schist containing graphite and sulphite also occurs in areas of sedimentary rock. Graphite is mined in Kringelgruvan located just to the north of Edsbyn. There are around ten abandoned mines in the area and prospecting for minerals has been conducted at 50–100 sites. Mineral finds encountered at these sites include sulphide minerals (e.g. Cu, Zn, Pb and Co), iron oxides, graphite, uranium and molybdenum. No mining of uranium has been conducted in the area.

Slag heaps are sometimes encountered in the surroundings of the old iron mills. Large quantities of slag, produced as a waste product of iron production, often accumulated in heaps. The vast volumes of slag occurring in the surroundings of the community of Voxnabruk have affected the soil. Today, several kinds of plants that thrive on lime soils (otherwise unusual in the area) can be found at these locations.

11.4. Bioclimatic zone:

Table 11.3: Aridity index resulting from the use of P/ETP *Mean annual precipitation (P)/mean annual potential evapotranspiration (ETP)*

	Average annual	Arid	lity index	Core	Buffer	Transition
Areas	rainfall (mm)	Penman	(UNEP index)	area(s)	zone(s)	area
Hyper-arid	P < 100	< 0,05	< 0,05			
Arid	100–400	0,05–0,28	0,05–0,20			
Semi-arid	400–600	0,28-0,43	0,21–0,50	X	X	X
Dry Subhumid	600–800	0,43–0,60	0,51–0,65	X	X	X
Moist Sumhumid	800–1 200	0,60–0,90	> 0,65			
Per-humid	P > 1 200	> 0,90				

The planned biosphere Rrserve is located within the bioclimatic zone Nordic Taiga.

11.5. Biological characteristics

11.5.1. Forests

REGIONAL

Woodland covers 80-90% of the planned biosphere reserve, most of this is production forest for timber raw material. Pine (*Pinus sylvestris*) is predominant in elevated areas, while

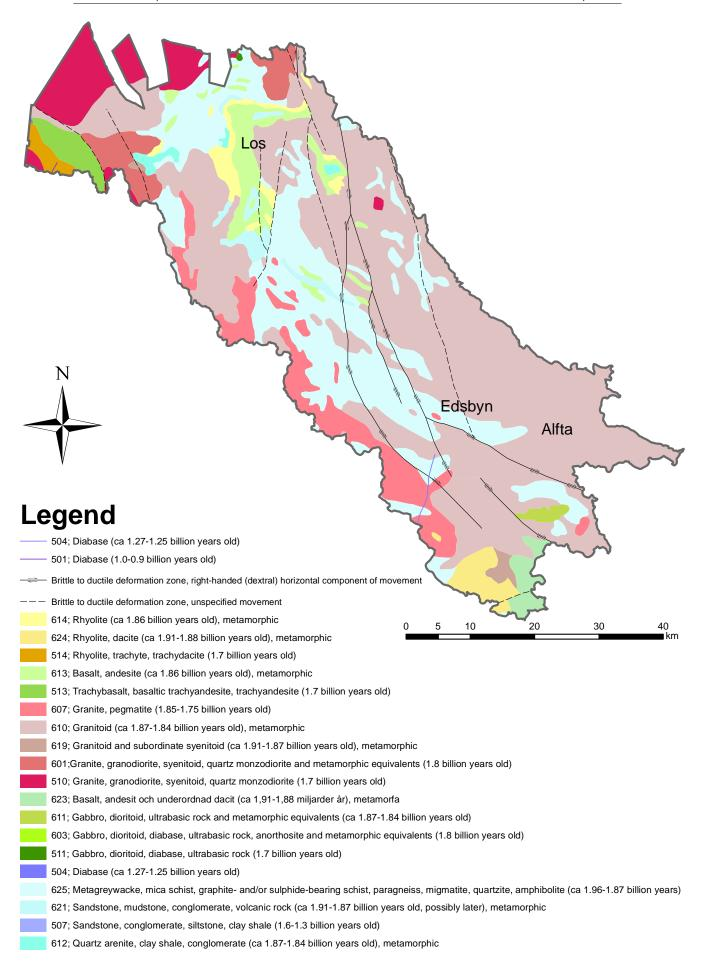


Figure 11.2: Map of bedrock in the planned biosphere reserve.

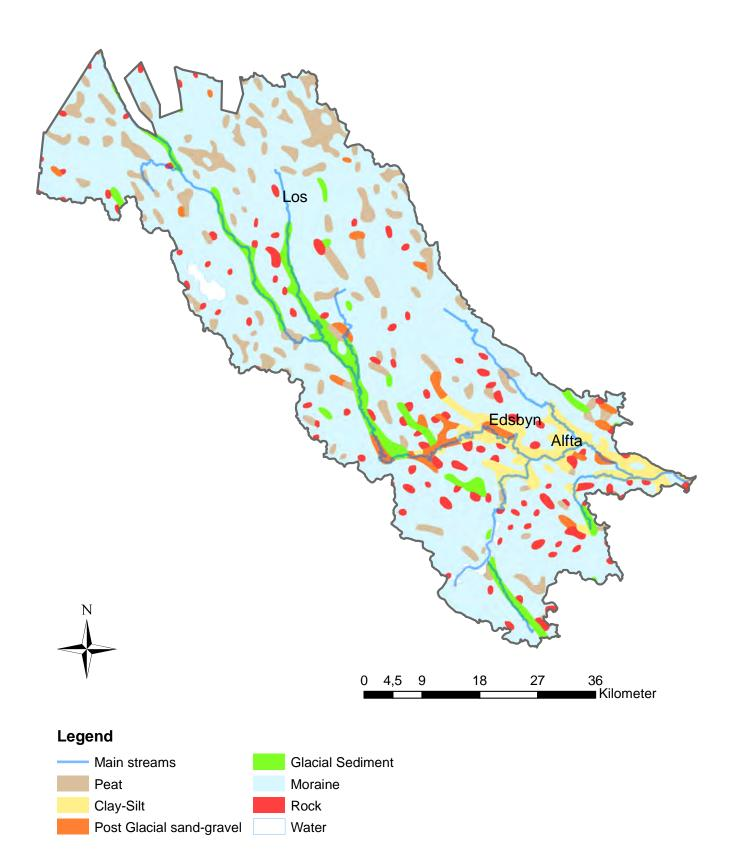


Figure 11.3: Map of soil types in the planned biosphere reserve.



Figure 11.4: TThe forest dominates the countryside in Voxnadalen. Top left: night sky in Hamra National Park Photography: Kent Backeby. Top right: Birch forest in the Sässman area. Photography: Jens Hansen. Bottom left: Coniferous forest near Häsboån Photography: Katarina Eriksson. Bottom right: The forests of Voxnadalen are actively used for cutting timber. Photography: Fia Johannessen.

the proportion of spruce (*Picea abies*) increases along the valley sides. Deciduous trees are common where the character of the forest is more natural, particularly in woods affected by fire in recent times. Forest management has lately favoured a greater extent of deciduous forest, especially birch (*Betula pendula*, *B. pubescens*). Aspen (*Populus tremula*), willow (*Salix caprea*), rowan (*Sorbus aucuparia*) and alder (*Alnus incana*) are other common deciduous trees. Clumps of deciduous trees also commonly occur in proximity to farmland and settlement.

Among the types of nature listed in the EU Habitats Directive the following are found in the planned biosphere reserve: western taiga (p), rich coniferous forests, poor coniferous forest, wooded pasture, swamp woods (p), bog woodland (p), dry heaths with pine forest and alluvial forests (p). The letter (p) signifies priority habitats in the directive.

Several forests in Voxnadalen have characteristics of natural forest. These woods commonly contain coniferous trees that are several hundred years old (\leq 300 years), fire impacted forest and a rich supply of dead wood in the form of both fallen and standing dead trees. The ancient coniferous forest in Hamra National Park (protected since 1909) is one of the very few practically untouched forests in mid-Sweden.

The region also encompasses several old and unexploited deciduous forests and swamp woods. Many of these areas were places where farmers in older times cut peat (Section 12.1). These sites have now instead developed into fens with deciduous trees and swamp woods with high natural values, since the fragmented open surfaces have become overgrown again after the peat cutting days were over.

Characteristic species

All large animals and herbivores that occur in Sweden can be found in the forests of the region; these include the brown bear (*Ursus arctos*), wolf (*Canis lupus*), lynx (*Lynx lynx*),



Figure 11.5: Ghost orchid Epipogium aphyllum. Photography: Stefan Persson

wolverine (*Gulo gulo*), golden eagle (*Aquila chrysaetos*) elk (*Alces alces*) and roe deer (*Capreolus capreolus*).

In forests with characteristics of natural woodland, there are many wood-living insects that are dependent on dead wood in various stages of decomposition and trees scorched by fire. The Eco Park at Grytaberg (Section 7.4) has a particularly interesting insect fauna with over 37 red-listed species. There are also many unusual fungi, mosses and lichens; for example, the fungi *Inonotopsis subiculosa* (extremely rare), *Phellinus pini* and *Carbonicola anthracophila*, as well as lung lichen *Lobaria pulmonaria*, can be found in the area.

Spring pasque flower (*Pulsatilla vernalis*), ghost orchid (*Epipogium aphyllum*, Fig. 11.5) and creeping lady's-tresses (*Goodyera repens*) are examples of characteristic plants. Birds that are common in the coniferous forests of the area are various kinds of grouse (capercaillie *Tetrao urogallus*, black grouse *Lyrurus tetrix*, hazel grouse *Tetrastes bonasia* and willow grouse *Lagopus lagopus*) and owls (great grey owl *Strix nebulosa*, Ural Owl *Strix uralensis*, boreal Owl *Aegolius funereus* and Eurasian Pygmy-owl *Glaucidium passerinum*). Siberian Jay (*Perisoreus infaustus*) and northern goshawk (*Accipiter gentilis*) also occur. Other common birds of prey in the woodlands are sparrowhawk (*Accipiter nisus*), common buzzard (*Buteo buteo*) and honey buzzard (*Pernis apivorus*).

Many waders enjoy the sides of small shallow tarns near wooded wetlands, for instance wood sandpiper (*Tringa glareola*) and green sandpiper (*Tringa ochropus*). Areas where peat used to be cut, which have now developed into fens with deciduous trees and swamp woods, have a very rich fauna of birds. All species of woodpecker occurring in Sweden have been seen here. Several kinds of warblers thrive in these environments too, e.g. garden warbler (*Sylvia borin*), common whitethroat (*Sylvia communis*), lesser whitethroat (*Sylvia curruca*), icterine warbler (*Hippolais icterina*), thrush nightingale (*Luscinia luscinia*) and river warbler (*Locustella fluviatilis*).

Natural processes and human impact

Human impact on the forests of the region dates back to the Iron Age (Section 9.1) and in historical times, the forest has been used intensively for timber raw material. At the end of

the Second World War, forestry was mechanised, which involved changes and intensification of forest use. During the 1950s, an even-aged stand management system came to be the dominant forestry method in Sweden, and still is today.

The even-aged stand management system means that a new generation of trees are planted at the same time in a stand. During growth, the stand is managed through clearance and thinning. Finally, it is all felled and a new stand is planted, after which the cycle is continued. During this period, focus was on economy and growth, which was also reflected in Swedish legislation. The result was that very little consideration was given to the natural environment. Thus, the forest landscape became much more uniform; there was a marked reduction in the amount of dead wood and other structures that create variation in the forest landscape, with reference to both habitats and microclimates. The lack of regard for nature in forestry work that continued for most of the twentieth century has resulted in the loss of habitats for many forest species.

Many of the older forests (more than 120 years old) were felled in the twentieth century. This means a decrease in the occurrence of late successional stages in the forest landscape, causing less favourable conditions for many species that are adapted to late successional stages of the forest. Consideration for natural values in connection with forestry work has increased considerably over the last decades; a better balance between production—and environmental objectives has been achieved (Section 14.1).

During the same period, other natural disturbances such as forest fires and floods have been minimised, which has affected the ecology of the forest. Lightning strikes igniting dead wood and dry moss and lichen on the ground layer have been an important natural process throughout time. Many plant, insect and fungi species are adapted to fire-impacted environments and are dependent on them for their regeneration. The impact of forest fires on the ecosystem, however, has diminished when humans have controlled fires more efficiently. Many fire dependent species are now red-listed.

During the twentieth century, large areas of Swedish woodlands were drained; this was often state funded work and performed as political unemployment measures. The purpose of draining away the water by digging ditches was to increase forest growth. Nowadays, drainage of woodland requires permission from the authorities and therefore only occurs to a limited degree.

However, modern forest management methods, with abundant stands of young forest at a suitable grazing height, have favoured cervids (elk and roe deer). This creates problems when young forests of deciduous trees and pines are damaged due to grazing. When spruce forests are regenerated, planting spruce on land that was traditionally pine forest has therefore been supported. Hunting of cervids, mainly elk, keeps them well below their biological capacity. A condition for such an intensive hunting of cervids is well-functioning cooperation and well-considered management plans for maintaining a qualitative population of game.

The wolf is one of the large predatory animals of the woodlands; it was previously almost extinct in Sweden. The last Swedish wolf was observed in Sarek-Padjelanta in 1976, before a new group of wolves migrated from the Finnish-Russian population at the end of 1970s. Wolves have now re-established themselves in the landscape, but the Swedish wolves risk inbreeding if the population is too severely culled and if there is no new migration. Illegal hunting of wolves and other large predators has occurred in the region.

Deposition of nitrogen air pollution impacts the ecosystem of the forest. In forest land where growth is dependent on the supply of nitrogen, a limited deposition of nitrogen can increase biological production and forest growth. However, too much nitrogenous pollution leads to leaching of excess nitrate out of the soil, polluting ground and surface water. Organisms adapted to conditions where there is a limited amount of nitrogen risk being excluded by organisms favoured by greater access to nitrogen. Nitrogen pollution is an international problem; 85% of the deposition of nitric oxides over Sweden originates from the pollution of other countries.

Current climate changes constitute a global challenge. Climatic alterations in temperature and precipitation affect the biological diversity of forest environments in several ways. For instance, species that are sensitive to dry conditions are limited when summer droughts become more common. Fewer cold winters may mean that some species are pushed northwards in an increasing competition with species more adapted to a southerly climate. Thicker forests due to rapid growth may also affect the composition and number of species in the vegetation of the ground layer and field layer.

A warmer climate in conjunction with a longer vegetation period increases growth in forests, while new challenges arise, which affect forest condition and forest maintenance. There is an increased risk of damage to forests when the climate becomes warmer; more harm may, for example, be expected from insects and grazing animals, and storms may cause greater havoc when the ground is only frozen for shorter periods of time.

11.5.2. Lakes, rivers and streams

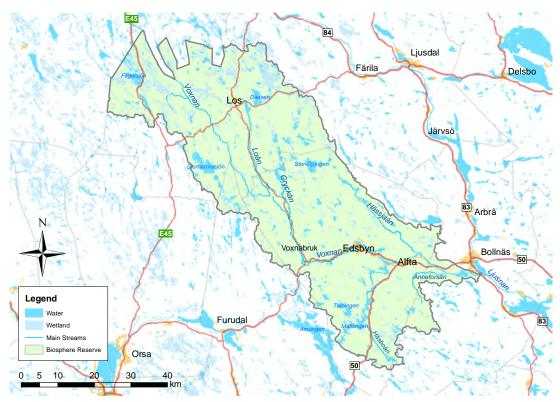


Figure 11.6: Names of the main rivers, streams and lakes.

Within the planned biosphere reserve, there are 700 lakes that are larger than 1 ha. Several of these are nutrient poor forest lakes, although naturally nutrient rich lakes do occur too. Another kind of lake that occurs in the area is defined as oligotrophic to mesotrophic standing waters (*Ävjestrandsjö*). There are ten lakes of a size between 500 and 600 ha in the area, e.g. Lake Mållången and Lake Storhamrasjön. A handful of these lakes are situated within Natura 2000 areas and nature reserves, as well as in the Eco Park at Grytaberg.

In addition to the lakes, there are numerous rivers, streams and brooks (Fig. 11.6). The River Voxnan runs like a vital artery through the entire planned biosphere reserve. Tributaries that feed the Voxnan amount to around 1,000 km, and hundreds of streams and brooks flow into the Voxnan. Many of the watercourses possess high natural values and are located within Natura 2000 sites, nature reserves and in Hamra National Park. Rapids that sometimes become waterfalls are characteristic for many of these rivers and streams. Hylströmmen, which is part of the Voxnan, is considered to be the highest waterfall in south Norrland, with a drop of 23 metres (Fig. 11.7).

Among the habitat types of the EU Habitats Directive occurring in the planned biosphere reserve are nutrient poor forest lakes, nutrient rich lakes and oligotrophic to mesotrophic standing waters.



Figure 11.7: Voxnadalen is a well-watered countryside. Top left: Hylströmmen. Photography: Kent Backeby. Top right: Black-throated diver (*Gavia arctica*) has a characteristic call and is common in the area. Photography: Björn Olander. Bottom left: The Sässman area. Photography: Olle Berglund. Bottom right: The stream Häsboån runs through a forested landscape. Photography: Ovanåker Municipality picture archive

Characteristic species

REGIONAL

Several rare species live in the rivers and streams of the region, e.g. the freshwater pearl mussel (Margaritifera margaritifera), European eel (Anguilla anguilla) and noble crayfish (Astacus astacus). Typical fish species for the area, which are also popular for fishing, include brown trout (Salmo trutta), Arctic charr (Salvelinus alpinus), grayling (Thymallus thymallus), perch (Perca fluviatilis) and northern pike (Esox Lucius). Alongside the River Voxnan and its tributaries, signs of the work of beavers (Castor fiber) can be seen in the form of gnawed and felled trees and beaver dams. Stable populations of otter (Lutra lutra) occur in the area, e.g. by the side of Hylströmmen rapids.

Birdlife around rivers and streams is rich. The white throated dipper (*Cinclus cinclus*) is a characteristic bird that nests beside the running water of rapids and waterfalls. When hunting for food, it runs along the bottom of the stream. The red throated diver (*Gavia stellata*) is another typical bird often seen in forest lakes in the region.

Several rare plants can be found in the shoreside vegetation, e.g. marsh clubmoss (*Ly-copodiella inundata*), pillwort (*Pilularia globulifera*) and (*Persicaria foliosa*).

Natural processes and human impact

Gradual increasing vegetation of lakes and wetlands is a natural process. This can be seen in the accumulation of peat in many places in Voxnadalen. Throughout history, humans have

had an impact on the lakes, rivers, streams and brooks of the region (Section 9.1).

Clearance that was carried out in the River Voxnan, and in several of the tributaries, during the log driving epoch has considerably affected the morphology, hydrology and ecology of the waterways. The transformation of a naturally varied river or stream to become a transport route for timber meant that it was straightened, protruding stones were removed and shallows and forks were blocked.

As a result of this intervention, the speed of the water flow increased, causing fine sediment and gravel to be gradually washed away. Consequently, natural river floors for the mating of fish like salmon (*S. salar*) and trout (*S. trutta*) disappeared. When boulders and stones were removed, places used by the fish for resting and protection also vanished. Further, the interventions reduced the interaction between the water and the shore zone, which affected the growth of shoreside vegetation and the composition of species. In addition, when the structure of the river bed became more homogeneous and the water flow increased, organic material (e.g. fallen leaves) no longer stayed in place in the streaming water. Many small animals that are dependent on organic material have therefore been at a disadvantage, which eventually through the interconnected food web has affected the amount of fish in the water.

The Voxnan and several of the lakes are regulated and affected by hydroelectric power stations, which has resulted in great impact on the ecology of the ecosystems. Regulating dams constitute barriers for the biological dispersal of plants and animals, and the changing water levels affect the plant and animal life of shore zones negatively. Nutrients are accumulated in the sediment of the dam, causing diminishing nutrient supplies in downstream watercourses. The power stations act as barriers for the migration of several kinds of fish and other freshwater organisms. Several kinds of fish are at risk of perishing in the turbines of the power station.

Steep sandy eroded riverbanks afford the landscape a special character. The erosion of these steep sandy riverbanks was previously a common and natural process along the River Voxnan. Due to regulation for hydroelectric power and clearance of log-driving routes, this process has been severely reduced. Natural and periodical floods along the sides of rivers and streams have also become much less because of regulations for hydroelectric power.

Pollution from traffic and shipping, along with industries and forestry work has caused acidification (from sulphur dioxide, nitric oxide and ammonia) of lakes and watercourses. Accelerating acidification has a negative impact on plant and animal life in rivers, streams and brooks. Organisms such as molluscs, mussels and crustaceans are particularly sensitive in this respect. Most of the pollution that is deposited over Sweden is brought here by the wind from other countries and from international shipping. Some of the lakes are still vulnerable to acidification or have become acidified and have a weak buffering capacity. Acidification has, however, become less and the lakes of the region are in much better condition, not needing any specific liming operation.

In the community of Voxna, downstream in the River Voxnan, the lakes are partially affected by the leaching of nutrients from agriculture. A number of watercourses and lakes in the more densely populated parts of the catchment area display less satisfactory status concerning phosphorus and nitrogen values. The problem of eutrophication can be seen in the depletion of oxygen in the bottom of lakes, poor transparency and a high content of chlorophyll. Apart from this, no greater problems of eutrophication occur in the region.

Increasing accumulation of loose organic material in many lakes and watercourses has been noted in Sweden, Northern Europe and North America over the past two decades. A larger extent of leaching of organic material from soils has caused increased colouring (brownification) of many bodies of water. According to estimates of the degree of colouring in the River Voxnan, this has increased since measurements started in the beginning of the 1960s. A higher content of loose organic material in the water may, for example, cause problems for the quality of drinking water. Underlying causes can partially be connected



Figure 11.8: Many of the wetlands of the area have high botanical values and/or valuable bird localities. Top left: Hamra National Park. Photography: Johnny Eng. To the right: Night sky over Hamra National Park. Photography: Stefan Persson. Bottom left: Marsh clubmoss *Lycopodiella inundata*. Photography: Stefan Persson.

with climate changes. Nevertheless, a range of factors are probably at work here.

11.5.3. Wetlands

REGIONAL

The wetlands of the region amount to 35 000 ha in the form of peatlands, fens and swamp woods. Types of nature in the planned biosphere reserve that are specified in the EU Habitats Directive (p, priority) are transitional (open) mires and fens, springs and spring fens, rich fens and aapa mires (p). The largest wetland complexes are located to the north-east and north-west of Los and to the south of Edsbyn. Most of these are poor fens with an associated flora consisting of few species. In the surroundings of Los and to the north of Edsbyn, however, there are rich fens and extremely rich fens with a flora much richer in species. Several of the peatlands of the area are included in nature reserves or Natura 2000 sites. There is also a large peatland area in Hamra National Park.

Characteristic species

Several of the wetlands of the planned biosphere reserve are locations of botanical interest. The lime soils of the extremely rich fens have favoured a typical flora of rare plants that thrive on lime soils, such as various sedges (capitate Sedge *Carex capitata* and fibrous tussock-sedge *Carex appropinquata*), orchids (fragrant orchid *Gymnadenia conopsea*, narrow-leaved marsh-orchid *Dactylorhiza traunsteineri* and early marsh-orchid *Dactylorhiza incarnata*) and clubmosses (*Lycopodiaceae* Fig. 11.8).

Many of these wetland areas are also well-known localities for birds; one such area is the Sässman area (Natura 2000, Fig 7.1), situated near the community of Edsbyn. Common birds in the Sässman area include various kinds of wild ducks (Teal *Anas crecca*, wigeon

Anas penelope and shoveler Anas clypeata), waders (wood sandpiper Tringa glareola, greenshank Tringa nebularia, common snipe Gallinago gallinago and lapwing Vanellus vanellus), birds that like shoreside meadows (yellow wagtail Motacilla flava and meadow pipit Anthus pratensis), warblers (river warbler Locustella fluviatilis, grasshopper warbler Locustella naevia and reed bunting Emberiza schoeniclus) and owls (short-eared Owl Asio flammeus and long-eared owl Asio otus).

On old and partially waterlogged fields near wooded fens and swamp woods, such birds as corncrake (*Crex crex*), whinchat (*Saxicola rubetra*), northern wheatear (*Oenanthe oenanthe*) and European goldfinch (*Carduelis carduelis*) can be seen. Marsh harrier (*Circus aeruginosus*), hobby (*Falco subbuteo*) and kestrel (*Falco tinnunculus*) can be seen hunting in the area.

Natural processes and human impact

In historical times, the wetlands of the area were impacted by humans when they were drained. Authorisation is now necessary for new drainage, which is now only performed to a limited degree. In Hamra National Park, the work of filling in old ditches and dams is now carried out instead.

Traditionally, wetlands have been mowed for harvesting fodder. Peat was commonly cut from peatlands; it was dried and used in barns as bedding for the animals. The used peat was then thrown on the manure heap and used to fertilise the fields.

11.5.4. Grasslands

LOCAL

Grasslands in the form of semi-natural pasture and hay meadows are very rich in species. Many of the species are adapted to continual management of the land, through either grazing or mowing. Apart from indicating long continuity of grazing and mowing, the presence of species favoured by this kind of long-term land-use implies that the land has not been subject to fertilising or other measures to promote production (e.g. seeding of forage plants). Good light conditions and soils that are deficient in nutrients have created favourable conditions for a rich herbaceous flora. The rich vegetation has in turn favoured a prolific insect and butterfly life, which ultimately benefits birdlife.

Nature types occurring in the planned biosphere reserve that are included in the EU species and habitat directive are siliceous grasslands, molinia (fen) meadows, tall herb fringe communities and hay meadows. Among these, hay meadows are the most biodiverse. Along the lower parts of the River Voxnan, there are a large number of freshwater shore-side meadows that are regularly flooded, these areas are often environments extremely rich in species.

Characteristic species

Species that are indicative of maintained land, where fertilisers have not been used, are characteristic for semi-natural pasture and hayfields. Examples that can be found within the planned biosphere reserve are alpine bistort (*Bistorta vivipara*), greater bur-marigold (*Bidens radiata*), meadow rue (*Thalictrum simplex*), needle spike-rush (*Eleocharis acicularis*), bittervetch (*Lathyrus linifolius*) and field gentian (*Gentianella campestris*).

Fungi found in the area indicating unfertilised managed land include dark purple earth tongue (*Microglossum atropurpureum*) and honey waxcap (*Hygrocybe reidii*). Typical species among insects in the grassland of the area include various kinds of caddis flies (such as spotted caddis fly *Semblis phalaenoides*), butterflies (ex. brimstone *Gonepteryx rhamni*, speckled wood *Pararge aegeria*, red admiral *Vanessa atalanta*, panthea moth *Panthea coenobita*, forester *Adscita statices* and red-necked footman *Atolmis rubricollis*) along with long-horned beetles (Cerambycidae).



Figure 11.9: Grassland that is maintained through grazing or mowing is often rich in plant and animal life. Top left: Semi-natural pasture in the Sässman area that is kept open by cattle. Photography: Jens Hansen. Top right: Nowadays horses are important for keeping the grasslands open. Photography: Fia Johannessen. Bottom left: Sheep on semi-natural pasture land. Photography: Fia Johannessen. Bottom right: Mountain cattle grazing the fields of a summer farm. Photography: Jens Hansen.

Common birds of the open grazed or mowed cultural landscape of the river valley of Voxnan are skylark (*Alauda arvensis*), whinchat (*Saxicola rubetra*), northern wheatear (*Oenanthe oenanthe*), reed bunting (*Emberiza schoeniclus*), ortolan bunting (*Emberiza hortulana*) and hen harrier (*Circus cyaneus*).

Natural processes and human impact

The biodiversity of grasslands has been favoured by conditions resulting from thousands of years of continuous management and use for grazing and haymaking. However, if the land-use ceases, the open landscape gradually becomes overgrown and the forest grows in just a few decades. Thus, the biodiversity of plants, insects and birds, dependent on an open and well-kept landscape, is diminished. Today, hay meadows, which are among the most biodiverse grasslands, are few and small. Discontinuation of management of farmland, combined with changed and more intensive land use, has undermined the conditions for many species that are favoured by well-managed grassland. This is a trend that occurs in Voxnadalen and in Sweden generally.

11.5.5. Farmlands

REGIONAL

In the planned biosphere reserve there is a large area of contiguous farmland in the south-eastern parts of Voxnadalen, particularly in the surroundings of the two largest communities, Edsbyn and Alfta (Fig. 11.1). Farmland that is incorporated in parts of the landscape otherwise dominated by forest occurs but to a lesser extent. The farmed landscape is varied

and has been created through the interaction of humans and grazing animals over several thousands of years.



Figure 11.10: The farmland of Voxnadalen is mainly located in the south-eastern parts of the area near the communities of Edsbyn and Alfta. Top left: The multitude of barns is an important part of the cultural heritage of the farmland. Top right: A farmland walk. Bottom left: Mowing hay for fodder. Bottom right: The Sässman area consists of a mosaic of cultivated fields and wetlands. Photography: Jens Hansen.

Characteristic species

Crops grown in the area are oats, barley and wheat for cereal production; for forage production meadow fescue, timothy and red clover are grown. There is hardly any characteristic flora of weeds any longer, due to efficient cleansing of seeds and application of herbicides. Cattle are kept for their milk and meat products, while sheep supply meat and fleece products. Today, the proportion of horses kept for leisure purposes is on a steady increase; grazing horses have become more and more significant for the conservation of the open cultural landscape.

Natural processes and human impact

Agricultural transformations, in progress since the post-World War II era, have had consequences for the appearance of the landscape. Many small-holdings have had to be discontinued and are replaced by large farm units and specialised farming enterprises. One reason for this is that the terms that are set for prices generate a low income for the produce. In Gävleborg County, abandonment of farmland commenced in the middle of the twentieth century. As a result of the abandonment of farmland, the previously farmed landscape has become overgrown to a certain degree. Moreover, forests have been planted on some of the old farmland.

The mosaic landscape essential for many species has been severely diminished and replaced by large areas of the same type of land, with sharper borders between the different



Figure 11.11: Edsbyn and Alfta are the two largest communities of the planned biosphere reserve. Top left: Edsbyn town centre. Top right: Alfta town centre. Bottom left: Öjeparken in Edsbyn. Bottom right: Sports and Folk Park, Forsparken, in Alfta. Photography: Ovanåker Municipality Picture Archive.

types of land. Old solitary trees, non-arable outcrops and trees that bear fruit, nuts or berries occurring in the rest of the farmed landscape are therefore extremely valuable biotopes for butterflies, birds, bats and medium sized mammals.

Drainage of fields, application of chemical fertilisers and seeding of selectively bred crops also affect the conditions for biodiversity. Farmers of the area have used varying amounts of herbicides, which may affect biodiversity in a negative way.

Land that was previously farmland is now developed for housing. Around 5% of the old farmland has disappeared as a result of the expansion of built-up areas in Gävleborg County during the period between 1998 and 2010. Maintaining existing farmland is vital, in order to meet an increased demand for locally produced food as well as to uphold Sweden's self-sufficiency.

11.5.6. Communities

LOCAL

Communities are dominated by buildings, roads and other hard surfaces as well as planted green spaces. Built-up areas within the planned biosphere reserve encompass industries that have a long history, such as saw mills. More modern industries have mainly been established in the surroundings of the two largest communities Edsbyn and Alfta. Green areas such as parks, churchyards, private gardens and outdoor recreation areas near communities are pleasurable for the inhabitants and constitute valuable habitats for many plants and animals. However, the general maintenance of these areas determines which species that are favoured or not.

Characteristic species

Deciduous trees are common in green areas and gardens in the communities, mainly maple (Acer platanoides), birch (Betula pendula) and rowan (Sorbus aucuparia). Common toadflax (Linaria vulgaris), lupin (Lupinus polyphyllys, invasive species), rosebay willowherb (Chamerion angustifolium) and tansy (Tanacetum vulgare) are typical plants that have spread alongside railway lines and roads.

The hedgehog (*Erinaceus europaeus*) and the squirrel (*Sciurus vulgaris*) are part of the fauna of densely populated areas. In the summer months, the characteristic call of swifts (*Apus apus*) can be heard over the roof-tops, along with the beautiful song of the blackbird (*Turdus merula*) and the willow warbler (*Phylloscopus trochilus*). Other common birds in built-up areas are barn swallow (*Hirundo rustica*), house martin (*Delichon urbicum*) and house sparrow (*Passer domesticus*).

Natural processes and human impact

Floods are the most outstanding and significant natural processes that affect communities of the region along the River Voxnan. The Swedish Civil Contingencies Agency (*Myndigheten för samhällsskydd och beredskap, MSB*) has named Edsbyn as one of 18 communities in Sweden with the highest risk for floods. Climatic changes entail an increased risk for floods and sudden downfalls of rain.

When the log-driving routes were cleared along the River Voxnan during the log-driving epoch (Section 9.1), this increased the tendency of flooding in the communities. It is natural when the water rises for an unexploited river or stream to overflow its banks and expand into shore-side forests, wetlands and natural high-water diversions of the watercourse. A river that is permitted to flow into these buffer zones, all along its course, can thus distribute and mitigate the strong energy involved in the increased flow in an effective way. Rivers and streams impacted by log driving have lost much of this natural buffer capacity, which increases the risk for floods downstream.

12. ECOSYSTEM SERVICES

12.1. If possible, identify the ecosystem services provided by each ecosystem of the biosphere reserve and the beneficiaries of these services.

Ecosystem services are the products and services provided by nature's various ecosystems that contribute to our well-being. In accordance with the Millennium Ecosystem Assessment framework (MEA) and the Economics of Ecosystems and Biodiversity initiative (TEEB), ecosystem services are divided into four categories:

- 1. **Supporting services** the naturally-occurring processes and states that are fundamental to the other three ecosystem services (e.g. biogeochemical cycles, soil formation, photosynthesis in plants, biodiversity, ecological relationships and ecosystem stability).
- Regulating services the benefits obtained from the regulation of natural processes (e.g. the reduction of run-off and water flow through absorption by vegetation, pollination by insects and mycorrhizal recirculation of the earth's nutrients).
- Provisioning services the various products obtained from the ecosystems (e.g. forest products, mushrooms and berries, game meat and drinking water from surface and ground water sources)
- 4. **Cultural services** the intangible benefits obtained from the ecosystems (e.g. physical and mental health, recreation, and spiritual and aesthetic experiences of the natural environment). In the section below, we describe the ecosystem services generated by the various ecosystems in the proposed biosphere reserve. The descriptions do not reflect a comprehensive analysis of ecosystem services as no such analysis has yet been carried out.

12.1.1. Forests

The ecosystem services generated by forests are dependent on the supporting ecosystem services such as soil formation, nutrient cycling, photosynthesis in plants and overall biodiversity. The forests help to regulate climate and the water cycle (regulating ecosystem services) by storing organic carbon in the developing biomass and in the soil profile, and through trees and other vegetation taking up water. Carbon storage in biomass can play an important role in reducing the amount of carbon dioxide (a greenhouse gas) in the atmosphere and thereby limit ongoing climate change (global climate regulation). However, the extent to which a forest functions as a carbon sink (net storage of carbon) or carbon source (net emission of carbon) is dependent on several factors, including the forest's stage of succession and how forestry operations are managed. The use made of forest products is also important in this context; longlasting products (such as timber for construction) has a more beneficial effect on the climate than short-lived products (such as paper).

Another regulating ecosystem service in a forest is the natural, biological control of pests through predation and parasitism. For species that are biological control agents, a forest can be an important habitat for the various stages in their life cycles (e.g. egg-laying locations, habitats for larval stages or overwintering sites for adults).

Fact file 7: Hälsingefuran

Hälsingland pine – a well-known watchword for quality Hälsingland pine is known for its excellent timber quality and is particularly in demand in the furniture and woodworking sectors. It is a slow-growing pine (P. sylvestris) with dense timber and a high proportion of heartwood. These qualities develop as the pine grows and are directly associated with the climate in Hälsingland forests.

A cooler climate and shorter growing season decrease the width of the trees' annual growth rings, resulting in a denser timber. Slowing-growing trees such as Hälsingland pine also contain a higher proportion of latewood. In contrast to earlywood, the wood formed during the summer and early autumn has strong, thick fibres. This produces a hard, high-density timber that is sought after in the furniture and woodworking sectors.

Hälsingland pine also has a high proportion of heartwood. The heartwood is the inner core of the tree trunk; it is dark red in colour and surrounded by lighter sapwood. The core consists of dead wood cells that are no longer active in the tree's water transportation system, which means its moisture content is lower. As the sapwood turns into heartwood, a phenol – pinosylvin – is formed that acts as a natural preservative for the tree and makes it more resistant. As a result, Hälsingland pine is in demand for products that will be exposed to moisture and humidity.

Provisioning ecosystem services from the biosphere reserve's forests include foods, in the form of mushrooms, berries and game meat, and forest products such as timber, biofuels and other raw materials that are processed by local sawmills and woodworking businesses. The wood from the domestic pine (*Pinus sylvestris*) that grows in Hälsingland's forests has several sought-after properties that are directly associated with the climate in Hälsingland (Fact file 7). *Hälsingefura* – Hälsingland pine – has long been a well-known watchword for quality, particularly in the furniture and woodworking sectors.

The innovation of new wood-based products has an important role to play as we develop a society independent of fossil fuels. A substantial portion of the economy in the Gävleborg Region is directly related to the bioeconomy, and the region is felt to have great potential for continued development in this area (see *Region Gävleborgs förutsättningar och möjligheter i en framtida bioekonomi*, NiNa Innovation, 2016; 'Gävleborg Region – conditions and opportunities for a future bioeconomy').

Cultural background is also very important in terms of how people relate to the forests and the natural environment as a whole. For many people newly arrived in our country, forests and the natural environment are seen as 'the unknown' and associated with danger and uncertainty. As the green industries now have significant labour requirements, a variety of ways need to be found to guide new arrivals into the forestry industry, so that they can be seen by employers as a useful resource. In this context, providing opportunities to visit and work in forests will assist with integration.

The cultural ecosystem services, which are used by those resident in the area as well as visitors, include access to a wide variety of outdoor recreational activities such as riding, running, skiing, orienteering, mushroom and berry-picking and hunting. Increasing numbers of tourism companies are setting up in the area and using the forest for activities such as horse-riding, wildlife watching from hides, dog sledding and hunting. Being out in our natural environment contributes to our general feeling of well-being, both physical and mental. Forests are thus an important resource for outdoor recreation and public health, developing the tourism sector and creating a range of partnership opportunities. Forests that are species-rich with a large number of rare species and the remains of cultural sites from times gone by also contribute to the biosphere reserve's natural and cultural heritage.

12.1.2. Lakes and watercourses

The supporting ecosystem services generated by lakes and watercourses include algal photosynthesis and the overall biodiversity of water environments. The regulating ecosystem services generated by lakes and watercourses includes the ability of the ecosystems to regulate and deal with environmental toxins and to filter and purify water by trapping it in sediment and organisms. The primary production of the watercourses helps with climate regulation as atmospheric carbon dioxide is taken up and stored in the biomass of the algae and aquatic plants. Submerged aquatics, trees and riparian vegetation regulate water flow and prevent erosion as plant roots bind sediment and stabilise layers of soil.

Historically, the main provisioning ecosystem services provided by the area's watercourses have been their function as reservoirs for households, agriculture and industry. These days, however, most of the water supply to industry and agriculture and for drinking comes from ground water reservoirs. The lakes and watercourses in the area also provide the local population and visitors with fish for household consumption. There is no commercial fishing within the proposed biosphere reserve.

Local people and visitors to the area utilise the watercourses' cultural ecosystem services in various ways including for canoeing, boat trips, swimming, bird-watching, recreational fishing and waterside nature walks. Several local tourism companies use the River Voxnan and other watercourses for activities such as beaver safaris, canoe trips and guided fishing excursions.

The overall diversity of species and the remains of various cultural sites both in and around the lakes and watercourses contribute to the natural and cultural heritage of the area.

12.1.3. Wetlands

The supporting ecosystem services generated by wetlands are similar to those outlined in respect of lakes and watercourses. The overall biodiversity of the wetlands is rich, and these environments are often very valuable breeding and resting sites for birds and/or home to rare plants. Wetlands generate regulating ecosystem services in the form of water purification and climate control, and also have a very important ability to store water. This ability helps to reduce sudden high water flows and thus also reduces the risk of flooding and erosion (Section 11.5).

Residents and visitors can pick cloudberries (*Rubus chamaemorus*) from the peatlands in the area (provisioning ecosystem service). In earlier times, wetlands also generated provisioning ecosystem services for the farmers in the area. Peat from the peatlands was used as litter in barns, while some of the vegetation was cut for animal fodder.

Wetlands make a major contribution to cultural ecosystem services as they are often popular recreational areas. Several of these areas have long been recognised by ornithologists and are popular for bird-watching. Amongst these are the Sässman area around Edsbyn and the Freluga, Edstuga and Rönnäs areas near Bollnäs.

From an international perspective, in having a degree of human impact that is low in global terms, the area's wetlands are unique, and are thus also valuable representatives of the area's natural and cultural heritage.

12.1.4. Grasslands

The supporting and regulating ecosystem services generated by grasslands (semi-natural pasture, hay meadows and shore grasslands) are mostly the same as those outlined for other ecosystems.

As with wetlands, the shore grasslands generate regulating ecosystem services in the form of water purification and regulation of water flow. The area experiences repeated flooding, and the shore grasslands absorb the water due to their ability to store water. At the same

time, nutrients are taken up by the vegetation, lessening the leakage of nutrients to nearby watercourses.

The semi-natural pasture and hay meadows are not ploughed, and so store more carbon in the soil than fields that *are* ploughed. These lands have therefore been recognised as significant in terms of the climate. The species-rich flora of grasslands provides good conditions for a variety of pollinating insects, which are important for the supply of locally-grown crops and foods from the area.

The semi-natural pastureland, including the shore grasslands bordering the Voxnan that are intermittently partially flooded, provides the area with good grazing land (provisioning ecosystem services) for meat production. There is now only limited haymaking on these lands.

Many people find the open cultural landscape aesthetically appealing, and the grasslands are usually easily accessible to both residents and visitors. This landscape thus generates excellent opportunities for recreation and outdoor activities (cultural ecosystem services). Rich in birdlife, the shore grasslands are well-known, popular bird-watching locations.

The natural pastureland and the hay meadows are part of the traditional, open farmed landscape resulting from the interaction of people and grazing livestock. Because of this, the grasslands are an important aspect of our cultural heritage that contribute both to the local identity of the landscape and also to a sense of place.

12.1.5. Farmland

The supporting ecosystem services (e.g. photosynthesis and soil formation) and regulating ecosystem services (e.g. insect pollination and biological pest control) generated in the farmed landscape are important for local food production.

Important provisioning ecosystem services generated by the cultivated land include animal feed from grassland, grain and protein crops, food from cereal production, fruit and berry cultivation and meat production (cattle and sheep). Cheese is made from goat's milk and cow's milk in several places nearby and is often sold in unstaffed 'cheese kiosks' adjoining farms.

Many people find the open farmed landscape aesthetically appealing. Walking, hunting and riding are just a few examples of popular recreational activities (cultural ecosystem services) taking place in areas adjoining this agricultural landscape.

12.1.6. Communities

Forested areas close to built-up areas, shared green spaces and private gardens in the densely-populated areas generate several ecosystem services. Depending on the varieties, flower planting in parks and gardens can create conditions enabling pollinating insects to spread through the area. The large numbers of deciduous trees in the built-up areas are important habitats for birds and insects, and they also purify the air by absorbing particles and regulate the climate by providing shade and taking up carbon dioxide. Vegetation close to built-up areas also helps to regulate and purify water as trees and other ground cover absorb water while areas without hard man-made surfaces allow water to inflitrate the soil. This means there is less need to drain off surface water.

The growing of fruit and vegetables in private gardens provides locally-produced food (provisioning ecosystem services), while shared green spaces and private gardens contribute towards cultural ecosystem services. There are popular outdoor recreation areas adjoining several of the built-up areas, with marked trails, wind shelters and barbecue areas. The trails are used for a range of outdoor activities, including walking, running, skiing, orienteering, horse-riding and motocross.

12.2. Specify whether indicators of ecosystem services are used to evaluate the three functions (conservation, development and logistic) of biosphere reserves. If yes, which ones and give details.

We have not produced a comprehensive analysis of the indicators to be used to evaluate the conservation, development and logistic functions of the proposed biosphere reserve as part of our candidacy. However, there are a number of possible, locally-applicable indicators that can be used for the above purposes, which may be included in the development plan currently being produced (Section 17.4).

- Regulating ecosystem services degree of soil erosion; frequency and extent of flooding in areas close to built-up areas; water quality; and number of pollinating insects.
- Provisioning ecosystem services water quality and access to water; access to locally-produced food; rate of woodland growth; status of fish and game populations; number of companies associated with the area's provisioning ecosystem services; and questionnaires targeted at business owners and residents in the area.
- Cultural ecosystem services tourism statistics; number of initiatives promoting outdoor recreation, health etc.; number of participants in events promoting recreation, health, etc.; number of companies and associations etc offering nature-based experiences; and questionnaires and interviews targeted at residents, visitors and business owners in the area.

Section 16.1 includes a description of the agencies and organisations responsible for the regular measuring and monitoring of indicators such as water quality, air quality, climate and water flow in the area.

12.3. Describe biodiversity involved in the provision of ecosystems services in the biosphere reserve (e.g. species or groups of species involved).

The overall biodiversity of the area is essential to the functioning of the ecosystems and their capacity to generate ecosystem services. A high diversity of species helps to create resilience in an ecosystem, i.e. it assists its capacity to manage external pressures in the form of human impact or natural disturbances. The key groups of species that are particularly important for the ecosystem services in the proposed biosphere reserve are given in Tables 12.1 to 12.4.

12.4. Specify whether any ecosystem services assessment has been done for the proposed biosphere reserve. If yes, is this assessment used to develop the management plan?

A comprehensive landscape analysis of the Sässman area (Natura 2000, Section 7.4) has been carried out at the instigation of Ovanåker Municipality. The analysis will be used as a knowledge base to help conserve and develop the different functions and natural and cultural values of the area. This will include enhancing opportunities for bird-watching by making the area more accessible and constructing a new bird observation tower.

A comprehensive survey of the River Voxnan and its tributaries has recently been undertaken (2016–2017). The survey assessed the status of stocks of fish and other aquatic organisms, and mapped migration barriers and sections cleared for log driving. This was partly made possible by a partnership between Bollnäs, Ljusdal and Ovanåker municipalities and will result in new municipal fisheries management plans for the Voxnan and its tributaries.

Several smaller surveys and studies of areas of forest with high natural values have been undertaken as part of our candidacy for biosphere reserve status. Together with the above,

Table 12.1: Supporting ecosystem services and the species and/or species groups that are important for providing them.

Ecosystem services	Species and species groups
Primary production — Transformation of solar energy into organic material through photosynthesis.	Ground vegetation, e.g. plants, grasses and cultivated crops Conifers, e.g. Scots pine (<i>Pinus sylvestris</i>) and Norway spruce (<i>Picea abies</i>) Deciduous trees, e.g. birch (<i>Betula pendula</i> , <i>B. pubescens</i>), aspen (<i>Populus tremula</i>) and rowan (<i>Sorbus aucuparia</i>) Algae and other submerged aquatic vegetation
Biogeochemical cycles	Microorganisms, fungi and soil fauna (e.g. protozoa, insects, worms and arachnids)
Habitats — Species that are important for maintaining habitats for other organisms.	Ground vegetation, e.g. flowering plants in woodland and semi-natural pasture. Grazing livestock, e.g. cattle, sheep and horses. Conifers, e.g. Scots pine (<i>P. sylvestris</i>) and Norway spruce (<i>P. abies</i>) Deciduous trees, e.g. goat willow (<i>Salix caprea</i>), aspen (<i>P. tremula</i>) and birch (<i>B. pendula, B. pubescens</i>) Fish, e.g. brown trout (<i>Salmo trutta</i>) and Atlantic salmon (<i>Salmo salar</i>)
Biodiversity — Includes the range of species for the whole area, including its genetic diversity. However, the table shows only those species groups that are particularly richly represented in the area.	Larger predators Birds Insects Flowering plants Fungi Lichens Fish Bivalve molluscs
Soil formation — Organisms that help to form new soil	Microorganisms, fungi and soil fauna (e.g. protozoa and insects, worms, arachnids and other invertebrates)

Table 12.2: Regulating ecosystem services and the species and/or species groups that are important for providing them.

Ecosystem services	Species and species groups
Regulation and purification of water	Ground vegetation and scrub
 Species that regulate and purify 	Conifers and deciduous trees
water by absorbing water and nutrients	Rushes and reeds
and by regulating water flow.	Peat and mosses
	Freshwater algae and submerged aquatic vegetation
	Freshwater aquatic fauna, e.g. bivalve molluscs
Climate regulation	Ground vegetation and scrub
– Species that contribute to climate	Conifers and deciduous trees
regulation by absorbing carbon dioxide	Algae and other submerged aquatic
for carbon storage in biomass and soil.	vegetation
Purification of air quality	Ground vegetation and scrub
– Speces that purify the air by	Conifers and deciduous trees
absorbing airborne contaminants.	
Pollination and seed dispersal	Wild bees, solitary wasps, bumble bees,
– Species that help to pollinate both	sawflies, dipterans, butterflies and other
commercially-important and	pollinating insects, birds and rodents
naturally-occurring plants and	
organisms that disperse seed.	
Erosion control	Ground vegetation, especially grasses and
– Species that bind sediment through	bushes
root networks.	Conifers and deciduous trees
D. L L.	Submerged aquatic vegetation and bushes
Biological pest management	Predaceous insects, parasites (e.g.
- Species that provide natural control of	ichneumons), birds of prey, predatory animals
pests through predation.	and insectivorous birds.
Storm and wind protection, and	Ground vegetation
protection from waves in rivers and	Bushes, conifers and deciduous trees
lakes.	Submerged aquatic vegetation
 Species that reduce the negative impact of wind and/or waves. 	

Table 12.3: Provisioning ecosystem services and the species and/or species groups that are important for providing them.

Ecosystem services	Important species and species groups
Drinking water - Species groups that are important for water purification as they filter water that then becomes part of the ground water used for drinking water. It might be argued that these species contribute to the regulating service of water purification, but we have chosen to include them additionally under this heading.	Ground vegetation, including different species of grass and bushes Conifers and deciduous trees Algae and submerged aquatic vegetation Aquatic fauna, e.g. bivalve molluscs
Food from the plant kingdom	Crops such as various cereals, root vegetables,
 Species that are grown for commercial purposes or for domestic consumption. 	other vegetables, fruit and berries
Meat and dairy products — Species that are important for the production of meat and dairy products.	Various grasses and plants that are eaten by grazing livestock Cattle, sheep and goats
Food from fish/freshwater organisms that are harvested for commercial purposes or for domestic consumption	Species of fish such as European perch (<i>P. fluviatilis</i>), pike (<i>Esox lucius</i>), grayling (<i>Thymallus thymallus</i>), brown trout (<i>S. trutta</i>), burbot (<i>Lota lota</i>), vendace (<i>Coregonus albula</i>), pike-perch (<i>Sander lucioperca</i>), whitefish (<i>Coregonus maraena</i>), Arctic charr (<i>Salvelinus alpinus</i>) and roach (<i>Rutilus rutilus</i>) Crayfish (European crayfish <i>Astacus astacus</i>)
Animal feed — Species used for animal feed.	Primarily different species of grass and legumes
Manure - Species that directly or indirectly help produce animal manure. Game - Species that are commonly hunted. For domestic consumption or for retail.	Various grasses eaten by grazing livestock Crops grown for animal feed Cattle, sheep, goats and horses Roe deer (Capreolus capreolus), elk (Alces alces), hare (Lepus sp.) and grouse (Tetraoninae sp.)
Wild mushrooms and berries — Edible species that are picked, primarily for domestic consumption	Edible species of mushrooms and berries such as chanterelles (<i>Cantharellus sp.</i>), trumpet chanterelles (<i>Craterellus tubaeformis</i>), ceps (<i>Boletus edulis</i>), bilberry (<i>Vaccinium myrtillus</i>), lingonberry (<i>V. vitis-idaea</i>), cloudberry (<i>Rubus chamaemorus</i>) and raspberry (<i>Rubus idaeus</i>).
Wood — Species used as pulpwood and timber.	Norway spruce (<i>P. abies</i>), Scots pine (<i>P. sylvestris</i>), lodgepole pine (<i>P. contorta</i>), aspen (<i>P. tremula</i>) and birch (<i>B. pendula, B. pubescens</i>)
Biofuels (firewood, woodchip) – Species used as fuel, either for commercial purposes or for domestic use.	Norway spruce (<i>P. abies</i>), Scots pine (<i>P. sylvestris</i>), Lodgepole pine (<i>P. contorta</i>), aspen (<i>P. tremula</i>) and birch (<i>B. pendula, B. pubescens</i>)

Table 12.4: Cultural ecosystem services and the species and/or species groups that are important for providing them.

Ecosystem services	Important species and species groups
Outdoor recreation and tourism — Species that contribute to outdoor recreational experiences such as bird-watching, hunting and fishing. This includes species that also contribute to local tourism by attracting visitors.	For this service, the area's overall biodiversity is important in itself. Species groups of specific importance include the following: Birds such as geese, waders and birds of prey that attract bird-watchers and tourists. Fish popular for recreational fishing such as pike (E. lucius), European perch (P. fluviatilis), grayling (T. thymallus), brown trout (S. trutta) and Arctic charr (Salvelinus alpinus). European otters (Lutra lutra), European beavers (Castor fiber), gray wolves (Canis lupus), brown bears (Ursus arctos) and Eurasian lynx (Lynx lynx). Vegetation generally, rare and endangered species specifically.
Mental/physical health — Species that help to enhance people's physical and/or mental health.	Big and small game. For this service, the area's overall biodiversity is important in itself. Green spaces generally have a positive effect on both physical and mental health, particular in urban areas where greenery in parks and gardens have an important role to play.
Cultural and natural heritage — Species that are important for the area's cultural and/or natural heritage.	For this service, the area's overall biodiversity is important in itself. However, several red-listed species are seen as particularly important for the cultural and natural heritage of the area. These include plant, insect and bird species that benefit from traditional management.
Sense of place - Species that contribute to an enhanced sense of place in the area.	The area's overall biodiversity is important for this service, as are the general character and landscape of the area. The open man-made landscape of the river valley, the wetlands and the extensive forests are distinctive characteristics of the region.
Aesthetics and inspiration — Species that are aesthetically appealing and help provide inspiration for cultural practitioners and others.	The area's overall biodiversity is important for this service, as are the open cultural landscape in the river valleys, watercourses and wetlands, and the extensive forests.
Expertise/teaching — Species that are used or feature in teaching and/or help to maintain expertise in ecology.	The area's overall biodiversity is especially important for this service. The most common animals and plants (e.g. types of tree) are important in the general teaching of science in compulsory schooling. Other more specific species groups are flora, fauna, predators, birds, fish and insects that benefit from traditional management.

they provide an important knowledge base to support the production of municipal management plans and the specific development plan to be produced for the biosphere reserve (Section 17.4).

13. MAIN OBJECTIVES FOR THE BIOSPHERE RESERVE'S DESIGNATION

13.1. Describe the main objectives of the proposed biosphere reserve, integrating the three functions (conservation, development and logistic), presented below (sections 14 to 16), including components of biological and cultural diversity. Please specify the indirect pressures and/or organizational issues.

Overall vision

The overall vision for the proposed biosphere reserve is **Voxnadalen** – a significant part of the world. We will achieve this vision through the considerate conservation and use of the reserve's unique natural and cultural heritage assets, for the benefit of both people and the natural environment.

The three functions

The proposed biosphere reserve will contribute to the three chief functions of conservation (Section 14), development (Section 15) and logistic support (Section 16) that have been laid down for all biosphere reserves through the Seville Strategy and UNESCO's Statutory Framework of the World Network of Biosphere Reserves.

- Conserve Voxnadalen's unique habitats, ecosystems and cultural heritage, and where possible reinstate natural and cultural heritage assets that have been lost
- **Develop** the community in Voxnadalen in a way that is socio-culturally and ecologically sustainable, so that the area is seen as an attractive place in which to live and work
- Support research, demonstration projects and learning in sustainable community development by working in partnership with higher education institutions and linking more research to the area

Indirect factors that can affect achievement of the proposed biosphere reserve's objectives include global environmental challenges, such as climate change and air pollution, and national/global changes in the economy and political circumstances.

Organisational challenges may also affect how well the proposed biosphere reserve's objectives are fulfilled. Persuading stakeholders with different perspectives to work together is a challenge in itself. Success requires good coordination and a long-term approach that engenders mutual trust. A Biosphere Coordination Office with at least one Coordinator will help to achieve long-term continuity for this work.

Maintaining a constant interest and involvement in factual matters is a major challenge, particularly if dependent on a small number of enthusiasts; this can create vulnerability in an organisation. To ensure that the proposed biosphere reserve's organisational structure is not dependent solely on the commitment of one individual enthusiast, the entity with legal responsibility will be a municipality (Section 17.1.8).

13.2. Describe the sustainable development objectives of the biosphere reserve.

Voxnadalen Biosphere Reserve as a forum for collaboration – for and by local stakeholders

The UN has stated that in order to implement the 2030 Agenda and the Sustainable Development Goals (SDGs), different sectors and players need to work together by sharing knowledge, expertise and resources (SDG 17; Partnerships for the goals). This can break down silo mentalities that create barriers between different sectors while stimulating collaboration – both geographical and administrative – across non-traditional borders. In this context, biosphere reserves have an important role to play in bringing different sectors and players together.

The Swedish government aspires to be at the forefront of the implementation of the 2030 Agenda both nationally and internationally. Experience from Sweden's five existing biosphere reserves suggests that the reserves are well suited to functioning as core strategic areas to learn from, support and invest in when implementing the 2030 Agenda in Sweden (Sveriges Biosfärområden – arenor för implementering av Agenda 2030/ Swedish Biosphere Reserves as arenas for implementing the 2030 Agenda, Schultz, L and Heinrup, M, 2017).

The main objective of the proposed Voxnadalen Biosphere Reserve is to act as a neutral, inclusive and dynamic forum for collaboration, for the benefit of residents and local and regional stakeholders. The biosphere reserve will work on issues that the municipalities have no power over, lack the muscle to deal with or are unable to resolve themselves for some other reason, and issues that the voluntary sector are very keen to work on but have no resources for. We will achieve collaboration by taking an integrated approach that incorporates all three aspects of sustainable development — the environmental, the social and the economic — into the process.

General objectives and input into the Global Strategy of the Man and Biosphere Programme

The proposed biosphere reserve has established several general objectives to enable it to contribute to the three functions of conservation, development and logistic support (Section 13.1). These are based on the Lima Action Plan (LAP) for UNESCO's Man and the Biosphere Programme. The objectives are SMART, i.e. specific, measurable, agreed, realistic and time-bound (Table 13.1).

Table 13.1: General impact objectives for Voxnadalen Biosphere Reserve.

	General objectives (up to 2025 ¹)	Performance indicators	Actions (as per Lima Action Plan, LAP)
1	Voxnadalen Biosphere Reserve is a model reserve for sustainable development through its active contribution to environmental agreements at the global (the 2030 Agenda), national (Sweden's national system of environmental objectives) and local (regional and local environmental objectives) level.	Number of initiatives/activities that contribute to global, national and local environmental agreements and that are implemented, communicated and disseminated.	LAP A1.1, A1.2

	General objectives	Performance indicators	Actions
2	Voxnadalen Biosphere Reserve contributes examples of good practice in sustainable community development practice to the World Network of Biosphere Reserves.	Number of examples of good practice identified and communicated via the World Network of Biosphere Reserves; number of participants from Voxnadalen at EuroMAB, NordMAB and other network gatherings.	LAP A4.4
3	Voxnadalen Biosphere Reserve instigates cross-sector collaboration at the local, regional and national level to promote biodiversity and cultural heritage and for the benefit of local people.	Number of joint projects that combine conservation and development.	LAP A1.3
4	Voxnadalen Biosphere Reserve tests ecosystem-based measures with the aim of alleviating the effects of climate change.	Number of projects relating to climate change undertaken in Voxnadalen.	LAP A1.4
5	Voxnadalen Biosphere Reserve helps to identify, manage and disseminate knowledge about ecosystem services and to promote their long-term functionality and benefit to local people.	Number of projects relating to ecosystem services undertaken in Voxnadalen.	LAP A7.1
6	Voxnadalen Biosphere Reserve acts as a bridge between the research and education taking place in higher education institutions and practical application by the area's stakeholders. Establishing partnerships with higher education institutions connects research and education with Voxnadalen and the outcomes lead to skills development for the reserve's stakeholders.	Number of joint projects between higher education institutions and Voxnadalen Biosphere Reserve that provide new knowledge; number of developmental measures emanating from research; number of activities in/for/about the biosphere reserve; number of educational programmes/courses and number of attendees.	LAP A4.1, A4.2, A4.5
7	Voxnadalen Biosphere Reserve is seen as a neutral, inclusive and natural partner by private and voluntary sector stakeholders in Voxnadalen, who contribute to the biosphere reserve's activities and help to fulfill its objectives.	Number of collaborative projects between the private/voluntary sectors and the biosphere reserve; number of companies etc that align themselves with the biosphere reserve and its values; number of companies that take part in educational programmes.	LAP C5.1, C6.1, C6.2
8	Voxnadalen Biosphere Reserve is based on inclusive and open processes in terms of its organisation, the production of its development plan and its activities.	Local participation from a broad range of backgrounds on Voxnadalen Biosphere Reserve's Board and Focus Area Groups; number of attendees at Voxnadalen Biosphere Reserve's annual open meeting; number of attendees from a broad range of backgrounds at specific activities; number of trained Biosphere Ambassadors.	LAP A2.3

	General objectives	Performance indicators	Actions
9	Voxnadalen Biosphere Reserve's Coordinator, other staff and players in the biosphere reserve take part in educational and other activities to enhance their skills and in regional and thematic network gatherings as part of the World Network of Biosphere Reserves.	Number of participants/number of participating organisations.	LAP B1.1, B1.2, B2.1
10	Voxnadalen Biosphere Reserve instigates and is involved in transboundary cooperation with other biosphere reserves ('twinning').	Number of ongoing or completed twinning arrangements.	LAP B6.1
11	Voxnadalen Biosphere Reserve takes part in activities organised by Biosphere Programme Sweden and Sweden's biosphere reserves and in EuroMAB and NordMAB networking gatherings.	Number of participants.	B2.1
12	Voxnadalen Biosphere Reserve enables local businesspeople and entrepreneurs to take part in study visits and networking gatherings at other biosphere reserves, both national and international.	Number of businesspeople and entrepreneurs from Voxnadalen who take part.	C6.1, C6.2
13	Voxnadalen Biosphere Reserve is a nationally known brand for the area, and is used to promote products and services that are in line with the values of the biosphere reserve and national guidelines.	Number of products and services that are promoted using the biosphere reserve's brand and values.	C7.2
14	Voxnadalen Biosphere Reserve makes documents, data, performance reports and other reports available on its website.	Digital access via the internet to documents, data and other material.	LAP D1.1
15	Voxnadalen Biosphere Reserve has a communications strategy and communicates in a way that is readily comprehensible.	Number of visitors to the biosphere reserve's website; number of documents downloaded; number of followers and shares on Facebook and Instagram; number of mentions in the media.	LAP D2.2
16	The Voxnadalen Biosphere Reserve organisation has long-term, stable core funding and generates additional income through external project funding and collaboration with external funders who can help achieve the biosphere reserve's objectives.	Annual operational plan with secured core funding is agreed and put into practice; number of partnerships with potential funders; number of project funds applied to and success rate; proportion of the organisation's activity funded through external partnerships and projects.	LAP A5.1, A5.2, C3.1, C3.2

Gene	eral objectives	Performance indicators	Actions
17 Voxno creat entre throu	eral objectives adalen Biosphere Reserve es new opportunities for local preneurs and businesspeople igh education, incentives and c procurement.	Number of companies that align themselves with the biosphere reserve and its values; number of companies that take part in educational programmes; number of mechanisms established to connect businesspeople to the biosphere reserve; number of new companies; number of local companies with public	LAP C6.1, C6.2
		procurement contracts.	

Three focus areas that guide the work

During the candidacy process for biosphere reserve status, we have developed three focus areas to guide our work. The focus areas are based on the natural and cultural features of the area and represent the areas where Voxnadalen is well placed to provide the World Network of Biosphere Reserves with examples of good practice. The three focus areas are 'Forest as a sustainable resource', 'Living water' and 'An open, living landscape'.

Overarching visions for each focus area have been devised by the Steering Group formed as part of the biosphere reserve candidacy process (Section 13.3). As several of the visions for the three focus areas overlap, there are also several possible synergies between them. Specific, measurable, agreed, realistic and time-bound (i.e. SMART) objectives will be devised for each of the three focus areas and will form part of the Voxnadalen Biosphere Reserve development plan (Section 17.4).

In addition to contributing to the implementation of the 2030 Agenda, the activities undertaken as part of each focus area will also help achieve Sweden's national environmental objectives (page 128) and local environmental objectives (Annex III)

Sweden's national environmental objectives consist of an overall generational goal, 16 environmental quality objectives and 28 milestone targets. The regional and local environmental objectives are an adaptation of the national environmental objectives to local circumstances. Several of the national environmental objectives overlap with the objectives of the 2030 Agenda.

Forest as a sustainable resource

The Sustainable Development Goals, SDGs: SDG 8 Decent work and economic growth, SDG 13 Climate action, and SDG 15 Life on land.

The Swedish national environmental objectives: 1 Reduced Climate Impact, 12 Sustainable Forests, and 16 A Rich Diversity of Plant and Animal Life.

The Voxnadalen landscape is dominated by forest. Forest can be used for many purposes, from recreation, nature tourism and education to large-scale forestry and industrial purposes. There is a long tradition in the area of using the ecosystem services generated by the forest, and this has been, and remains, very important for the economy and development of the area. The forest is a resource we can use to help in the transition to a society that is not dependent on fossil fuels and a biobased economy. However, conflicting objectives and interests present many challenges — conflicts arise between the use of the forest and conservation objectives relating to the forest's biodiversity, cultural heritage and social values. The overarching visions for the 'Forest as a sustainable resource' focus area are:

 Help ensure that the use and processing of the forest's natural resources is ecologically, socially and financially sustainable. This relates in particular to the forestry sector's


UN GLOBAL GOALS FOR SUSTAINABLE DEVELOPMENT, THE 2030 AGENDA





































SWEDEN'S NATIONAL ENVIRONMENTAL OBJECTIVES

Sweden's environmental objectives consist of an overall generational goal, 16 environmental quality objectives and 28 milestone targets.

Generation Goal

"The overall goal of Swedish environmental policy is to hand over to the next generation a society in which the

major environmental

problems in Sweden have been solved, without increasing environmental and health problems outside Sweden's borders.."



1. Reduced



Climate Impact



2. Clean Air



3. Natural **Acidification Only**



4. A Non-Toxic Environment



5. A Protective Ozone Layer



6. A Safe Radiation Environment



7. Zero Eutrophication



8. Flourishing **Coastal Lakes** and Streams



9. Good-Quality Groundwater



10. A Balanced Marine Environment, Flourishing Coastal Areas and Archipelagos



11. Thriving Wetlands



12. Sustainable **Forests**



13. A Varied Agricultural Landscape



14. A Magnificent Mountain Landscape



15. A Good Built Environment



16. A Rich **Diversity of Plant** and Animal Life

Illustration: Tobias Flygar

adaptation to climate change and reduced climate impact, concern for the environment and reduced forest damage, greater variation in methods of land use and enhanced public amenity value

- Safeguard and develop the skills and traditions of the forest owners in the area and the pride they take in the forest, forestry and production of high-quality forest products. Connecting the entrepreneurial spirit and innovativeness of private forest owners and businesspeople in the forestry industry with research from institutions of higher education will promote innovation-driven development that will lead to new products and services based on local timber
- With the biosphere reserve's extensive, easily-accessible forests, quiet areas and cultural values as a starting point, support partnerships between outdoor recreation, public health, integration and learning, sustainable nature and cultural tourism and growth, for the benefit of local people and visitors
- Help to disseminate knowledge of the value of the ecosystem services generated by the forest and to safeguard, raise awareness of and communicate the heritage environments of the forest
- Help to disseminate information about the country's major predators, particularly to people visiting the countryside

Living water

The Sustainable Development Goals, SDGs: SDG 6 Clean water and sanitation, SDG 7 Affordable and clean energy, SDG 8 Decent work and economic growth, SDG 13 Climate action, and SDG 14 Life below water.

The Swedish national environmental objectives: 7 Zero Eutrophication, 8 Flourishing Lakes and Streams, 9 Good-quality Groundwater, 11 Thriving Wetlands, and 16 A Rich Diversity of Plant and Animal Life.

The River Voxnan passes through the proposed biosphere reserve like a vital artery. Along with around 1,000 km of major tributaries, hundreds of small streams and over 700 lakes, it brings a special character to the landscape. Throughout history, the watercourses have been used for log driving and harnessed to provide renewable energy. However, although contributing to the economy and development of the area, our historical use of the watercourses has also degraded the ecological environment of many aquatic species. This has led to a series of conflicting objectives and interests, between the use of the watercourses to generate energy and the conservation of heritage environments (remains of log-driving sites) and objectives relating to the biodiversity, fishery resources and tourism development of the watercourses. The overarching visions for the 'Living water' focus area are:

- Help ensure that use of the area's watercourses, lakes and wetlands is ecologically, socially and financially sustainable. This relates in particular to the biodiversity and ecological status of the watercourses and their water-conserving function
- Support the work of reinstating the ecological environment in watercourses impacted by log driving. Here, the biosphere reserve will pioneer an integrated partnership between nature conservation, heritage environment conservation and tourism, where all aspects of the work are equal
- Support the work of making existing hydropower stations in the Voxnan and its tributaries environmentally compatible

- Work with voluntary associations and business to develop nature tourism and outdoor recreation along and around the Voxnan and the many lakes in the area, and support partnerships between outdoor recreation, public health, integration and learning
- Help to disseminate knowledge of the value of the ecosystem services generated by watercourses and wetlands, and help to safeguard, raise awareness of and communicate the heritage environments of lakes and watercourses

An open, living landscape

The Sustainable Development Goals, SDGs: SDG 2 Zero hunger, SDG 13 Climate action, and SDG 15 Life on land.

The Swedish national environmental objectives: 4 A Non-Toxic Environment, 7 Zero Eutrophication, 13 A Varied Agricultural Landscape, and 16 A Rich Diversity of Plant and Animal Life.

The traditionally-managed semi-natural pastureland and hay meadows have high levels of biodiversity, maintained through the grazing of livestock and land use by farmers. Today, parts of the open, species-rich agricultural landscape are threatened by encroaching vegetation, while other arable land is lost to development. The loss of arable land means fewer options for producing food locally and for farmers to make a living. The summer farming that was previously so common has also influenced the economic, social and cultural development of the area. There is now a danger that these traditional skills will be lost. The overarching visions for the 'Open, living landscape' focus area are:

- Help ensure that use of the open, cultural landscape dependent on traditional management and Voxnadalen's agricultural district is ecologically, socially and financially sustainable. This relates in particular to adaptation to climate change, biodiversity and remains of cultural sites, local food production and the ability of rural areas to thrive
- Safeguard the traditions of summer farming and the use of outfields and associated local expertise in order to conserve and develop the unique natural and cultural heritage of the area and bring it alive
- In working to preserve and develop the area's unique natural and cultural heritage assets, the biosphere reserve will pioneer an integrated partnership between nature conservation, cultural heritage preservation, landowners, farmers, the local food sector and the tourism industry
- With the Decorated Farmhouses of Hälsingland World Heritage Site, well-preserved summer farm sites and other natural and cultural heritage assets in the open landscape as a starting point, support the partnership between outdoor recreation, public health, integration and learning, sustainable nature and cultural tourism and growth
- Help to disseminate knowledge of the value of the ecosystem services generated by the open, cultural and agricultural landscape and help to safeguard, raise awareness of and communicate the cultural heritage aspects of the open, cultural landscape
- Support the work of helping to achieve and maintain a favourable conservation status for Sweden's larger predators (wolves, bears, lynxes, wolverines and golden eagles), while ensuring that there is no tangible negative effect on domestic animal husbandry and taking into account socio-economic issues (in line with the Swedish government's legislative proposal 'A Sustainable Policy on Predators')

Table 13.2: Area and population of municipalities in the proposed biosphere reserve.

	Area	Population	People/km ²
Ovanåker	51,3%	84%	6
Ljusdal	41,5%	5,1%	0,43
Bollnäs	4,6%	10,8%	8,72
Rättvik	2,6%	0,1%	0,21

13.3. Indicate the main stakeholders involved in the management of the biosphere reserve.

Public managers of the biosphere reserve

The proposed biosphere reserve involves four municipalities (Table 13.2, Fig. 6.1). It is these municipalities, in combination with a large number of national and regional authorities, that have primary responsibility for the management of Voxnadalen, for instance in relation to use of land and water (Section 9.3). In addition, the politically-controlled regional councils Region Gävleborg and Region Dalarna are responsible for organising and streamlining regional development work in the area in line with regional development strategies.

Managers of the UNESCO remit

A special board has been set up to manage UNESCO's remit following designation as a biosphere reserve. The Management Board's role is to agree the biosphere reserve's development and operational plans, activities and allocation of funds. The Board has no official managerial rights over the biosphere reserve, but there are several organisations with management responsibility amongst its members. The following are members of the Board for 2018–2019 and are elected for a two-year period:

- Ovanåker Municipality (Ovanåkers kommun), 1 seat, elected politician
- Ljusdal Municipality (Ljusdals kommun), 1 seat, elected politician
- Bollnäs Municipality (Bollnäs kommun), 1 seat, elected politician
- **Region Gävleborg**, 1 seat, officer. Regional, politically-controlled organisation whose responsibilities include regional development
- University of Gävle (Högskolan i Gävle), 1 seat, Department of Biology
- **Dalarna University** (Högskolan Dalarna), 1 seat, Centre for Tourism and Leisure Research (Centrum för Besöksnäringsforskning)
- Mellanskog, 1 seat. Forest owners' association, owned by its members (private forest owners)
- Swedish Association for Hunting and Wildlife Management, Gävleborg, 1 seat. Member organisation focussing on hunting and wildlife issues. Manages aspects of wildlife conservation on behalf of the Swedish government (the Hunting and Wildlife Conservation Commission/Jakt- och Viltvårdsuppdraget)
- Swedish Society for Nature Conservation (Naturskyddsföreningen), Gävleborg, 1 seat. Voluntary sector organisation and the biggest environmental group in Sweden
- Federation of Swedish Farmers (Lantbrukarnas Riksförbund), Gävleborg, 1 seat. Specialinterest organisation and trade association for agricultural, forestry and rural development issues

- Swedish Association of Summer Farmers (Föreningen Sveriges Fäbodbrukare), 1 seat. Voluntary sector body that exists to support summer farming as a business activity
- Swedish Association of Summer Farmers (Föreningen Sveriges Fäbodbrukare), 1 seat. Voluntary sector body that exists to support summer farming as a business activity

Please see Section 17.1.8 for a more detailed description of the organisational structure.

The added value of a biosphere reserve in Voxnadalen

Various sustainable development initiatives are currently being implemented by municipalities (Section 15), various national and regional authorities, private businesses and voluntary sector organisations. Designation as a biosphere reserve would strengthen these initiatives and enable them to shift up a gear, and in addition Voxnadalen will contribute to the *Lima Action Plan* (LAP). During the candidacy process, the added value to be provided by a biosphere reserve in Voxnadalen was identified as follows:

- The body that will be tasked with managing the UNESCO remit that comes with the award of biosphere reserve status will help to avoid sectoralised initiatives and identify common goals for various players. This will create a shared platform for partnership working across non-traditional administrative and geographical boundaries
- Municipalities and other managing authorities are in a minority on the biosphere reserve Board. This means that other stakeholders and local people will have greater, straightforward opportunities to get actively involved in the development of the reserve
- The fact that the biosphere reserve body will be separate from the rest of the municipalities' activity means that the municipalities involved will have greater scope to work with, and prioritise, issues that lie outside the sphere of their core work
- The reserve's logistic support function (Section 16), together with a Biosphere Coordination Office, will create a clear objective, incentives and resources to connect more research, innovation and learning to Voxnadalen
- The biosphere reserve, together with a Biosphere Coordination Office, will create a suitable framework for the pursuit of long-term projects. This will enable it to help provide continuity in a world that is often project based
- Everyone who shares the biosphere reserve's values will have access to a worldwide network where they can share knowledge, good practice and practical experiences and have opportunities to embark on national and international partnerships
- Designation as a biosphere reserve alongside the existing World Heritage Site designation for the Decorated Farmhouses of Hälsingland will establish a brand and create a coherent whole for Voxnadalen, with both awards reinforcing the other and contributing to positive synergies

13.4. What consultation procedure was used for designing the biosphere reserve?

The original idea for a biosphere reserve

For over twenty years, Ovanåker Municipality has run a variety of projects in the fields of nature conservation, heritage environment conservation, building conservation and rural development (Fig. 13.1), and together these have paved the way for the Voxnadalen biosphere reserve initiative.

Between 2002 and 2006, Ovanåker Municipality worked with relevant property owners and Gävleborg County Administrative Board on several initiatives aimed at preserving

summer farm buildings and meadow barns. The projects came to the attention of the programme officers for the government remit held by the Swedish Biodiversity Centre (*Centrum för Biologisk Mångfald, CBM*) at the Swedish University of Agricultural Sciences (*Sveriges Lantbruksuniversitet*). The remit related to aspects of the conservation, enhancement, protection, application and dissemination of traditional expertise, innovation and practices in accordance with the 1992 Convention on Biological Diversity. The ensuing discussions between Ovanåker Municipality, the CBM, the Swedish Environmental Protection Agency and Gävleborg Summer Farm Association (*Gävleborgs Fäbodförening*) led to the idea of establishing a biosphere reserve: a biosphere reserve was seen as a suitable framework for safeguarding long-term work to conserve and develop the municipality's natural and cultural heritage assets. Two separate preliminary studies have been conducted since the idea of a biosphere reserve first arose. Both studies, undertaken in 2006 and 2013 respectively, aimed to investigate the potential for establishing a biosphere reserve in parts of Ovanåker Municipality.

Alongside the second preliminary study (2013), Ovanåker Municipality conducted a detailed landscape analysis of the Sässman area (Section 7.4). The analysis was carried out in partnership with the relevant farmers and landowners and was also important for building support during the preliminary study itself. For example, meetings and field visits were arranged with the relevant players, and guided field visits for members of the public. The biosphere reserve plans and the landscape analysis were presented at two public meetings and to Gävleborg County Administrative Board. At this stage, the proposal was still for the biosphere reserve to incorporate parts of Ovanåker Municipality only.

Following approval from Biosphere Programme Sweden, the official biosphere reserve candidacy process began in 2014. The consultation process that has subsequently been used to work up the application for biosphere reserve status, and which was used in the Biosphere Candidate Voxnadalen project, is summarised below.

Consultation process as part of the Biosphere Candidate Voxnadalen project

The biosphere reserve candidacy project Biosphere Candidate Voxnadalen (*Biosfärkandidat Voxnadalen*, 2014–2019) is being run by Ovanåker Municipality. A Steering Group was set up at the start of the official candidacy process to support and lead the work of preparing an application for biosphere reserve status. Alongside the Steering Group, a Working Group has been tasked with writing the application and raising awareness of the proposed biosphere reserve. The Working Group comprises a Coordinator and other officers from Ovanåker, Ljusdal and Bollnäs municipalities.

Representatives from a broad range of stakeholder organisations

The Steering Group has included representatives from authorities, municipalities and volunteer-run special-interest organisations. The composition of the Steering Group has changed over time reflecting an ongoing process of building support. The following have been part of the Steering Group for the whole or part of the 2014–2017 period:

- Ovanåker Municipality, 7 seats (4 elected politicians, 3 officers)
- Ljusdal Municipality, 2 seats (1 elected politician, 1 officer)
- Bollnäs Municipality, 2 seats (1 elected politician, 1 officer)
- Gävleborg County Administrative Board, 2 seats (1 officer each from nature conservation and cultural heritage sections). Sweden's County Administrative Boards represent the state at county level and manage all the core areas in the proposed biosphere reserve

New fisheries plan with suggested actions. Restoration of watercourses cleared for log driving begun in Kalvsån river, 2017–2019

A preliminary study carried out by Ovanåker Municipality has developed into a cooperative aiming to develop multi-use trails (for walking, horse-riding and snowmobiles), 2016-

The proposed biosphere reserve is extended to cover the whole of the Voxnan river catchment area, and now includes Hamra National Park and the World Heritage Site at Bortom Åa, 2015

Voxnadalen becomes a biosphere reserve candidate, 2014

Second preliminary study for a biosphere reserve *Using without using up|Bruka utan att förbruka*; proposal related to Ovanåker Municipality only, 2013

Seven Hälsingland Farmshouses designated as a World Heritage Site by UNESCO 2012

A detailed landscape analysis of the Sässman area undertaken as a partnership between Ovanåker Municipality and relevant landowners/farmers, 2010–11

Ovanåker Municipality adopts local environmental objectives, 2009

Opening of the Hälsingland Farm Trail, 2008 Promotion of the trail and adjacent cultural landscape, 2009–11

Preliminary study for a biosphere reserve *Ovanåker District including Voxnan river* and Summer Farm Forest/Ovanåkersbygden med Voxnan och Fäbodskogen; proposal related to Ovanåker Municipality only. 2005-06

Building conservation project in several villages of historical value, including Älvkarhed and Vängsbo and the summer farm forest (area of national interest for heritage environment conservation). 2002-06

Survey of buildings and adoption of special area regulations for villages of historical value. 1998-01

Heritage environment conservation projects in the countryside, such as renovation of barns at Hömyren 1997-00

Wide-ranging, grassroots work on Agenda 21, e.g. objectives and strategies adopted 1997, both by the municipality and around thirty companies, associations, schools and local authorities. 1993–98

Fisheries plan adopted 1994 and fish conservation projects delivered in many watercourses 1995–97

Figure 13.1: A range of projects over approximately twenty years have laid the foundations for Ovanåker Municipality's biosphere reserve initiative.

- Region Gävleborg, 1 seat (officer). Regional, politically-controlled organisation whose responsibilities include regional development
- Swedish Forest Agency, 1 seat (officer). National agency responsible for forest and forestry issues
- Federation of Swedish Farmers, Edsbyn, 1 seat. Politically independent specialinterest organisation and trade association for agricultural, forestry and rural development issues
- Mellanskog, 1 seat. Association of forest owners, owned by its members (private forest owners)
- Swedish Society for Nature Conservation, Voxnadalen, 1 seat. Voluntary sector organisation and the biggest environmental organisation in Sweden

The high number of Ovanåker Municipality seats on the Steering Group is due to the fact that the original biosphere reserve proposal included parts of that municipality only. Representatives from Ljusdal and Bollnäs municipalities were a later addition. Rättvik Municipality has not been represented on the Steering Group because in terms of both its geography and population it constitutes only a very small part of the biosphere reserve (Table 13.2). The municipality has instead been involved in the process as part of the work to build support and has demonstrated its approval of the proposed biosphere reserve through its responses to consultations and political decisions.

One element of the work of the Steering Group during the candidacy period has been to propose an organisational structure (Section 17.1.8). In spring 2018, the Steering Group handed over to the initial biosphere reserve Management Board (see description of Board composition in Section 13.3).

Information initiatives targeted at other stakeholders and the general public

candidacy. Their purpose has been to ensure people are informed about the Man and the Biosphere Programme and the plans for a biosphere reserve in Voxnadalen, and to gather the views of different stakeholders and local people. One example is a day in spring 2017 that was targeted at agriculture and forestry stakeholders. A representative (and farmer) from the East Vättern Scarp Landscape Biosphere Reserve (*Biosfärområde Östra Vätterbranterna*) was invited to talk about their experiences of the biosphere reserve. There was also a theme day at Våsbo Fäbodar Summer Farm in autumn 2017 related to the 'Open, living landscape' focus area. The day brought together around 80 people involved in summer farming and the cultivation of outfields, local food production, rural development, nature conservation and the conservation of the cultural landscape.

Host for Biosphere Programme Sweden's annual workshop

At an early stage in the candidacy process (autumn 2015), Ovanåker Municipality hosted Biosphere Programme Sweden's annual workshop. Invitations were issued to the municipalities and local associations in the area and Gävleborg County Administrative Board, and the theme for the day was 'the biosphere reserve as a forum for conflict resolution'.

Two consultation exercises

The application for the proposed biosphere reserve was sent out for comment twice, once in autumn 2016 and again in winter 2017/2018. On both occasions, the application material was sent out to the relevant authorities, municipalities, companies and special-interest organisations and also made available on Ovanåker Municipality's website. The second



Figure 13.2: The start of the first consultation exercise was marked by a day spent in Hamra National Park. The aim was to draw attention to the biosphere reserve candidacy, bring together the relevant players and facilitate open discussion. Attendees included representatives from Biosphere Programme Sweden. Photography: Kent Backeby.

consultation exercise was also advertised through several print media outlets. The comments received from both exercises have been very important for the application revision process.

Face-to-face meetings

During the candidacy period, the Coordinator, the Project Manager and members of the Working Group and Steering Group have visited many different organisations, including higher education institutions and businesses, to discuss responses to the application and/or to discuss options for working in partnership in the biosphere reserve. This helped to broaden the composition of the Steering Group during the candidacy period (e.g. to include the *Mellanskog* organisation) and to bring two universities onto the Board (Section 13.3).

13.5. How will stakeholder involvement in implementing and managing the biosphere reserve be fostered?

To ensure that there is a broad range of participants working on the implementation of the biosphere reserve's objectives (Section 13.2) and production of development plans etc. (Section 17.4), the biosphere reserve Board will comprise a diverse range of stakeholders (Section 13.3). As each member organisation is elected for a two-year period, the current composition of the Board may partially change over time, particularly in terms of voluntary and private sector representatives.

An annual, open meeting will give the general public and other stakeholders the opportunity to put their own suggestions forward regarding the direction of the work or the organisations represented on the Board.

Taking part in Focus Area Groups – which must be dynamic so as to reflect the project work underway at any given time – will enable stakeholders to get involved in the practical

development work.

All five of Sweden's existing biosphere reserves have introduced trained volunteer Biosphere Ambassadors. Voxnadalen plans to learn from their success and do the same (Section 16). Please see Section 17.1.8 for a more detailed description of the organisational structure and how this creates wide-ranging opportunities for involvement and participation in various processes.

13.6. What are the expected main sources of resources (financial, material and human) to implement the objectives of the biosphere reserve and projects within it?

Funding 2018-2019

For the 2018–2019 period, and as part of the Biosphere Candidate Voxnadalen project, core funding for the Biosphere Coordination Office will come from public sources. The following organisations are providing core funding:

- Swedish Environmental Protection Agency (Naturvårdsverket) (state level), SEK 400,000/year
- Region Gävleborg (regional level), SEK 800,000/year
- Ovanåker Municipality, 250,000 SEK/year; Ljusdal Municipality, 100,000 SEK/year; and Bollnäs Municipality, 75,000 SEK/year (local level)
- Total budget, SEK 1,625,000/year The three municipalities also provide staff for the Working Group (Section 17.1.8). As part of the funding from Region Gävleborg, SEK 100,000 has been allocated to each focus area for the organisation of activities in 2018–2019 that will provide additional material for the development plan (Section 17.4).

Funding 2020 and beyond

Core funding for the Biosphere Coordination Office, staffed by at least one Coordinator, will primarily come from public sources. Provided that the area is awarded formal biosphere reserve status, core funding will come from the Swedish Environmental Protection Agency and Ovanåker, Ljusdal and Bollnäs municipalities:

- Swedish Environmental Protection Agency, SEK 400,000/year
- Ovanåker Municipality, SEK 250,000/year
- Ljusdal Municipality, SEK 100,000/year
- Bollnäs Municipality, SEK 75,000/year
- Total budget, SEK 825,000/year

TThe Swedish Environmental Protection Agency has an agreement with the Swedish Agency for Marine and Water Management (*Havs- och Vattenmyndigheten*) to jointly ensure funding for all Swedish biosphere reserves, including candidate reserves, for a five-year period leading up to 2020. Any new decision about funding will require an evaluation. The government's annual spending authorisation for the Swedish Environmental Protection Agency, which sets out how the agency's funds can be allocated, has long stated that the agency may provide financial support to the Swedish biosphere reserves. Support for the reserves is thus sanctioned by the government.

Decisions about continued joint funding from Ovanåker, Ljusdal and Bollnäs have been made by the relevant municipal executive committee or municipal assembly.

To enable the biosphere reserve to run projects outside its core activity, project funding will be applied for from central and regional authorities, funds etc. This activity will mainly be the responsibility of the Biosphere Coordination Office. The Office plans to seek project funding to support at least one post in addition to the Coordinator.

Because Ovanåker Municipality is the entity with legal responsibility for the biosphere reserve organisation (Section 17.1.8), the municipality's various support functions (e.g. staff and financial administration, IT support, premises, transport etc.) and combined skills (staff) will be used and consulted with as part of the day-to-day work. Ovanåker, Ljusdal and Bollnäs municipalities will also provide staff for the Working Group (Section 17.1.8). Encouraging the various players in the area to get involved at a local level is essential for ensuring that the set objectives are fulfilled. By acting as an umbrella for sub-projects, the Biosphere Coordination Office can support stakeholders who want to apply for external funding and run projects that help to achieve the objectives.

14. CONSERVATION FUNCTION

14.1. At the level of landscapes and ecosystems (including soils, water and climate):

14.1.1. Describe and give the location of ecosystems and/or land cover types of the biosphere reserve.

For a more detailed description of types of nature and ecosystems mentioned below, see Section 11.5.

Forests

Voxnadalen is largely covered by coniferous forest with interspersed deciduous trees. Spruce (*P. abies*) and pine (*P. Sylvestris*) are the most common kinds of coniferous trees, while the most common deciduous trees include birch (*B. pendula, B. pubescens*), aspen (*P. tremula*), rowan (*Sorbus aucuparia*) and willow (*Salix caprea*). Most of the woodlands of the area grow on moraine soils. Land with moraine also contains boulders of various sizes; the subsoil is sand and gravel. Forests also grow on sandy areas and along ridges by the sides of rivers, streams and lakes.

Among the types of nature listed in the EU Habitats Directive the following are found in the planned biosphere reserve: western taiga (p), rich coniferous forests, poor coniferous forest, wooded pasture, swamp woods (p), bog woodland (p), dry heaths with pine forest and alluvial forests (p). The letter (p) signifies priority habitats in the Directive.

Lakes, rivers and streams

The River Voxnan runs through the whole of the planned biosphere reserve. Lakes, forest tarns, rivers and streams are dispersed over the entire area. Within the planned biosphere reserve, there are 700 lakes that are larger than 1 ha. Lakes, rivers and streams located at an elevation below the marine limit (Fact file 3) are surrounded by fine-grained sedimentary soils (clay, silt, glacial gravel and glacial sand), to a greater degree than those on an elevation above the marine limit.

Habitat types listed in the EU Habitats Directive occurring in the planned biosphere reserve are nutrient poor forest lakes, nutrient rich lakes and oligotrophic to mesotrophic standing waters (*ävjestrandsjöar*).

Wetlands

Several of the peatlands of the area are extensive and are mainly located in woodlands. The largest complexes of wetlands are located to the north-east and north-west of Loos and to the south of Edsbyn. Old peatlands occur in areas of farmland, but these have often been drained and are farmed. Types of nature in the planned biosphere reserve that are specified in the EU Habitats Directive (p, priority) are transitional (open) mires and fens, springs and spring fens, rich fens and aapa mires (p).

Grassland

Semi-natural pasture and hayfields, which are benefitted by grazing and mowing, belonging to the summer farms of the area are located in woodlands and near rivers, streams and lakes. Other open maintained grassland is mainly situated along the Voxnan, lakes and other rivers and streams occurring on a level below the marine limit.

Nature types occurring in the planned biosphere reserve that are included in the EU Habitats Directive are siliceous grasslands, molinia (fen) meadows, tall herb fringe communities and hay meadows.

Farmland

The major part of the farmland is situated in the south-eastern areas around the communities of Edsbyn and Alfta. In addition, there are smaller areas of cultivation along the western parts of the Voxnan and alongside smaller lakes and streams. Farmland is concentrated in areas below the marine limit where sedimentary soils were deposited by the glacial ice. The open farmland is varied and has been created through the interaction of humans and animals during the course of several thousand years.

Communities

Similar to the farmland of the area, the built-up environments are concentrated to the south-eastern parts, near the communities of Edsbyn and Alfta. Smaller villages and individual farms are dispersed throughout the area, often situated in a border zone between the forest and the open farmed countryside.

14.1.2. Describe the state and trends of the ecosystems and/or land cover types described above and the natural and human drivers of the trends.

For a more detailed description of current conditions and development tendencies in the ecosystems described below, see Section 11.5.

Forests

The forest is and has been an essential economic resource for the region, in historical times (Section 9.1) and until the present day. The largest proportion of the area's woodlands constitutes production forests shaped by humans. During the twentieth century, very little consideration was given to nature in the forestry work. This created a forest landscape that was relatively homogeneous, with a lack of dead wood and other structures that produce a varied landscape at a habitat and micro-climate level. Many old woods (older than 120 years) were felled during this period, resulting in deteriorating conditions for several species adapted to later successional stages of the forest landscape.

Other natural disturbances have diminished during the same period; this has affected the landscape in a negative way. Natural forest fires are a type of natural disturbance that have been particularly important for the forest landscape of the planned biosphere reserve. They marked the landscape in a characteristic way and have largely ceased as a result of efficient fire surveillance.

The above-mentioned changes occurring in the woodlands during the twentieth century, continuing until the environmental adaption of forestry work in the 1990s, have contributed to the loss of habitats of many species. Numerous mosses, lichens, fungi, insects and birds that are dependent on dead wood in various stages of decomposition, and on trees affected by fire, are now rare due to the loss of such features of the forest landscape. Among the species that occur in Swedish woodlands, 2,000 have been identified as red-listed by *ArtDatabanken* (2015) (The Swedish Species Information Centre). The introduction, at the end of the 1990s,

of an environmental certification system (FSC and PEFC) for Swedish forestry work has promoted sustainable forestry work considerably, and a better balance has been achieved between production goals and environmental objectives (Section 14.2.4).

In order to limit grazing damage on spruce and pine saplings caused by large herbivores (roe deer and elk), these are culled to a level far below their biological capacity. This is performed through selective hunting as a result of demands from landowners.

Large areas of woodland were also drained during the twentieth century throughout Sweden; today such drainage only occurs to a limited extent. Other human impacts on the ecosystems of the forest include nitrogen deposition from global air pollution as well as climate changes; both of which are global challenges, not specific only to the planned biosphere reserve.

Lakes, rivers and streams

The ecology of lakes, rivers and streams of the area is impacted by the clearances that were undertaken for log driving (Section 9.3) and by the construction of regulating dams and hydroelectric power stations. The formerly natural flow of the water in the River Voxnan, with rapids and calm water, which created rich and varied habitats for the freshwater fauna, has largely disappeared. Moreover, power stations act as barriers to the migration of fish and other freshwater organisms.

Eutrophication is generally not a significant problem in the catchment area of the River Voxnan; in the south-eastern more densely populated parts of the area, some of the streams and lakes are partially affected by leaching of nutrients from agriculture. A few of the lakes in the area are vulnerable to acidification as a result of global air pollution of acid substances. Acidification has, however, decreased and conditions in many of the lakes in the area have currently improved and no specific liming action is necessary. However, the degree of colouring ('brownification') has increased in the Voxnan since the measurements started in the beginning of the 1960s. Brownification of bodies of water can partially be linked with the prevalent climatic changes.

Wetlands

The wetlands of the area are mainly affected by draining, which has changed their hydrology. New drainage of land must now be authorised and is therefore no longer performed to any great extent. Today, many of the previously open wetlands are becoming overgrown with bushes and trees when they are not maintained through grazing or mowing. Air pollution (deposition of nitrogen) and climatic changes also lead to increasing temperatures and longer periods of vegetation, which accelerate overgrowth of vegetation.

Woodland springs can be damaged or destroyed during the course of forestry work when heavy vehicles are used. In accordance with FSC and PEFC certification, surveys are now conducted of springs and other features worth protecting, before forestry work commences in an area. In the past, peat was also cut in the area, primarily for use on the farm, for example, as bedding for farm animals.

Grassland

Semi-natural pasture and hayfields are characterised by their rich biological diversity with many species favoured by fields that are grazed or mowed. When the fields are no longer maintained, the open cultural landscape becomes overgrown, in Voxnadalen as well as in Sweden generally. This applies chiefly to hayfields, since grazing is today the most common substitute for mowing hay. Among the species that occur in Swedish farmland, around 2,000 have been identified as red-listed by *ArtDatabanken* (2015) (The Swedish Species Information Centre).

In part, this development is caused by the abandonment of farmland and the transition to large-scale farming with changed and more efficient methods. Climatic changes causing increasing temperatures and longer annual vegetation periods also increase vegetation in overgrown fields that were previously open and maintained.

Farmland

As in the case of pasture and hayfields, small cultivated fields in the area are also in danger of becoming overgrown. Low set prices for farm produce lead to rationalisation of size (fewer but larger units) and specialisation of farm businesses. For instance, the production of grass/forage plants for animal fodder has decreased in the area, since a smaller number of cattle are kept.

Further, forests have been planted on some of the farmland, and some farmland has disappeared due to expansion of developed areas. Drainage of fields, application of chemical fertilisers, use of herbicides and seeding of selectively bred crops have also affected conditions for the biodiversity of farmlands.

Communities

The most outstanding and significant natural process along the River Voxnan, affecting communities of the region, is floods. Log-driving routes that were cleared along the Voxnan during the log-driving epoch have contributed to the increased vulnerability of the communities (Edsbyn and Alfta) to flooding (Section 11.5, communities). Climatic changes entail an increased risk for floods. In other respects, there is at the moment a stagnation of development of built-up areas.

14.1.3. What kind of protection regimes (including customary and traditional) exist for the core area(s) and the buffer zone(s)?

Core areas are covered by legislation and specific regulations that apply to the respective protected areas, National Parks, nature reserves, Natura 2000, World Heritage Site and cultural heritage reserve.

The same applies to the buffer zones, which are covered by legislation and specific regulations that apply to areas of national interest for nature conservation, outdoor recreation and heritage environment conservation, the large unexploited area (SOO), in the structure plan of Ovanåker Municipality and the nature conservation agreement (the Eco Park at Grytaberg).

For more detailed description of legislation that covers impact on natural environments and shore zones, as well as specific laws and regulations that apply in the respective zones, see Section 9.3.

14.1.4. Which indicators or data are used to assess the efficiency of the actions/strategy used?

Assessment of efficiency of strategies concerning protected areas is conducted according to guidelines determined by the Swedish Environmental Protection Agency (Naturvårdsverket (rapport 6397 "Uppföljning av skyddade områden i Sverige", 2010). Assessment is based on goal indicators, which are linked to types of nature and/or species in each protected area. These goal indicators are to be assessed in intervals of six to twelve years. The County Administrative Boards are responsible for assessing the efficiency of strategies for protected areas. A list of examples of goal indicators and variables that are used for the assessment of protected areas in Gävleborg County is presented in Table 14.1.

Table 14.1: Goal indicators and variables used by the County Administrative Board of Gävleborg

Type of nature	Goal Indicators/variable
Lakes	 Acreage Regulation of flow based on hydromorphological methods of estimation (<i>Naturvårdsverket</i>, 2007) concerning hydrology Development of buildings, landing stages
Rivers, streams, other watercourses	 Acreage No obstructions of migration routes— low degree of fragmentation/barrier effect, based on hydromorphological methods of estimation (Naturvårdsverket 2007) Occurrence of juvenile freshwater pearl mussel (Margaritifera margaritifera, severely threatened EN)
Grassland	AcreageCanopy cover of trees and bushesNumber of thick and hollow treesOccurrence of typical vascular plantsOccurrence of typical birds
Peatlands	 Acreage Canopy cover of trees and bushes Occurrence of ditches for drainage Coverage degree of water surface Coverage degree of pleurocarp moss, occurrence of typical species and negative indicator species
Forest	 Acreage Distribution of tree species Hydrological Regime. Based on estimation methods of Water Directive Acreage of fire-impacted forest (at regional, district or area level) Harvest of timber or significant impact on land in areas left undisturbed.

14.2. At the level of species and ecosystem diversity:

14.2.1. Identify main groups of species or species of particular interest for the conservation objectives, especially those that are endemic to this biosphere reserve, and provide a brief description of the communities in which they occur.

Within the planned biosphere reserve, 266 nationally red-listed species (*ArtDatabanken* (2015) The Swedish Species Information Centre) and 16 internationally (IUNC) red-listed species have been observed. Among species listed in the EU Birds Directive and the EU Habitats Directive, 97 and 38 species, respectively, have been observed in the area. Several of the species and habitats occurring in the area are included in the Threathened Species and Habitats Programmes (ÅGP), including beetles that live on old dead pine wood, otter (*Lutra Lutra*) and freshwater pearl mussel (*Margaritifera margaritifera*) as well as rich fens. A large number of protected species (44) have also been found in the area, e.g. several kinds of orchids and club mosses. No known species are endemic to the planned biosphere reserve.

A selection is presented below of valuable species/groups of species for each ecosystem that are of particular interest for conservation objectives.

Forests

The planned biosphere reserve is located in a part of Sweden where all the large predators are present (wolf *Canis lupus* VU, bear *Ursus arctos* NT, lynx *Lynx lynx* VU, wolverine *Gulo gulo* VU and golden eagle *Aquila chrysaetos* NT). In this respect, the area is unique among the existing biosphere reserves of Sweden. The wolf was previously almost extinct in Sweden. The last Swedish wolf was observed in Sarek-Padjelanta in 1976, before a new group of wolves migrated from the Finnish-Russian population at the end of 1970s. Wolves have now re-established themselves in the landscape, but the Swedish wolves risk inbreeding if the population is too severely culled and if there is no new migration.

In the natural forests of the area, there are several species of mosses (e.g. pendulous wing-moss Antitrichia curtipendula), lichens (e.g. Hypogymnia Hypogymnia vittata, wolf lichen Letharia vulpina NT, Carbonicola Carbonicola anthracophila NT and lungwort Lobaria pulmonaria NT), fungi (e.g. red ringrot Phellinus pini NT, Perenniporia subacida VU, Amylocystis lapponica VU and coral fungus Artomyces pyxidatus NT), insects (e.g. longhorn beetles Nothorina punctata NT, Tragosoma depsarium NT and Cixidia lapponica) and vascular plants (e.g. creeping lady's tresses Goodyera repens NT, whorled solomon's-seal Polygonatum verticillatum, ghost orchid Epipogium aphyllum NT and Alpine blue-sow-thistle Lactuca alpina). These grow in forests that are characterised by long continuity or by dead wood and trees scorched by fire in various degrees of decomposition.

In some of the deciduous forests, all species of woodpecker that currently occur in Sweden have been found, including the critically endangered white-backed woodpecker (*Dendrocopos leucotos* CR), which has been observed foraging in the area on several occasions (latest 2016).

In addition, species previously not known in the Swedish forest fauna have appeared, these are wild boar (*Sus scrofa*) and red deer (*Cervus elaphus*). Both these species have established themselves in the area and are expected to multiply.

Lakes, rivers and streams

Freshwater species of particular significance for the conservation objectives of the area are European eel (*Anguilla anguilla* CR), freshwater pearl mussel (*Margaritifera margaritifera* EN), noble crayfish (*Astacus astacus* CR) and otter (*Lutra lutra* NT).

A precondition for the freshwater pearl mussel to breed is that there are reproductive populations of trout (*Salmo trutta*) or Atlantic salmon (*Salmo salar*). During the course of its lifecycle, the freshwater pearl mussel passes through a parasitic stage when it attaches itself to the gills of salmon or trout. From a national perspective, salmon and trout have

robust populations of least concern (LC) on the red lists. Nevertheless, the occurrence of local populations is affected by hydroelectric power stations, regulation dams and clearance of log-driving routes.

Wetlands

Several of the wetlands of the area are well-known and rich bird localities, where rare and nationally red-listed species occur, including curlew (*Numenius arquata* NT), lesser spotted woodpecker (*Dendrocopos minor* NT) and ruff (*Calidris pugnax* VU).

A particular kind of biological diversity is associated with rich fens and extremely rich fens in regard to vascular plants, mosses, molluscs, fungi, beetles and butterflies. Several kinds of orchid can be seen in the rich fens of the area, such as the remarkable lady's slipper *Cypripedium calceolus*. Other kinds of plants that occur in the rich fens of the area are e.g. slender green feathermoss (*Hamatocaulis vernicosus* NT), angled paludella moss (*Paludella squarrosa*), baneberry (*Actaea spicata*) and twayblade (*Neottia ovata*). Geyer's whorl snail (*Vertigo geyeri* NT) has also been encountered in the area.

Grassland

Plants, insects and birds that thrive in a maintained landscape kept open by grazing and mowing are of great significance for the conservation objectives of the area. The following species indicate land that has been continually managed over a long period e.g. the plants greater bur-marigold (*Bidens radiata* VU), multifid moonwort (*Botrychium multifidum* NT), spotted orchid (*Dactylorhiza maculata*) and field gentian (*Gentianella campestris* EN) along with the fungi honey waxcap (*Hygrocybe reidii* LC – a signal species), violet coral (*Clavaria zollingeri* VU) and earth tonque (*Geoglossum fallax*).

Many birds that are dependent on meadows, shore-side meadows or well-grazed land occur in the area, these include e.g. curlew (*N. arquata* NT), meadow pipit (*Anthus pratensis* NT), yellow wagtail (*Motacilla flava*) and lapwing (*Vanellus vanellus*). The severely threatened black-tailed godwit (*Limosa limosa* CR) has also been sighted in the area (2013).

The numbers of bees and bumblebees have decreased severely on a global scale over the past decades. Pollinating insects, for example bees, bumblebees, solitary wasps, sawflies and hoverflies are therefore particularly interesting in reference to conservation objectives.

Farmland

Pollinating insects, for example bees, bumblebees, solitary wasps, sawflies and hoverflies are of particular interest in reference to conservation objectives concerning farmland.

The skylark (*Alauda arvensis* NT) is a characteristic bird in a farmed landscape, particularly the open landscape with a high proportion of fields where crops grow. Today, the skylark is threatened by the discontinuation of farms and farmed land and by intensification of agriculture.

Communities

Species that are significant for conservation objectives within built-up areas include birds e.g. the common swift (*Apus apus*, VU), barn swallow (*Hirundo rustica*) and house sparrow (*Passer domesticus*). Swifts nest in close proximity to human settlement (e.g. under pantiles on roofs). They are having difficulties in finding suitable nesting places, as a result of changes in roofing methods. House sparrows have diminished in numbers during the past years due to abandonment of farms. Hedgehogs (*Erinaceus europaeus*) are also highly associated with human settlement and have become fewer in number over the past decades; one reason is that they tend to be run over by traffic, another is pollution.

14.2.2. What are the pressures on key species? In other words: what are the threats (example unsustainable management of forest), their immediate causes (drivers of change like forest change or habitat change), their underlying causes (example overgrazing, fire, pollution), and the main driving forces (example: economic, political, social, external, etc.) and the area(s) concerned?

Pressures on the above-mentioned key species, the causes and driving forces for this have been described in detail in Section 11.5 and are summarised in Section 14.1.2

14.2.3. What kind of measures and indicators are currently used, or planned to be used to assess both species groups and the pressures on them? Who undertakes this work, or will do so in the future?

The Swedish Environmental Protection Agency (*Naturvårdsverket*) and The Swedish Agency for Marine and Water Management (*Havs och Vattenmyndigheten*) are responsible for coordinating the monitoring of environmental matters in Sweden and are the driving force in this work. The national programme for monitoring of the environment is divided into 10 programme zones: the mountain landscape, health related environmental monitoring, farmland, coast and sea, landscape, air, coordination of environmental contaminants, woodland, freshwater, wetlands. County Administrative Boards undertake coordination of environmental monitoring at a regional level. Table 14.2 shows selected examples of goal indicators that are used in the regional monitoring of the environment undertaken by Gävleborg County Administrative Board.

In the work of the National Conservation Programmes for Threatened Species and Habitats (ÅGP), the Swedish Environmental Protection Agency, the Swedish Agency for Marine and Water Management, the County Administrative Boards and other involved parties work in partnership to protect threatened species and their habitats. This work focuses on a selection of species and habitats. The long-term vision is that these species should become robust populations in functioning habitats.

The Swedish Species Information Centre (2015) (*ArtDatabanken*) is a knowledge centre concerned with species and habitats, which is run by the Swedish University for Agricultural Sciences (*Sveriges Lantbruksuniversitet, SLU*). Estimation and analyses are carried out of the situation and condition of biological diversity in Sweden. Every fifth year, the Swedish Species Information Centre presents a national Red List describing the state of Swedish species. The status of species is listed, based on estimations of population size, occurrences and distribution. Red-listing is an important tool for use in the national work of nature conservation and planning. The Swedish Species Information Centre also runs a project that collects information from the public about various species, e.g. through the citizen-science project of Species Observation. In addition, The Swedish Species Information Centre is a source of knowledge and an expert authority on questions relating to protection of species.

Municipalities play an important part in the work of determining the state of species and their habitats, and the threats they are exposed to. This is conducted through surveys of natural values of forests and land, along with mapping of biotopes in rivers and streams (Section 14.2.4).

The Swedish Forest Agency surveys and maps key biotopes, i.e. woodlands with high natural values and considerable significance for threatened and red-listed species. Forestry companies carry out surveys and mapping of natural values on their own grounds.

Since 1938, the Swedish Association for Hunting and Wildlife Management (*Svenska Jägareförbundet*) has been assigned the task of monitoring the development of species that are permissible to hunt, ranging from a national level to the local level. People who are engaged in associations (for example bird clubs and nature conservation societies) and others also contribute valuable information at a local level about the environment and the state of species.

Table 14.2: Environmental monitoring. RMÖ (*Regional miljöövervakning*) = Regional Environmental Monitoring, ÅGP (*åtgärdsprogram för hotade arter och naturtyper*) National Conservation Programmes for Threatened Species and Habitats.

Habitat/ Group of Habitats/Species	Environmental Monitoring Programme or equivalent	Goal Indicator	Comment
Peatlands	Peatland bird survey-RMÖ	Characteristic birds	Special Protection Area
Forest	Forest-RMÖ	Characteristic species, dead wood, etc.	
Freshwater pearl mussel (<i>M.</i> <i>margaritifera</i>)	Intensive/extensive monitoring-RMÖ	Number, reproducing population	
Horned powder-post beetles (Stephanopachys sp.)	ÅGP	Occurrence after burning	
European otter (<i>L. lutra</i>)	Otter-RMÖ	Occurrence	Survey on snowless ground
Drooping woodreed (Cinna latifolia)	ÅGP	Number of tufts	
Whorl snails (<i>Vertiginidae</i>)	Together with ÅGP if possible	Occurrence	

14.2.4. What actions are currently undertaken to reduce these pressures?

Forests

'Sustainable forests' is one of Sweden's Environmental Quality Objectives according to the following wording 'The value of forests and forest land for biological production must be protected, at the same time as biological diversity and cultural heritage and recreational assets are safeguarded'. Environmental objectives and production goals are thus valued equally. One of the most important measures currently taken in Sweden to fulfil the environmental quality objectives is to protect valuable forest environments from intensive forestry management. This is included in the work of the County Administrative Boards of establishing nature reserves, biotope conservation areas and settling nature conservation agreements with land owners (Section 9.3).

In accordance with the Forestry Act, general consideration for the environment should be given during forestry work; for example, protective zones with trees and bushes should be left alongside lakes, rivers and streams, and adjacent to open farmland. Bushes and solitary trees should also be left, such as old and large trees, hollow trees, nesting trees, along with dead and dying trees.

In addition to this, the Swedish Forest Agency co-operate with the forestry industry; they have agreed on shared objectives for the most common biotopes. These objectives include a description of how to recognise the biotope, which natural values that occur in each biotope and what kind of measures that should be taken to protect these natural values. Likewise, the Swedish Forest Agency continues to identify and register key biotopes. The concept of key biotopes has been established by the Swedish Forest Agency with the purpose of identifying environments that are particularly worth protecting from a nature conservation perspective.

Most contemporary forest owners (private and companies) are certified according to the environmental criteria of the FSC (Forest Stewardship Council) and PEFC (Programme for

the Endorsement of Forest Certification Schemes). The FSC's criteria involve leaving legacy trees (10 per hectare), saving and actively recreating dead wood through ring-barking or retaining high tree stumps during the felling. The landowner should voluntarily leave at least 5% of the productive forest, which should not be felled; identified key biotopes must be protected.

In order to imitate spontaneous forest fires to create good conditions for fire favoured species, the certification requires that forests should be burned for the purpose of nature conservation. Owners of large forests who are certified by the FSC should burn 5% of the annual regeneration area on dry healthy land. The County Administrative Board carries out controlled forest burning as part of the disturbance regime of protected areas (National Parks, nature reserves and Natura 2000 sites).

Two of the prominent landowners/forestry companies who own extensive areas of woodland in the region are Sveaskog (state owned) and Bergvik Skog (privately owned). Within the planned Biosphere Reserve, Bergvik Skog has voluntarily set aside around 7,500 ha of woodland for nature conservation, while Sveaskog has preferred to establish Eco Parks (Section 9.3). An Eco Park is a large contiguous area of forest, at least 1000 ha in size, with high natural values and ambitions for nature conservation.

The specific Conservation Programmes for Threatened Species and Habitats (ÅGP) of the County Administrative Board continues. Currently they encompass, for example, beetles that thrive on old dead pine wood, beetles that thrive on recently dead pine wood, fire dependent insects in boreal forests as well as the severely threatened plant spring pasque flower (*Pulsatilla vernalis* EN).

Increasing attention is being paid to the different values of the forest; these include biological, social and economic values. Based on this, the realisation has grown that it is possible to combine different forest maintenance methods in order to fulfil specific objectives. A debate has been going on in Sweden since the beginning of the twenty-first century concerning forestry methods that do not involve clear-cutting of entire stands of forest. When such methods are used, the land is not laid bare and a sense of forest is preserved. An advantage of not felling the whole stand of trees is that the structures of old forests can be kept, which creates better conditions for species associated with these environments. An increasing understanding has been acquired that different aims can be fulfilled by combining the even-aged stand management system with management not involving complete clear cutting.

Many species have been favoured by the consideration for nature that was introduced in forestry management in the 1990s with environmental certification. These species are more common now than they would otherwise have been. At the same time, general consideration given to nature and all species, in combination with the even-aged stand management system, is not sufficient for all species. Some species survive in the environment created by a management system that does not involve clear-cutting, but others require protection of the area or management in compliance with nature conservation. Ultimately, it is not necessarily at a local population level, but rather at a regional level that access to suitable habitats is essential for the survival of species.

The Swedish Association for Hunting and Wildlife Management (*Svenska Jägareförbundet*) runs one of Sweden's oldest wildlife conservation programmes through their assigned Hunting and Wildlife Conservation Commission. The association also conducts surveys and supplies local authorities with correct information as a basis for decisions that need to be taken to fulfil the goals of the government policy A Sustainable Predator Policy *En hållbar rovdjurspolitik* (governmental decision, 2013).

Lakes, rivers and streams

A range of measures have been taken with the purpose of restoring natural environments in waterways that were cleared for log driving. Sizeable stones, for example, have been returned

to watercourses and gravel has been placed in riverbeds to stimulate mating. Hydroelectric power stations have in part been adapted to facilitate the distribution of fish through the construction of artificial streams that flow past the migration barrier. Much remains to be done in the work of restoring natural freshwater environments and in the reconstruction of migration routes, which are free of obstructions, for freshwater organisms. In 2016 and 2017, the municipalities of Bollnäs, Ljusdal and Ovanåker conducted a survey of major parts of the River Voxnan and its tributaries. The survey constitutes the basis for new municipal fisheries conservation plans.

The following species are included in the National Conservation Programmes for Threatened Species and Habitats (ÅGP): noble crayfish (*A. astacus*), freshwater pearl mussel (*M. margaritifera*), river lamprey (*Lampetra fluviatilis*) and otter (*L. lutra*).

The objectives of the Swedish Forest Agency concerning environmental consideration in forestry management may moreover contribute to improving the quality of freshwater environments. Erosion and movement of sediment into watercourses can also be reduced by avoiding too much damage caused by forestry machines. Many freshwater species, for instance mussels, can be negatively affected by a high content of sediment causing cloudiness in the water.

Wetlands

A number of actions have been taken to restore drained wetlands; for example, in Hamra National Park where restoration has taken place in most of the wetlands that required attention. Restoration of wetlands has been undertaken by the County Administrative Board and by forestry companies, separately and jointly. Drainage of areas not previously drained is now an undertaking that must be approved by the authorities and thus only occurs to a limited extent.

Rich fens are included in the National Conservation Programmes for Threatened Species and Habitats (ÅGP). The species geyer's whorl snail (*V. geyeri*) occurs in the area and is covered by the Programme for rich fens.

The Swedish Environmental Protection Agency and the County Administrative Boards have together produced a conservation plan for Swedish peatlands. Peatlands that are included in the plan are designated as particularly valuable and are prioritised for protection measures. Several peatlands included in the peatland conservation plan are situated in the planned Biosphere Reserve, especially in the surroundings of Los (Fig. 6.2). Many of the selected peatlands are currently part of the Natura 2000 network and most are on a priority list for designation as nature reserves. In places where mowing or grazing of wetlands occurs, this prevents shoreside meadows becoming overgrown (for example in the Sässman area, Section 7.4).

Grassland

EU's environmental grants facilitate private landowners and farmers to keep their fields mowed or grazed. Consequently, much of the open cultural landscape can continue to be kept open. There is considerable interest among landowners to restore meadowland and pastureland. In protected areas, valuable grassland is maintained, by mowing or grazing, through funding from The Swedish Environmental Protection Agency.

Groups of species associated with the open and maintained cultural landscape are covered by the National Conservation Programmes for Threatened Species and Habitats (ÅGP). These include gentians (*Gentianella sp*) on semi-natural pastureland, fungi in meadows and pastureland, threatened lichens on timber artefacts in farmland, as well as wild bees and small butterflies on dry land and wild bees in meadows.

Farmland

The EU's environmental grants facilitate private landowners and farmers to keep their fields mowed or grazed. Several species are associated with the open cultural landscape, such as pollinating insects, and are included in the National Conservation Programmes for Threatened Species and Habitats (ÅGP) (see 'Grassland').

Through the project Focus on Nutrients, *Greppa Näringen*, run by the County Administrative Board, farmers are provided with guidance and knowledge in order to handle leaching of nutrients, pesticides and herbicides. Measures are also taken at a municipal level. For example, Ovanåker Municipality have devised a detailed landscape analysis for the Sässman area, which is a unique and living farmed landscape near Edsbyn. Results from the landscape analysis will be used for the protection and development of the area's natural, cultural and outdoor recreation values. The results will also be used as guidance for farmers/landowners who utilise the landscape.

A national food strategy has been approved by the Swedish government (20 June 2017). It is the first food strategy to encompass the entire food chain. A regional food strategy will be produced for Gävleborg County, due to be finished during the autumn of 2018 and will apply until 2030. The County Administrative Board in Gävleborg are responsible for this regionally adapted food strategy, together with the Region of Gävleborg, the municipalities of the County (including Ovanåker, Ljusdal and Bollnäs) and other involved parties (e.g. The Federation of Swedish Farmers). The purposes of the strategy are to increase the degree of self-sufficiency and security of food supplies, as well as to increase food production while ensuring that relevant environmental objectives are fulfilled, to create development and employment and to reduce vulnerability in the food chain.

Communities

The Structure Plans (Section 9.3) of individual municipalities are important tools for planning the use of land and water in the area. Spaces to be prioritised when creating green zones in the largest communities of the planned biosphere reserve, Edsbyn and Alfta, have been distinguished in the Structure Plan of Ovanåker Municipality. These green zones are planned to be links between other existing green areas.

Several forests in close proximity to communities are valuable recreation areas for walking, running, cycling and skiing etc. Bäck is a popular recreation area, centrally located in Edsbyn; it is included in a woodland nature conservation agreement.

14.2.5. What actions do you intend to take to reduce these pressures?

The actions that have been described in Section 14.2.4 will continue and be developed by responsible authorities and involved parties (e.g. forestry companies) in order to fulfil Sweden's 17 environmental quality objectives. The aim of the biosphere reserve organisation is to contribute to the work of fulfilling the national environmental quality objectives (Section 13).

All of Sweden's County Administrative Boards are currently, until the autumn of 2018, working to produce action plans for developing green infrastructure. The plans are to act as a basis of knowledge in planning and decision processes of involved authorities. The purpose is to preserve networks of natural values that contribute to functioning habitats for animals and plants, and which might generate ecosystem services. Ovanåker, Ljusdal and Bollnäs municipalities are producing new fisheries conservation plans for major parts of the River Voxnan and its tributaries. These documents will be integrated into the Development Plan of the planned Voxnadalen Biosphere Reserve (Section 17.4). The plans will suggest measures that should be prioritised in order to increase ecological values in rivers and streams that have been cleared for log driving and in waters affected by hydroelectric power stations and regulation dams.

14.3. At the level of genetic diversity:

14.3.1. Indicate species or varieties that are of importance (e.g. for conservation, medicine, food production, agrobiodiversity, cultural practices etc).

Valuable species to protect in the area are described in Section 14.2.1. No known endemic species occur in the area. The grey wolf (*Canis lupus* VU), brown trout (*Salmo trutta*), pine (*Pinus sylvestris*) and wild forest reindeer (*Rangifer tarandus fennicus*) are of particular interest for conservation in reference to genetic diversity.

14.3.2. What ecological, economic or social pressures or changes may threaten these species or varieties?

Wolves

The Swedish population of wolves is present in Mid-Sweden with concentrations in, for instance, the Gävleborg and Dalarna Counties (parts of the planned biosphere reserve). Wolves were considered extinct in Sweden during the 1970s but have subsequently become established in the landscape again. Currently (2016/2017), it is calculated that the population of wolves is approximately 355 individuals. The Swedish population of wolves originates from a limited number of individuals that migrated from the Finnish-Russian population. The population is therefore subject to inbreeding, although the status has improved during the period 2006-2016.

Attacks by predatory animals on domestic animals or dogs during hunting evoke strong feelings among those who are affected. In the area and in the rest of the country, opinions are sometimes expressed in favour of severe culling or eradication of wolves. Poaching of wolves and other large predators has occurred in the area. Despite poaching, the Swedish wolf population continues to grow at an annual rate of 20%. There is also an influential opinion in favour of preserving a robust population of wolves in the area and in the rest of the country.

The Swedish Environmental Protection Agency and the County Administrative Boards have had difficulties in implementing Sweden's governmental predator policy (*En hållbar rovdjurspolitik*, Prop. 2012/13:191). The policy involves culling in areas that are densely populated by wolves, keeping the population to between 170 and 270 individuals (at a national level). Today, the County Administrative Boards can decide to perform licenced hunting and predator control of wolves, although various nature conservation societies often appeal against such decisions in court. This has created resignation and distrust of the system among some of the population, contributing to continued sharp conflicts of opinion and a polarised debate between different interested parties.

Brown trout

Genetically unique populations of trout occur in Lake Mållången and in the stream Galvån. Introduction of trout from other genetically foreign populations risks affecting the biological diversity of the indigenous populations of trout at a genetic level. Such a situation might result in losses and changes in the biological diversity at a genetic level and ultimately at a species and ecosystem level.

The Hälsingland pine

The indigenous pine (*P. sylvestris*), which grows in the area, has long been known far afield for its excellent qualities as timber. Hälsingland pine is a well-known emblem of quality in Sweden. The special quality of the dense timber and high proportion of heartwood has an immediate connection with the climate of the woodlands of Hälsingland (Fact file 7, Hälsingland pine)

In the 1960s, the North American lodgepole pine (*Pinus contorta*) was introduced to Sweden on a large scale. The lodgepole pine rapidly became popular, since it grows well on elevated areas and on poor land where indigenous trees grow more slowly. Due to its excellent growth, in comparison with indigenous pine, lodgepole pine was considered to contribute to a much more stable supply of timber in the future. Today, lodgepole pine is mainly used as pulpwood for paper etc. Lodgepole pine was judged to be safe to introduce, since its natural regeneration requires fire to 'unlock' the pine cones for self-seeding.

This point was later re-evaluated as it turned out that the lodgpole pine could regenerate naturally when it had reached around thirty years of age. It competes with pine, spruce and birch on dry, healthy and damp land. There is uncertainty about the long-term effects of this on biological diversity, but lodgepole pine forests contain fewer vascular plants, lichens and insects than ordinary indigenous pine forests.

Currently, there is no evidence of cross-fertilisation between indigenous pine and lodge-pole pine. Consequently, there is no known risk for depletion of the indigenous pine due to cross-fertilisation with lodgepole pine.

Nordic dogs and native breeds

Many of the Nordic native breeds are today extremely rare; for example, the Hälsingland sheep and Gästrikland sheep, both indigenous to the region. The transition from small-scale self-sufficient farming to specialised, industrialised agriculture has led to a situation in which the Nordic native breeds are now rare. The presence of large predators may also make animal husbandry difficult for smallholders, who are often interested in preserving Nordic native breeds. Even Nordic hunting dogs, such as the Swedish drever and the Swedish foxhound, are disappearing at a local level when they are no longer commonly used for hunting; one reason for this is the risk of predator attacks.

Wild forest reindeer

In earlier days, wild forest reindeer (*Rangifer tarandus fennicus*) lived in the planned biosphere reserve. However, the species died out in Sweden during the end of the nineteenth century because of too intensive hunting. One reason for the intensive hunting was that the Sami did not want wild reindeer near their domestic reindeer and paid bounty for reindeer.

14.3.3. What indicators, at the level of the species, are used, or will be used, to assess the evolution of population status and associated use?

The County Administrative Boards are responsible for annual surveys of the populations of large predators (wolf, bear, lynx, eagle and wolverine). The purpose of the surveys is to monitor the distribution, genetic status and size of predator populations and developments over time. Indicators for determining the occurrence and distribution of species include tracking in snow, DNA-analysis of droppings and setting up surveillance cameras.

To determine the status of fish populations, surveys are undertaken by test fishing (electro-fishing) and mapping of biotopes in the rivers and streams of the area. Local fishery conservation area associations are assigned the task of managing and maintaining fishing waters in the area; for example, application of fishing rules, introducing fish into waters.

14.3.4. What measures will be used to conserve genetic diversity and practices associated with their conservation?

General measures to preserve biological diversity are described in Sections 14.2.4 and 14.2.5. The County Administrative Boards will continue to monitor the development of predator populations in the region and take action accordingly. The Predator Centre, The Big 5 in

Ljusdal Municipality, arranges exhibitions, lectures, courses, meetings, produces educational publications and supports research on predator related questions.

In order to protect local genetic populations of brown trout, introduction of genetic material of local origin has been conducted. Planned restoration of rivers and streams that were earlier cleared for log-driving purposes will improve the ecological conditions for trout and other freshwater organisms.

The use of lodgepole pine is now regulated in the Swedish Forestry Act (Section 9.3). Forest plantation of lodgepole pine, in areas larger than 0.5 ha, must be notified to the responsible authority and must not be planted within one kilometre of National Parks and nature reserves.

Individual owners of animals and societies that work to protect native breeds play a significant role in preserving Nordic native breeds. Native breeds societies are voluntary organisations that monitor the genealogy of animals and keep a register of animals in a gene bank. Each society has a breeding plan that is approved by the Swedish Board of Agriculture (responsible authority).

The Swedish Association for Hunting and Wildlife Management (Svenska Jägareförbundet) are currently looking into possibilities of re-introducing wild forest reindeer; an idea initiated by a local group of hunters (Färila-Kårböle near the planned biosphere reserve). Several Swedish researchers support the idea of re-introducing the wild forest reindeer into Swedish woodlands. However, in order to continue, an environmental impact assessment is required. A good example is the neighbouring country of Finland, where the species has successfully been re-introduced.

15. DEVELOPMENT FUNCTION

15.1. Potential for fostering economic and human development which is socio-culturally and ecologically sustainable

15.1.1. Describe how and why the area has potential to serve as a site of excellence/model region for promoting sustainable development.

A range of local initiatives and partnership projects on sustainable development are currently undertaken by municipalities and various authorities, as well as by private businesses and volunteer run organisations. Each of the four partnering municipalities in Voxnadalen is actively working on sustainability, addressing environmental objectives adapted to their local circumstances. In each case, the municipality's local environmental objectives go hand in hand with the visions and objectives of the proposed biosphere reserve (Section 13).

Ovanåker Municipality

Ovanåker Municipality has been working on various broad environmental and sustainability issues for over twenty years, (Fig. 13.1) focussing in particular on the conservation of the area's rich cultural heritage. Its successful work on building surveys, the adoption of area regulations for villages of historical value (Section 9.3) and building conservation projects in partnership with property owners and users has been a model and source of inspiration for neighbouring municipalities.

In 2009, Ovanåker Municipality adopted a series of locally-established environmental objectives, subsequently revised in 2015 (Lokala Miljömål 2020). To achieve the objectives, the municipality must seek to reduce the climate impact of its work; for example, it must be free of fossil fuels by 2020 (except in the case of fuels for transport). Ovanåker is also working on an ongoing basis to increase the proportion of organic and locally-produced food in municipal kitchens (schools, care homes, etc.); the figure must be at least 50% by 2020.

Ovanåker Municipality is also a member of the National Association of Swedish Ecomunicipalities (*Sveriges Ekokommuner*). This is a collaborative organisation for municipalities, county councils and regions whose aim is to foster community development that is ecologically, socially and financially sustainable.

Ljusdal Municipality

Ljusdal Municipality has implemented an agreement with the County Administrative Board in respect of action on environmental objectives and climate change adaptation. The action is to be taken by 2020 and includes measures that help to bring about reduced climate impact, a higher proportion of organic and locally-produced food in municipal kitchens and improved ecological conditions for aquatic species in the catchment areas of the Ljusnan and Voxnan rivers. Ljusdal is also a member of the National Association of Swedish Eco-municipalities.

Bollnäs Municipality

Rättvik Municipality was quick to embark upon a political process to integrate the 2030 Agenda and the Sustainable Development Goals (SDGs) into its own work on environmental

objectives. The municipality's current work on sustainability is based on approximately 50 targets derived from the SDGs and adapted to local circumstances. There is also ongoing action to increase the proportion of organic and locally-produced food provided by the municipality. As part of the 'Reclaim' (Återtag) project, cattle from the local college for land-based studies are allowed to graze on the municipality's grassland and the meat is then served in schools, an example of a closed, locally-produced system.

An environmental prize is awarded each year to a private individual or organisation that has made a contribution to the environment in the municipality. From 2018 onwards, the prize is to become a sustainability award so that it will also cover the social and economic aspects of sustainable community development.

Rättvik Municipality

Rättvik Municipality was quick to embark upon a political process to integrate the 2030 Agenda and the Sustainable Development Goals (SDGs) into its own work on environmental objectives. The municipality's current work on sustainability is based on approximately 50 targets derived from the SDGs and adapted to local circumstances. There is also ongoing action to increase the proportion of organic and locally-produced food provided by the municipality. As part of the 'Reclaim' (Återtag) project, cattle from the local college for land-based studies are allowed to graze on the municipality's grassland and the meat is then served in schools, an example of a closed, locally-produced system.

An environmental prize is awarded each year to a private individual or organisation that has made a contribution to the environment in the municipality. From 2018 onwards, the prize is to become a sustainability award so that it will also cover the social and economic aspects of sustainable community development.

Local partnership working

Some joint work is already being done by a number of the municipalities involved on various sustainability issues. Projects include:

- The Development Plan for Fishery Resources and Water Conservation in the Ljusnan-Voxnan Catchment Area (*Utvecklingsplan för fiskresursen och vattenvård i Ljusnan-Voxnans avrinningsområde*), a joint project by Bollnäs, Ljusdal and Ovanåker municipalities. One of the outcomes will be a new fisheries conservation plan for much of the River Voxnan and its tributaries
- The 'Fishing in the Middle of Sweden' project, which aims to attract European recreational anglers to the area, is funded by Region Gävleborg and the municipalities in Hälsingland province, including Ovanåker, Ljusdal and Bollnäs
- The municipalities' Energy and Climate Advisers work together on various awareness campaigns targeted at the general public
- Region Gävleborg runs a collaboration platform for all the municipalities in the region, including Ovanåker, Ljusdal and Bollnäs, and Gävleborg County Administrative Board. The platform runs regional environmental, energy and climate-related projects

It is anticipated that the body managing the biosphere reserve and the incentives created by the UNESCO remit will together help to achieve broader collaboration across geographical and administrative boundaries. This partnership working will help to identify common goals, avoid sectoralised initiatives and create a range of positive synergies in local work on sustainability.

Its proximity to Dalarna province and the Baltic Sea coast and good connections to Stockholm, the Swedish capital, put the proposed biosphere reserve in a strategic location,

making it easier to establish contacts and share practical experiences with other parts of the country.

Entrepreneurial spirit and an active community life

Characteristic of Voxnadalen is its entrepreneurial spirit and small-scale business activity, and also strong social networks including Free Churches and sports clubs. The areas around the two largest communities, Edsbyn and Alfta, have evolved over the years from farming communities into industrialised communities. The many small businesses and the largerscale industrial activity are very much associated with the forest, the area's greatest natural resource. In addition to forestry and timber processing activity, there are many companies and businesses involved in engineering and the development of modern technology. The area's two biggest companies, Svenska Fönster and Edsbyverken, which produce wooden windows and office furniture respectively, are at the forefront nationally in terms of their attention to environmental and social issues. For example, both companies were the first in Sweden to offer products with the Swan ecolabel (the Swan is the official ecolabel for the Nordic countries). The companies take their social responsibilities seriously, providing support for local clubs and societies, outdoor recreation and health promotion. In general there is a positive climate for business, and in 2013 Ovanåker Municipality's services to businesspeople were recognised as amongst the best in the country. Rättvik Municipality has also created new models for advice and quidance to new companies with sustainability at their core.

Volunteer-run community activity is a major force for stimulating involvement and a sense of fellowship in Voxnadalen, where the number of clubs and societies is amongst the highest in Sweden. Virtually every type of interest is catered for. Organisations range from major sports clubs with hundreds of members and impressive facilities to small, specialist groups with a few dozen active enthusiasts. Clubs, societies and businesses often come together on joint tourism projects, where they work with each other to help more people discover the potential of Voxnadalen's natural environment. One example of a partnership between local companies, associations, private individuals and Ovanåker Municipality was the joint project to build Sweden's first indoor bandy arena in Edsbyn in 2001. Another example was the initial development of the Fishing in the Middle of Sweden project, which is now run as a cooperative. The many Free Churches in the area are also important centres of voluntary activity, particularly in respect of social issues such as the reception and integration of refugees. Local history societies play an important role in managing and promoting the cultural heritage sites in the area. Several of the decorated Hälsingland farmhouses (e.g. farmhouse Löka Fiq. 3.10) are managed by local history societies on a voluntary basis.

Diverse ecosystem services

Historically, the ecosystem services that forests, watercourses and cultivated land/summer farms have generated for farmers have had a significant role to play in the economy, development and cultural history of the area (Section 10.6). This is evidenced by the unique Hälsingland farmhouses (Fact file 4–6) that are now recognised by UNESCO as a World Heritage Site. Although the areas around the urban centres of Edsbyn and Alfta have now evolved from farming communities into industrial communities, the ecosystem services generated by the forests, watercourses and cultivated lands continue to play an important role in the development of the area.

The innovation of new wood-based products has a key role to play as we develop a society independent of fossil fuels. A substantial portion of the economy in the Gävleborg Region is directly related to the bioeconomy, and it is felt that there is great potential in the region for continued development in this field (*Region Gävleborgs förutsättningar och möjligheter i en framtida bioekonomi*, NiNa Innovation, 2016; 'Gävleborg Region – conditions and oppor-

tunities for a future bioeconomy'). Good access to high-quality forest products, considerable expertise in handling different types of biomass, and a tradition and long experience of processing forest products are amongst the region's strengths. The biggest employer in the area, Svenska Fönster, with approximately 800 employees, produces windows with the Swan ecolabel (the official ecolabel of the Nordic countries). The majority of the company's timber is of local origin, with 25 tonnes of processed timber being despatched daily from the Edsbyn factory.

The forests and watercourses do not just provide the area with provisioning ecosystem services. Experiencing the natural environment is important for our physical and mental wellbeing. Access to peaceful, undeveloped areas and the right to unlimited public access to the countryside (outdoor access rights, Section 9.3) are of unique value in themselves, particularly in a global perspective, whilst also generating cultural ecosystem services and providing a basis for the development of nature tourism. The benefits of outdoor recreation such as health, an understanding of the natural environment and regional development also form the basis of Sweden's 10 national objectives for outdoor recreation (governmental decision, December 2012). The objectives aim to guarantee opportunities for people to enjoy the natural environment and pursue outdoor activities. Amongst the 10 objectives are 'a natural environment accessible to everyone', 'a high level of engagement and partnership working for outdoor recreation', 'sustainable regional growth and rural development' and 'outdoor recreation for good public health'. The proposed biosphere reserve is well placed to contribute to the fulfillment of these objectives.

According to a study carried out by the Swedish Tourist Association (Svenska Turistföreningen, STF), walking continues to grow in popularity amongst domestic tourists. The main reason people like to walk is to get out into the countryside and experience the peace and tranquillity it offers. The *Helsingeskogen* cooperative was formed recently with the aim of developing the system of trails in the area for walking, motocross, cycling, etc.. The Biosphere Coordination Office set up during the process of candidacy for biosphere reserve status was instrumental in getting *Helsingeskogen* started.

Fishing tourism, particularly that based on visitors from abroad, has also been shown to generate valuable income for rural areas ('Recreational fishing and fishing tourism for rural development' / Sportfiske och fisketurism för landsbygdens utveckling, Report 2017/18, the Swedish Board of Agriculture and the Swedish National Road and Transport Research Institute). The 'Fishing in the Middle of Sweden' (FIMS) project has already generated sales of approximately SEK 2.6 million and 3,300 guest bednights in the FIMS-project area. Action to improve the ecological conditions for fish and other aquatic organisms in Voxnan river and its tributaries is very important for the continued development of fishing tourism in the area. A new fisheries conservation plan for Voxnan and its tributaries being produced as part of a municipal initiative will be completed during 2018. Some water conservation measures have already been introduced, but much remains to be done.

The Decorated Farmhouses of Hälsingland World Heritage Site, the well-preserved summer farm settings and the open, cultural landscape provide a basis for the continued development of cultural tourism in the area. The tourism offer relating to the World Heritage Site is continually being developed, to include concepts such as 'stay at a Hälsingland farmhouse', and several of the farms are linked by a brown and white-signposted Hälsingland Farm Trail (*Stora Hälsingegårdars väg*). During the 2017 summer season, the Site had around 120,000 visitors and held over 200 events. The World Heritage Site consists of seven selected Hälsingland farmhouses, three of which are located within the proposed biosphere reserve. Meanwhile, Svedbovallen in Ljusdal Municipality attracts volunteers from both Sweden and abroad keen to experience life on a summer farm and take on tasks such as looking after animals, milking cows and goats and making dairy products. The resumption of grazing on the summer farms also brings opportunities for local, small-scale and sustainable food production while conserving unique natural and cultural heritage sites.

15.1.2. How do you assess changes and successes (which objectives and by which indicator)?

Table 15.1: How changes and positive impact will be assessed

Area/object	Monitoring done by	Indicators
Biosphere reserve generally	The municipalities	Outcomes of environmental monitoring Review against the environmental objectives, Planning and Building Act (PBL) and Heritage Environment Act (KML)
Sustainable use of the natural environment Nature reserves, Natura 2000 sites, National Park Biodiversity	Swedish Environmental Protection Agency Swedish Board of Agriculture Municipalities	Outcomes of environmental monitoring Are stewardship plans and protective legislation for the areas being adhered to? Review against the environmental
Sustainable use of cultural heritage and cultural heritage reserve Cultural diversity A multi-dimensional landscape	Municipal planning officers Swedish National Board of Housing, Building and Planning (Boverket) County Administrative Boards County Museums Swedish National Heritage Board (Riksantikvarieämbetet)	objectives Is the KML being adhered to? Statistics relating to ancient monuments and remains damaged by forestry Are the relevant stewardship plans being adhered to? Review against the environmental objectives Review against the PBL
Sustainable development of tourism	Swedish National Heritage Board Region Gävleborg County Administrative Boards Agency for Economic and Regional Growth (Tillväxtverket)	Statistics Are regulations and conservation plans for World Heritage Sites, other tourist attractions and cultural heritage sites being adhered to? Are guidelines for the development of the tourism sector being followed?
Sustainable energy production	Swedish Energy Agency (Energimyndigheten) Swedish National Board of Housing, Building and Planning Municipalities	Increase or decrease in more sustainable energy sources
Sustainable, environmentally-friendly forestry production Cultural diversity in the forest	Swedish Forest Agency Forestry companies County Administrative Boards Swedish National Heritage Board	Outcomes of environmental monitoring Are environmental plans for forest conservation and forestry being adhered to?

Area/object	Monitoring done by	Indicators
Sustainable use of water	Swedish Agency for Marine and Water Management Swedish Chemicals Agency (Kemikalieinspektionen) County Administrative Boards Municipalities	Outcomes of environmental monitoring and analysis Review against the environmental objectives
Sustainable fisheries	Fishery conservation area associations Municipalities	Test fishing Outcomes of water analysis
Sustainable agriculture and sustainable development of agriculture	Swedish Board of Agriculture County Administrative Boards Municipalities	Number of farming units Number of organic farming units Number of dairy and livestock farmers Levels of environmental toxins measured
Locally-produced food	National Food Agency (Livsmedelsverket) Agency for Economic and Regional Growth Rural Economy and Agricultural Societies (Hushållningssällskapet) Municipalities	Contacts with local producers Monitoring
Public health and cultural ecosystem services	Public Health Agency of Sweden (Folkhälsomyndigheten) County Administrative Boards Region Gävleborg	Statistics on those seeking health care Monitoring and follow-up around public health
A viable and sustainable summer farm system	Gävleborg Summer Farm Association (<i>Gävleborgs Fäbodförening</i>) County Administrative Boards Swedish National Heritage Board Rural Economy and Agricultural Societies	Number of viable summer farms Review against the stewardship plans Review against the guidelines on local food production

15.2. If tourism is a major activity

15.2.1. Describe the type(s) of tourism and the touristic facilities available. Summarize the main touristic attractions in the proposed biosphere reserve and their location(s).

Tourism is very important for the area and primarily centres on the Decorated Farmhouses of Hälsingland World Heritage Site and various types of outdoor, wildlife and cultural experiences. Several of the important attractions and tourism stakeholders in the area are described below.

The Hälsingland forests

The area offers abundant opportunities to explore the extensive, and attractive, Hälsingland forests. Hamra National Park attracts approximately 15,000–20,000 visitors annually (2016) who come to enjoy untouched forest featuring trees up to 400 years old, extensive peatlands and unexploited watercourses. The Park offers a range of all-year-round experiences in-

cluding walking, cross-country skiing on the peatlands and dog sledding. In 2013, Hamra National Park was awarded the Siena Prize by Architects Sweden for its simple but original entrances.

The large number of waymarked walking trails make it easy for residents and visitors to experience what nature has to offer in the area. There are wind shelters and cabins with access to firewood along many of the trails. Several tourism companies, within or close to the proposed biosphere reserve, run businesses based on various types of outdoor and wildlife experiences, e.g. bear-watching from specially-constructed hides, beaver safaris by canoe, elk safaris, horse-riding or horse-drawn carriage tours. Some tourism businesses, e.g. *Vargas vildmarkslodge* ('Vargas Wilderness Lodge' – Ovanåker Municipality) and Tur o Ton ('Musical Rides' – Ljusdal Municipality), are holders of the *Naturens Bästa* ('The Best of Nature') quality award. The award is given for responsible experiential tourism in the Swedish countryside and is run by the Swedish Ecotourism Society (*Svenska Ekoturismföreningen*) working with selected partners. Vargas Vildmarkslodge, which has a high proportion of international quests, is also a previous winner of the Grand Travel Award.

Experiences in and around the Voxnan river

The Voxnan and its tributaries offer visitors interesting and varied outdoor and wildlife experiences and good, accessible fishing. Some of the country's most renowned inland fishing waters lie within the Voxnan's catchment area. Svartån and Mållångsboån rivers feature a great deal in the works of the dedicated fly fisherman, nature writer and author Hans Lidman (1910–1976). Lidman's books sold in great numbers in the Nordic countries in the 1950s and '60's and are still familiar to many, particular in the world of recreational fishing. Species frequently encountered here include brown trout (*Salmo trutta*), northern pike (*Esox lucius*), perch (*Perca fluviatilis*) and grayling (*Thymallus thymallus*). 'Fishing in the Middle of Sweden' (FIMS), a cooperative that works to enhance the quality and nature of the fishing-related experiences offered by their members (guides, boat hire companies, etc.), operates within the proposed biosphere reserve and is part-financed by Ovanåker, Ljusdal and Bollnäs municipalities. FIMS' priority target group is the European recreational fishing market. Several watercourses where fish have been introduced adjoin accessible outdoor recreation facilities.

Another popular destination for visitors to the Voxnan area is the Hylströmmen rapids. In the Hylströmmen nature reserve (Section 7.4), the Voxnan falls 23 metres and so this is considered the highest fall of water in the southern Norrland region. Lucky visitors may get sightings of otters (*Lutra lutra*). The Voxnan and its tributaries also feature calmer stretches of water and sections of rapids that provide a variety of challenges popular with canoeists. One major company within the proposed biosphere reserve, Voxnabruk Canoeing and Camping (*Voxnabruks Kanot och Camping*), offers beaver safaris by canoe and various excursion packages along 250 km-long canoeing routes of varying levels of difficulty.

The open, cultural landscape

The main tourism opportunities in the open man-made landscape revolve around the impressive Hälsingland farmhouses and the experiences offered by the summer farms. The area is home to three of the seven decorated farmhouses designated as a UNESCO World Heritage Site in 2012 for their well-preserved, painted interior decoration. The three farms in question are Jon-Lars and Pallars, situated in Långhed outside Alfta, and Fågelsjö Old Farmhouse Bortom Åa which lies north west of Los in Orsa Finnmark (Section 10.6). Adjoining Ol-Anders farm in Alfta is a visitor's centre for the World Heritage Site combined with a tourist office, café and display area. The visitor's centre at Ol-Anders also houses a Museum of Emigration, which illustrates the history of emigration from the community in the 19th century and the lives of the first pioneers in the American colony of Bishop Hill.



Figure 15.1: A proud angler displaying her freshly-caught brown trout. Photography: Anders Persson

Descendants of people who emigrated often visit the area.

Several of the farms, including the two World Heritage Site farms Jon-Lars and Pallars, are linked by the brown and white-signposted Hälsingland Farm Trail (*Stora Hälsingegårdars väg*) that runs for 28 km between the communities of Alfta and Edsbyn. The Farm Trail is the only brown and white-signposted route in Gävleborg County and has been designed as a strategic tourism initiative that links the farms with several other tourist attractions, such as well-preserved summer farm sites. A relay race for runners – the Stora Hälsingegårdarsstaffetten – is held each year along the route of the Trail, with changeover points close to the farms.

In the forested areas within and close to the proposed biosphere reserve there are several summer farms that are open to visitors. The Våsbo Fäbodar Summer Farm cultural heritage reserve (Section 7.4) is one of the best-preserved summer farms in the country, with well-maintained buildings, carefully-tended land and a rich flora. Several of the summer farms in the area operate cafés in the summer months, including Mittjasvallen (north of Edsbyn) and Svedbovallen (Ljusdal Municipality). In addition to running the café and selling its own dairy produce, Svedbovallen also has a popular summer volunteer scheme, whereby helpers come both from Sweden and other countries to look after animals and assist with other tasks.

Other visitor attractions

The *Inlandsbanan* railway line runs from Kristinehamn in central Sweden to Gällivare in northern Sweden, a total of 1,288 km. One of its many stops on its journey across the country is the village of Fågelsjö, which is within the proposed biosphere reserve. There are two attractions close to Fågelsjö: Fågelsjö Old Farmhouse Bortom Åa (Fact file 6) and Hamra National Park. A journey on the *Inlandsbanan* is popular with tourists, and many people like to hop on and off along its route.

Not far from Hamra National Park, in the village of Los, is another popular visitor destination, Loos Cobalt Mine (Loos Koboltgruva). The mine is beautifully situated in an idyllic wilderness setting amid varied rocky terrain. Visitors can explore a real 18th-century mining environment and learn about the history of cobalt blue and how, in 1751, Axel Fredrik

Cronstedt discovered nickel, the chemical element that made the mine famous across the world.

Hälsingland's biggest vintage car market, Voxna Market (*Voxna Marknad*), attracts approximately 15,000 visitors to the area each year. Sweden's biggest folk music festival, Bingsjöstämman, has taken place close to the proposed biosphere reserve on the first Wednesday in July since 1969. The event brings together folk musicians, dancers and music enthusiasts from the whole country.

The local sports club Edsbyns IF Bandy generates approximately 16,000 bednights each year in Ovanåker Municipality alone by virtue of its training camps, competitions and bandy school. The main bandy season is in the autumn and winter, but the annual bandy school attracts approximately 400 young people and their families to the area for three weeks every summer. People attending the bandy school also enjoy tourism services in the area.

15.2.2. How many visitors come to the proposed biosphere reserve each year? (Distinguish between single-day visitors and overnight guests, visitors only visiting the proposed biosphere reserve or only passing on the way to another place). Is there an upward or downward trend, or a particular target?

Most visits to the area take place during the summer and early autumn. As the area lies between other prominent destinations and brands, most visitors are passing through and are therefore single-day visitors. Each year in total, the area has approximately 92,000 day visitors and hosts about 26,000 overnight stays in commercial accommodation. There are approximately 500 guest beds available in the area in hotels, youth hostels, cabins and holiday villages alongside a number of organised camp sites and informal camping options.

15.2.3. How are tourism activities currently managed?

Most tourism activity (61%) is run by civil society (voluntary associations, companies etc.) with support from local municipal tourism bodies. Associations often have cultural or historical links to the area. At the local level, Ovanåker and Ljusdal municipalities have produced their own tourism strategies (in 2016 and 2013–2020 respectively) in order to create clear priorities for the growth and sustainable development of the sector. The local strategies have developed out of a robust bottom-up process that involved interested residents, business-people, politicians and municipal officers. Bollnäs Municipality highlights the importance of tourism for its development as a municipality, placing a major emphasis on raising awareness of the major natural and cultural assets of the area, activities in the forests and the area close to the River Ljusnan valley, and a rich cultural life that encompasses strong traditions, Hälsingland farms, music and modern art.

The public authorities and tourism sector in the region have also worked together to produce a regional tourism development strategy (Tourism Strategy for Gävleborg 2009–2020 / $Bes\"{o}ksn\"{a}ringsstrategi$ för $G\"{a}vleborg$ 2009 – 2020). Its vision leading up to 2020 is to become the Swedish region most in demand for Scandinavian experience packages at all times of year.

At the national level, and with a focus on ecological, social and financial sustainability, Sweden's objectives are to double tourism in Sweden over ten years and for the tourism sector to be a new principal industry for the country by 2020 ('National Strategy for tourism in Sweden' / National strategi för svensk besöksnäring).

15.2.4. Indicate possible positive and/or negative impacts of tourism at present or foreseen and how they will be assessed (linked to section 14)?

Tourism has several positive effects on the area, particularly in terms of bringing in additional income and providing fresh employment opportunities. A strong tourism sector predicated on the natural environment and cultural heritage of the area can engender a sense of pride in

residents, and this in turn can foster a greater interest in conserving and developing the area's unique values and identity. For example, an increase in recreational fishing may mean more people (residents, politicians etc) will see the benefit of restoring watercourses to improve their ecology. Increasing the rate of restoration would assist the biodiversity both of the Voxnan and of other watercourses. Predator safaris, such as wolf and bear-watching, bring income into the area and may in the long term help to increase acceptance of the predators. If younger people in the community become aware of the opportunities that increased tourism can bring, they may be more likely to decide to stay in the area or return once they have completed their studies elsewhere. The positive impact can be assessed on the basis of financial parameters and tourism statistics (e.g. number of new tourism or retail businesses, beds available for booking, accommodation occupancy rate, etc.) and through surveys and interviews.

A significant increase in visitor numbers may potentially also have a negative impact on the proposed biosphere reserve's conservation goals. Generally, litter produced by people visiting the countryside will have a negative impact on wildlife and the natural environment. Other potential impact includes extra pressure on protected and/or more vulnerable natural environments, particularly as tourist activity is often concentrated around specific visitor attractions. However, it is unlikely that visitor pressure in itself would have such a major effect on, say, the nature reserves in the area. From a European perspective, visitor pressure in the protected areas is relatively low. There are also plenty of options for persuading visitors to use specific routes in and around a nature reserve so as to minimise damage, for example by means of marked trails and boardwalks. The impact of the pressure of visitors can be monitored by the nature reserve and National Park wardens, i.e. those in charge of day-to-day management.

15.2.5. How will these impacts be managed, and by whom?

Visitor impact and any action that becomes necessary will be managed by the County Administrative Boards and the municipalities in accordance with the relevant legislation and regulations. Impact can also be managed through targeted information campaigns aiming to ensure people know what their responsibilities are when in the countryside (e.g. outdoor access rights, Section 9.3). Local tourist offices have an important role here in seeing that this information is given to visitors. Trained Biosphere Ambassadors (Section 16) can be very important for increasing awareness of sustainability issues and changing negative patterns of behaviour when people are in the countryside.

15.3. Agricultural (including grazing) and other activities (including traditional and customary)

15.3.1. Describe the type of agricultural (including grazing) and other activities, area concerned and people involved (including men and women).

The following agricultural activities occur in the area:

- Animal husbandry for milk production.
- Animal husbandry and pasture management for meat production (cattle and sheep).
- Growing grass and forage plants for hay and silage
- Growing cereals and protein-rich forage
- Growing cereals and oilseeds.
- Transhumance Summer farming.

- Keeping stables for horses
- Pasture for horses (leisure activity and racing)

The farmland of the area is mainly concentrated in the south-eastern parts of the planned biosphere reserve near the communities of Alfta and Edsbyn. Agriculture is also conducted in other villages but to a lesser extent, primarily alongside the River Voxnan and near lakes. Farms in the area are mainly owned and run by men. Nowadays, only a few of the old summer farm pastures are grazed.

15.3.2. Indicate the possible positive and/or negative impacts of these activities on biosphere reserve objectives (section 14).

Agricultural activities generate means of support and employment, in turn producing an income for the area and increasing the inhabitants' possibilities of eating locally produced food. Furthermore, additional benefits are created in regard to the conservation objectives of the area (Section 14). Semi-natural pasture for meat production (cattle and sheep) contributes to preserving the open cultural landscape and the biodiversity of such maintained land (Section 11.5). Summer farms (Section 9.1) that are still in use, although to a much lesser extent than previously, contribute to preserving this cultural heritage, which is significant for the area and for mid-Sweden. From an aesthetical point of view, the open cultural landscape is considered more attractive to be in, since it provides unhindered vision and beautiful scenery, particularly in comparison with overgrown fields that were once farmland. Agriculture thus contributes to the recreational values of the landscape. To summarise, strong agricultural businesses are a prerequisite for the fulfilment of the conservation objectives of the area.

On the other hand, over-intensive farming without consideration for environmental aspects, may have a negative effect on the conservation objectives of the area. Use of fertilisers and pesticides in agriculture may pollute groundwater and other water sources. Leaching of nutrients caused by agriculture is a problem that may, however, be considered moderate in the area. It is also estimated that there is small risk of pollution from pesticides in water sources in the area, at least in comparison with the rest of the country.

The landscape has changed at the same rate as agriculture has been rationalised. The mosaic landscape, so vital for many species, has been lost and is replaced by large areas of the same type of land. Conflicts of interest also arise between different agriculturally related activities and conservation objectives. One example is that it is more difficult to let domestic cattle graze freely because of the risk of attacks by predatory animals (Section 17.2).

15.3.3. Which indicators are, or will be used to assess the state and its trends?

Within regional environmental monitoring (agricultural programme area), it is the responsibility of the County Administrative Boards to monitor and assess farms in the area. Environmental monitoring in the Gävleborg County is mainly concerned with the flora of grasslands and leaching of nutrients (nitrogen and phosphorus) from farmland. National environmental monitoring also provides information about the state and development of agriculture at a County level. The Swedish University of Agricultural Sciences (SLU) conducts studies, of for example, soil chemistry, plant species and butterfly species, on order from the Swedish Environmental Protection Agency and/or the Swedish Board of Agriculture. The Swedish Board of Agriculture also engages the County Administrative Boards to register the size of pastureland and mowed land qualified for environmental support (environmental indicators). The EU Common Agricultural Policy, CAP is continually evaluated in reference to how it affects the Swedish environment, this work is undertaken jointly by The Swedish Board of Agriculture, National Heritage Board, Environmental Protection Agency and the Agency for Marine and Water Management.

15.3.4. What actions are currently undertaken, and which measures will be applied to strengthen positive impacts or reduce negative impacts on the biosphere reserve objectives?

EU environmental support (Rural Development Programme) provides financial support to individual farmers for management of semi-natural pasture and hay meadows. Specific information with the purpose of improving environmental conditions is also communicated to farmers of the area. This includes projects such as *Greppa näringen* ('Focus on Nutrients') (to reduce leaching of nutrients and environmental impact from agriculture), *Ekologisk produktion* ('Organic Production') (to stimulate transition to organic production) and *Ett rikt odlings-landskap* ('A varied Agricultural Landscape') (to strengthen natural and cultural heritage values in rural areas). The County Administrative Boards are responsible for communication of information.

Small biotopes in farmland (e.g. non-arable outcrops, ditches, clearance cairns and solitary trees) significant for biodiversity are covered by general biotope protection (Section 9.3). Other small areas of land and water that are significant for biodiversity may be protected as biotope protection areas.

At a national and regional level, work is already conducted on a broad scale to increase positive effects and reduce negative impact on sites in Sweden and in the region. The Swedish government has established an Environmental Objectives Commission in which 17 Swedish authorities are represented (e.g. The Swedish Board of Agriculture, The National Food Agency, The Environmental Protection Agency and The National Heritage Board). United action is taken to speed up the progress of the environmental objectives, among which *Ett rikt odlingslandskap* ('A varied Agricultural Landscape') is one of the environmental quality objectives.

In addition, a national food strategy has been approved by the Swedish government (20 July 2017). It is the first food strategy to include the entire food chain. A regional food strategy will be produced for the Gävleborg County, due to be finished during the autumn of 2018 and will apply until 2030 (Section 14.2.4). The aims of the strategy include increasing the degree of self-sufficiency and security of food supplies as well as increasing food production, ensuring that relevant environmental objectives are fulfilled, creating development and employment and reducing vulnerability in the food chain.

15.4. Other types of activities positively or negatively contributing to local sustainable development, including impact/influence of the biosphere reserve outside its boundaries.

15.4.1. Describe the type of activities, area concerned and people involved (including men and women).

Forestry work

Private forest owners and forestry companies conduct forestry work within the buffer zones and the transition area of the planned biosphere reserve. Most of the private forest owners are men.

Hydroelectric power

Parts of the River Voxnan are affected by hydroelectric power stations and regulating dams. The section of the River Voxnan to the east of Runemo is included in an area of national interest for energy supplies; the area is part of the governmental hydroelectric power plan. Hydroelectric power stations that are situated further downstream from the outflow of the River Voxnan into the River Ljusnan (outside the planned biosphere reserve) also influence the

freshwater environment of the area. They constitute migration barriers for various freshwater species and they affect the natural routes and flow of the water.

Wind power

At the present time, no large-scale wind farms have been constructed in the planned biosphere reserve. However, there are plans to construct a large wind farm in the central parts of the area, affecting the municipalities of Rättvik and Ovanåker. There are also proposals for a wind farm just outside the south-eastern corner of the planned biosphere reserve (near Svabensverk).

Mining

Part of the planned biosphere reserve is a designated area of national interest for minerals. Woxna Graphite AB mines graphite (since 1992) in the area of national interest. In accordance with the Swedish Environmental Code, the company has permission to mine 100,000 tonnes of ore per year at Kringelgruvan, which is situated to the west of Edsbyn. Further mining is planned by Woxna Graphite AB who are licenced to mine for graphite ore in the areas Gropabo, Mattsmyra and Månsberg (Ovanåker Municipality, transition area).

Quarrying

Quarrying of rock, moraine and gravel is conducted within the area. Natural gravel comes from glacial deposits of sand, gravel and stone, mainly occurring in eskers. When the use of natural gravel is phased out, the demand for quarrying rock and moraine may increase. Peat is not currently cut in the area. A peat-cutting business exists in close proximity to the planned biosphere reserve, although this work does not affect the catchment area of the River Voxnan.

Hunting and wildlife management

Hunting occurs on practically all farmland, woodland and waters where it is not prohibited for specific reasons. The majority of hunters are men, owing to the circumstance that the right to hunt is linked with land ownership. However, the proportion of women who hunt is increasing today.

15.4.2. Indicate the possible positive and/or negative impacts of these activities on biosphere reserve objectives (section 14). Have some results already been achieved?

Forestry work

The forest has an important role to play in the transition of society from dependence on fossil energy to a bio-based economy. The effects of forestry work on woodland ecology and the impact on biodiversity are described in Sections 11.5 and 14.1.

Hydroelectric power

Hydroelectric power is a renewable energy alternative with a low impact on the climate in comparison with fossil fuel. The impacts of hydroelectric power on the ecology of River Voxnan and on biodiversity are described in Sections 11.5 and 14.1.

Wind power

Wind power is a renewable energy alternative with a low impact on the climate in comparison with fossil fuel. Many people regard wind power as good and a symbol for clean energy, while others are of the opinion that it spoils the scenic landscape.

Large wind farms may cause noise problems. The infrastructure that is needed to construct and maintain the parks usually involves considerable encroachment on the surrounding natural environment; not least in the form of road construction and improvements on road systems.

Birds and bats also risk colliding with the wings of the wind turbines. Generally, this problem is greater for bats than for birds. The death rate of bats at wind turbines is almost entirely limited to species that fly and hunt in open air above the tree-tops. Birds most prone to being killed are birds of prey and gulls; this occurs to a higher degree than would be expected in regard to their presence in the area.

Mining

Mining may cause problems with dust, noise and pollution of air and waters. Incorrectly handled mining waste can cause extensive environmental problems. The mining industry is a major consumer of energy. Conflicts may arise between mining interests on the one hand and nature interests and outdoor recreation on the other hand.

Quarrying

The quarrying industry may cause problems with dust, noise and vibrations. It may also lead to conflicts with nature interests and outdoor recreation. Eskers, from which natural gravel is quarried, are often significant groundwater reserves and are thus important water supplies. Furthermore, eskers are characteristic features of the landscape and are valuable for outdoor recreation.

Hunting and wildlife management

Good wildlife management creates suitable conditions for game, aiding many less favoured species, creating better conditions for these and therefore benefitting biodiversity. For example, hunting of the red fox (*Vulpes vulpes*) has contributed to positive effects for successful reproduction among wading birds. Other species, such as roe deer (*Capreolus capreolus*) and capercaillie (*Tetrao urogallus*), have also been favoured. Well-planned wildlife management, with a firm position among the public, will also keep game populations at an acceptable level for society.

15.4.3. What indicators are, or will be used to assess the state and its trends?

Activities described above are regulated under the Swedish Environmental Code and other laws that have been described in Section 9.3. Developments and tendencies in national and regional environmental monitoring are followed up jointly by The Environmental Protection Agency and The County Administrative Boards (Section16.1). Indicators used are described in Sections 14.1.4 and 14.2.3.

The construction or expansion of existing wind farms, quarrying and hydroelectric power require permission and must be tried under the Swedish Environmental Code. Application for permission must contain an Environmental Impact Assessment (MKB) describing, among other factors, the effects on nature, environment and outdoor recreation.

The impact of existing mining activity on the environment of the areas is assessed through a set control programme including controlling of groundwater levels and a botanical assessment, sampling water and examining bottom fauna in adjacent peatlands and watercourses.

For activities requiring permission (e.g. quarrying), environmental inspectors at the municipality are responsible for monitoring conformity with conditions.

The Swedish Association for Hunting and Wildlife Management is responsible for gathering observations of elk and predatory animals, which is a reliable surveying method. The association also monitors the state of all species of game through statistics of shot animals.

15.4.4. What actions are currently undertaken, and which measures will be applied to strengthen positive impacts or reducing negative ones on the biosphere reserve objectives?

In all cases, the above-mentioned activities are covered by and regulated in accordance with the Swedish Environmental Code and/or other laws described in Section 9.3.

Forestry work

Current and planned measures to mitigate the impact of forestry work on woodland ecology and biodiversity are described in Sections 14.2.4. and 14.2.5. Objectives of the planned biosphere reserve that are included in the visions of the focus area 'Forest as a sustainable resource' are described in Section 13.

Hydroelectric power

Current and planned measures to mitigate the impact of hydroelectric power on the ecology of the River Voxnan and biodiversity are described in Sections 14.2.4. and 14.2.5. The objectives of the planned biosphere reserve included in the visions of the focus area 'Living water' are described in Section 13.

Wind power

Permission is required for construction of wind power turbines, which must be tried under the Swedish Environmental Code. Applications for permission must contain an Environmental Impact Assessment (MKB)

Mining

Permission is required for mining, which must be tried under the Swedish Environmental Code. Applications for permission must contain an Environmental Impact Assessment (MKB). Mining should be conducted with utmost consideration for nature conservation interests and outdoor recreation interests.

Quarrying

Permission is required for quarrying, which must be tried under the Swedish Environmental Code. Applications for permission must contain an Environmental Impact Assessment (MKB). In order to secure groundwater reserves, the national objective is to minimise and phase out the use of natural gravel, which is to be replaced by rock or moraine.

Hunting and wildlife management

Hunting is primarily regulated by Swedish hunting legislation and through decisions on certain questions taken by involved authorities and the government. In the accomplishment of the environmental objectives 'Sustainable Forests' and 'A Rich Diversity of Plant and Animal Life', national and regional objectives should be fulfilled by seeking acceptance among the local population.

15.5. Benefits of economic activities to local people:

15.5.1. For the activities described above, what income or benefits do local communities (including men and women) derive directly from the site proposed as a biosphere reserve and how?

Tourism

The tourism industry generates a significant income for the area and creates employment. During the summer season of 2017, 120,000 visitors came to the Decorated Farmhouses of Hälsingland World Heritage Site and 200 events related to the World Heritage Site were arranged. In addition to the seven Hälsingland farms included in the World Heritage Site, of which three are situated in the planned biosphere reserve, a further approximately 40 Hälsingland farms are open to the public during the summer season.

During 2017, the project FIMS (Section 15.2.1) generated 3,300 overnight stays and a turnover of just over SEK 2.6 million. The number of anglers who bought fishing permits within the FIMS-project area increased from 112 in 2016 to 436 in 2017.

According to a study conducted by The Swedish Tourist Association and Novus, the walking trend continues to grow in Sweden. The study shows that almost a fourth of all Swedes prefer walking if they are having an active holiday in Sweden; walking is becoming a lifestyle. The main reason for Swedes to go walking is to spend time in the countryside. Recently, a cooperative was started with the purpose of creating multi-trails for walking, biking and motocross etc. in Hälsingland. During the candidature, the biosphere reserve organisation has contributed to the establishment of the cooperative.

The main objectives of the planned biosphere reserve (Section 13) include promoting a sustainable tourism industry based on the natural qualities and cultural values of the area.

Farming

Agriculture in the area generates local employment and access to locally produced food. The local environmental objectives of the municipalities include increasing the proportion of locally produced food in municipal kitchens (schools, care homes etc.). The increase of municipal purchase of locally produced food contributes to new enterprises and increase of income for local agriculture. The main objectives of the planned biosphere reserve (Section 13) include promoting development of local food production.

Forestry work

Forestry work generates employment and essential income for the area. Hälsingland is known for its good quality sawn timber; the tradition of refining forest raw material facilitates the production of high quality furniture, wooden interior fittings and special products for conservation of buildings. The parts of the tree that are not sawn into timber are sent, either to the pulp and paper industry, or to become bio-energy. The major industries of the area and a large proportion of small companies are engaged in the forestry industry; there are 200 timber-processing companies only in Hälsingland. Several sawmill industries are located in the planned biosphere reserve. One of the main employers of the area, Svenska Fönster with around 800 employees, produces wooden windows primarily from local timber. Every day, around 25 tonnes of processed timber leave the factory in Edsbyn.

Hydroelectric power, wind power, mining and quarrying

Hydroelectric power generates employment and financial profit for the area, for example by the running of the plant, renovation etc. Planned construction of wind farms would provide new opportunities for employment. Mining and quarrying also create employment.

Hunting and wildlife management

Within the area, the hunting of elk alone generates 100 tonnes of pure elk meat per year. Access to local elk meat contributes to a lower impact on the climate, primarily since consumption of beef is reduced. The actual value of the meat amounts to around SEK 40 million, while fees for hunting have a turn-over of ca SEK 15 million.

15.5.2. What indicators are used to measure such income or other benefits?

Indicators for estimating income from the tourist industry are described in Section 15.2.4. Acreage of farmland and meadowland is used as an indicator for the development of agriculture. The number of newly started companies indicates the development of the business environment.

15.6. Spiritual and cultural values and customary practices:

15.6.1. Describe any cultural and spiritual values and customary practices including languages, rituals, and traditional livelihoods. Are any of these endangered or declining?

Due to the industrialisation, urbanisation and secularisation of the latest decades, many of the earlier cultural and spiritual values have gradually lost their significance. During the twentieth century, the large-scale movement of people that occurred as a result of industrialisation and urbanisation, frequently broke up the old villages and people's sense of belonging together in the village. At the same time, secularisation was strong and is now predominant throughout Sweden. Nevertheless, in the Alfta and Edsbyn area, the influence of the Free Churches is still strong (Section 10.6). Christianity and Protestantism, along with secularisation, has meant that most traditional beliefs and folklore have been forgotten and can only be found in literature and archives.

The traditional lifestyle of living in large farmhouses and broad use of the landscape still prevail in the area. Even though the traditional use of summer farms (Section 9.1) only occurs to a lesser extent now, the old summer farm traditions are still fairly well-known in the area. Many of the old summer farms are now used as holiday cottages instead, or the land might be used for grazing. The tradition of spending a lot of time in the forest is still strong through outdoor recreation, picking berries, fishing and hunting etc. For example, the week of the elk hunt in the beginning of September is somewhat of a homecoming event for many people. The hunt brings people, with or without previous connection to the area, together on equal terms, regardless of gender, age and status. Earlier food traditions have lost their function but are kept up for festive occasions. Traditional crafts, folk music and folk dance still retain a considerable attraction in the area (Section 10.6).

Dialects of the area have been partially transformed. In the eastern parts of the area (Ovanåker, Alfta and Bollnäs), various Hälsingland dialects with roots in ancient Nordic languages are spoken to a certain degree, but the dialects have in part become mixed with Standard Swedish. The dialect, *Oremål*, occurring in the northern part of Rättvik Municipality (the dialect is difficult to understand for non-speakers) is no longer spoken to any great extent. According to informants, an odd mix of Forest Finnish (an east Finnish dialect) and *Oremål* was previously spoken in the northern parts of the area, between Ore, Los and Voxna. People in the planned biosphere reserve are highly interested in speaking and preserving their own dialects, which are often considerably wordy dialects.

The Forest Finnish population, who migrated to the area from Savolax in Finland during the seventeenth century (Section 9.1) are now completely assimilated into the Swedish population. Today, the Forest Finnish culture can still be discerned in the form of names of communities and other place names. Buildings that were typical of the Finnish culture, such

as smoke cottages, drying houses and saunas, still exist in the countryside, even if there are only a few left. There is still a living knowledge of Forest Finnish traditions in the area.

15.6.2. Indicate activities aimed at identifying, safeguarding, promoting and/or revitalising such values and practices.

The traditional cultural values of the area (e.g. food, clothing, music, buildings, interior design and objects) are brought to light and taken care of by the many local history societies (voluntary non-profit societies). A common point for all the local history societies is the interest in a certain place and its history, environment and people. Moreover, there are several specialised local associations that work with particular places or fields of knowledge; for example, Hälsinglands linförening (Hälsingland Linen and Flax Association). Traditional music and dancing is kept alive through groups of folk dancers and folk musicians. Every year, folk music gatherings are arranged in the involved Counties, where people who are interested in folk music and folk dancing meet. Folk music gatherings are also popular among tourists. Gävleborgs Fäbodförening, GFF, (Gävleborg Summer Farm Association) works at a broad level to preserve summer farm traditions and to develop the practice of summer farming. The association is attentive to conventions, quidelines and environmental objectives and intends to conduct the work in accordance with these. Knowledge of Forest Finnish customs are preserved by the network FINNSAM. The network arranges conferences and exhibitions, is compiling a research catalogue, studies genealogy of Forest Finns and organises educational journeys. In Ovanåker Municipality, there is a museum on the theme of Forest Finns (The Finn Forest Museum).

The County Administrative Boards work towards protecting and conserving material values and intangible values of the cultural heritage, making them accessible. County museums and Hälsingland's Museum work for the preservation of the traditional culture of the region displaying it to the public. Local museums, often run by the municipality, are located in Edsbyn, Bollnäs and Ljusdal. These museums work towards preserving and making the traditional culture of each municipality accessible. The municipalities further promote the cultural values of the area through tourist information offices. The long history of the area and the most tourist friendly parts of the cultural heritage are usually brought to attention, e.g. the decorated Hälsingland farmhouses.

The government has given the Swedish Hunting and Wildlife Management Association the responsibility for parts of the Swedish wildlife management; follow-up of plans and decisions, education of hunters and the public about hunting and wildlife management.

Local inhabitants play an important part too, when it comes to preservation of old and local traditions, such as dialects, food, crafts and summer farming. The inhabitants of Voxnadalen are greatly interested in this.

15.6.3. How should cultural values be integrated in the development process: elements of identity, traditional knowledge, social organizations, etc.?

Consideration for cultural values, cultural heritage and traditional values, and integrating these values into the development process of the planned biosphere reserve, is likely to strengthen local identity and social life. Traditional customs and cultural values, such as summer farming, crafts, folk music, folk dancing and folk art etc, can be integrated in the development process through village walks, courses, lectures and workshops, and by using them in the development of sustainable tourism. During the candidature, the biosphere organisation has, together with other organisations in the area, arranged village walks and seminars open to the public, on the topic of maintenance of old buildings, among other themes.

The Decorated Farmhouses of Hälsingland World Heritage Site (Section 10.6), already have a strong profile in the planned biosphere reserve. The World Heritage Site is integrated in the development process of the area, for example, in the sense that the buildings

are taken care of and maintained, and tourism associated with the farmhouses has grown (Section 15.2). In relation to the biosphere reserve candidature, a report has been written on archaeological sites and cultural environments in Ovanåker Municipality, which will be used in the planning processes of the municipality and will also be available to read for other people who are interested. Furthermore, a leaflet has been published about the Ovanåker district in prehistoric and mediaeval times, which has been disseminated to the schools of the area, local history societies and the tourist information office. Several of the archaeological sites of the area can be made more attractive to visit by improving accessibility e.g. clearance of vegetation, setting up information panels, leading walking trails past them.

Modern culture in the form of dance, music, art, theatre etc, should also be integrated in the development process with the purpose of stirring and engaging people, creating debate about current questions of sustainability.

15.6.4. Specify whether any indicators are used to evaluate these activities. If yes, which ones and give details.

Indicators to evaluate activity performed as part of the work of the biosphere reserve organisation need to be developed together with other involved parties. The County Administrative Boards supply data concerning acreage of semi-natural pasture and hayfields, which can be used as an indicator of the development of summer farms and the open cultural landscape. Statistics of tourism are supplied by the municipalities and can be used to evaluate the development of tourism in relation to the cultural values of the area.

16. LOGISTIC FUNCTION

16.1. Research and monitoring:

16.1.1. Describe existing and planned research programmes and projects as well as monitoring activities and the area(s) in which they are (will be) undertaken in order to address specific questions related to biosphere reserve management and for the implementation of the management plan (please refer to variables in Annex I).

The intention of the planned biosphere reserve is to actively support research, environmental education and demonstration projects, as well as to attract research projects to Voxnadalen that focus on sustainable development.

No universities are located in the planned biosphere reserve. The nearest universities are The University of Gävle (Gävleborg County), Dalarna University (Dalarna County) and Mid Sweden University (Jämtland and Västernorrland Counties). However, the universities are all within commutable distance from Voxnadalen, either by car or by public transport. They also offer the possibility of entering distance learning courses. Research is conducted at these universities within several fields that are of relevance for the primary objectives of the planned biosphere reserve (Section 13).

The University of Gävle

The University of Gävle (HiG) conducts research on built environments, with the goal of improving energy efficiency and increasing material efficiency in view of a transition to more sustainable and climate neutral energy systems.

The University of Gävle is taking part in the work of preserving and developing the Decorated Farmhouses of the Hälsingland World Heritage Site by promoting research on preservation and energy efficiency of the farm buildings. Tourist related matters are also included in the work. Another aim is to increase interest in the farmhouses by encouraging students to study the World Heritage Site in their independent projects.

The University of Gävle is renowned for its special competence within Geographical Information Systems (GIS) and is the only university in Sweden offering a postgraduate programme in Geospatial Information Science. Ovanåker Municipality has commenced a collaboration project with the University of Gävle (2017) with the purpose of building a digital tool (GIS-application) that takes climate changes into account, introducing modern climate neutral use of energy in the community planning of the municipality (local planning and structure planning). This work is conducted as a degree project (Section 19.6).

Ljusdal Municipality has prepared to receive students from educational programmes at the University of Gävle, offering paid internship. The first period of this cooperation between Ljusdal Municipality and the University of Gävle is in the spring of 2018.

In the field of biology, research is conducted on biological diversity, sustainable plant protection, ecology, physiology, plant-associated micro-organisms and insect communication. Subject didactic research is also conducted in this field. Further, research on sustainable fishing is conducted in collaboration with the Gävleborg County Administrative Board and people who work professionally with fishing.

Dalarna University

Dalarna University runs a knowledge platform at the Centre for Tourism and Leisure Research (*Centrum för besöksnäringsforskning*) for research motivated by the needs of the tourism industry. The aim is to strengthen the tourism industry, as well as to study the needs of the tourism industry. The research mainly deals with the development of tourist destinations, marketing of destinations, the tourist industry as a labour market and questions about sustainable development – primarily in rural areas and in small communities. Current research projects include subjects such as: 'Entrepreneurial Behaviour in Micro-Tourism Firms in Rural Areas', 'Career Paths and Mobility in the Swedish Tourism Industry', 'Forest-based Experiences' and 'Swedish Fishing Tourism – Positive Examples and Success Factors'.

Dalarna University carries out interdisciplinary research on systems for solar heating and solar power and combinations of storage systems at the Solar Energy Research Centre (*Centrum för solenergiforskning*). Research is performed on 'Energy Efficiency in Built Environments', focusing on timber construction and renovation with the purpose of energy efficiency. Both these research specialisations collaborate with industry and organisations. Master's Degree courses are offered, in connection with these research fields, within solar energy technology, building technology and energy technology.

Mid-Sweden University

Mid-Sweden University (MiUn) carries out specialised research within, among other subjects, tourism (The European Tourism Research Institute ETOUR) and development of new biobased and sustainable materials of cellulose fibres, i.e. forest-based raw materials (Fibre Science and Communication Network, FSCN).

These research centres are intended to act as arenas for collaboration with financiers and other interested parties. Current research within tourism research includes 'Slow adventures in Northern Territories' and 'Gastronomy and Creative Entrepreneurship in Rural Tourism'. The project 'Green Pro – Green Chemicals from Forest and Forest Products' is conducted at FSCN. Mid Sweden University also carries out research on many other fields of science such as biology.

Collaboration with Universities

Contacts have been established with the above-mentioned universities during the candidature for the biosphere reserve, with the purpose of identifying and promoting possibilities of collaboration and of attracting people who are interested in research work on the area. The following possible collaboration projects have been identified in dialogues between the biosphere reserve organisation and universities:

- Development of the tourism industry of the area based on the forest, rivers and the open landscape as recreation for various groups
- Use of the forest as an educational environment for university students and for integration of people newly arrived in Sweden
- Studies of the quality of water in rivers and streams, investigating possibilities for improvement and assessment during and after restoration work
- Development of GIS applications to create an overview and to map qualities of biotopes, or as a tool for sustainable community planning
- Continue the current research on the Decorated Farmhouses of Hälsingland World Heritage Site

• Research associated with the formation and development process of the biosphere reserve; for example, on conflicts concerning resources in the area (Section 17.2).

The following possible forms of collaboration have been identified during dialogues between the biosphere reserve organisation and involved universities:

- Inclusion of researchers representing one or several of the universities on the board of the biosphere reserve organisation (Sections 13 and 17)
- Student projects carried out on questions concerning the planned biosphere reserve at a Bachelor's, Master's or Doctoral level. The biosphere reserve organisation can contribute with contacts/networks of knowledge and possible financial support through project funding
- Locating student courses and excursions, concerning aspects of sustainability, to Voxnadalen
- Universities can contribute knowledge when courses, seminars and workshops etc. are held in Voxnadalen
- Dissemination of informative examples from the planned biosphere reserve through seminars and relevant courses at the university
- Dissemination of informative examples from research work on the planned biosphere reserve through the World Network of Biosphere Reserves (WNBR).

Other research work

Currently, The University of Gothenburg is conducting the interdisciplinary research project *Dekorerade interiörer i Hälsingegårdar – en holistisk studie av ett kulturhistoriskt Världsarv* 'Decorated Interior Design of Hälsingland Farms – a Holistic Study of a Culture Historical World Heritage Site'. The purpose of the study is to improve knowledge on the painted interior decoration of the Hälsingland farms, as well as on the decoratively painted furniture and patterned textiles. By studying paints, surface treatment and the underlying material of the objects that were decorated, understanding can be obtained of the material that was used and of manufacturing techniques. This can provide knowledge about eighteenth and nineteenth century trading of raw material and access to material. At the same time, the project elucidates how the objects should be handled and preserved in the best possible way. It is conducted in collaboration with local partners such as Hälsingland Museum, The Museum of Ljusdalsbygden, Bollnäs Municipality and the World Heritage Committee.

Other educational centres

The Predator Centre The Big 5 (*Rovdjurscentret De 5 Stora*) is an independent knowledge and information centre focusing on Sweden's large predators. Their goal is to be Sweden's leading communicators and conveyors of information about these questions. Apart from working with exhibitions, lectures, seminars and meetings, the centre also cooperates with researchers and the universities of the country; for example, regarding the feelings of fear people experience when it comes to these predators. The centre is based in Järvsö, just to the north of the planned biosphere reserve.

Hälsingland Education Association (*Hälsinglands utbildningsförbund*) is an association of local authorities formed by the three municipalities of Bollnäs, Nordanstig and Söderhamn. The association is intended as a motor for progression, as an advocate for education and as an arena for development. Hälsingland Education Association is part of UNESCO's network of vocational training (UNEVOC). The association offers a one-year adult upper secondary level education specialising in local and organic food production and sustainable small-scale farming.

Environmental monitoring

In Sweden, environmental monitoring of forests, water, air and other natural resources is coordinated at a national (Swedish Environmental Protection Agency), regional (The County Administrative Boards) and local (associations, municipalities) level. The National Inventory of Landscapes in Sweden, NILS, is part of the national environmental monitoring in Sweden. NILS is funded by The Swedish Environmental Protection Agency and it is carried out by The Swedish University of Agricultural Sciences (SLU). The purpose of NILS is to monitor the biological diversity of all Swedish land-based environments and to provide follow-up information for the Swedish national environmental objectives. Information is gathered for NILS through a combination of field surveys and interpretation of aerial photographs. Sampling for NILS is carried out in 631 quadrats (5 x 5 km) in a grid covering the entire country.

Regional environmental monitoring is organised by the County Administrative Boards. For the period 2015–2020, the environmental monitoring of Gävleborg County Administrative Board (the county where the major part of the planned biosphere reserve is located) is specifically engaged in the key topics of 'freshwater', 'health', 'environmental contaminants' and 'farmland'. The work concerning the key topic 'farmland' is focused on surveying the distribution and biological values of grasslands. The work of the County Administrative Board involves following up protected areas and the Conservation Programmes for Threatened Species and Habitats.

The Swedish National Forest Inventory is carried out by the Swedish University of Agricultural Sciences and is based on surveys of temporary and permanent sample plots in the forest. Within the planned biosphere reserve, there are around twenty areas containing 4–12 sample plots; an inventory of these is conducted every fifth year. Forest inventories are carried out by the Swedish Forest Agency of e.g. key biotopes, biological diversity and grazing damage of trees.

The Swedish Association for Hunting and Wildlife Management (*Svenska Jägareförbundet*) is organised partly as a network of local organisations and partly by regionally employed officials. The association conducts systematic observations of elk and predatory animals, spending 70,000 work hours within the area every year. Information on shot animals is collected annually in order to keep a check on hunted species and to obtain a rough estimate of the development of populations of game. Surveys of droppings of roe deer and elk are organised every other year and of large predators when needed (latest during 2017/2018). The association is the most highly engaged voluntary workforce in the surveying of Sweden's large predators.

The quality of the air in the area is monitored by East Sweden's Air Conservation Association (*Östra Sveriges Luftvårdsförbund*), which is a voluntary organisation including members of governmental authorities, municipalities and companies.

Control of receiving bodies of water is conducted by Ljusnan-Voxnan Water Conservation Association (*Ljusnan-Voxnans Vattenvårdsförbund, LVVF*) and concerns, for example, measurements of the content of nitrogen and phosphorus in lakes, rivers and streams in the area. Within the catchment area of the River Voxnan, there are 5 LVVF-sampling spots for control of receiving bodies of water.

Water regulation companies, The Swedish Meteorological and Hydrological Institute (SMHI) and LVVF, measure the water level in around ten of the lakes in the area. SMHI is in charge of meteorological measurements (Section 11.2).

Municipalities are responsible for assessing the quality of water at bathing places in lakes and rivers of the area. Local surveys of natural and cultural heritage values are arranged by the municipality, often in the form of projects. For example, Ovanåker, Bollnäs and Ljusdal municipalities have conducted a survey of the River Voxnan and its tributaries (2016–2017). The results from the survey are used to produce new municipal fish conservation plans. Ovanåker have also carried out a number of inventories of occurring species of birds, plants and cultural heritage remains in the Sässman Natura 2000 site. The results of the

inventory are presented in the form of a detailed landscape analysis (J. Hansen, 2014), which describes how values at Sässman should be conserved and developed.

Forestry companies carry out inventories in their own grounds. Valuable information about the environment and the state of species at a local level also comes from private persons, who are often engaged in voluntary associations.

16.1.2. Summarize past research and monitoring activities related to biosphere reserve management (please refer to variables in Annex I).

Previous research work on Voxnadalen is related to the cultural heritage and historical values of the area. An example includes research on the 15 years of processes and negotiations, resulting in a World Heritage Site nomination for the Decorated Farmhouses of Hälsingland in 2012. This has been described in a doctoral thesis presented at the Swedish University of Agricultural Sciences ('The Decorated Farms of Hälsingland in Transition – a Study of a World Heritage Process in Hälsingland', M Paju, 2012). Several Bachelor's and Master's degree projects, on various aspects of the World Heritage Site, have also been conducted, mainly at the University of Gävle but also at other universities in Sweden.

The Forest Finnish settlement in northern Sweden, including Voxnadalen, as well as the development and current conditions of summer farming have been described in several doctoral theses and books (Section 19.6). Various archaeological excavations have been conducted in Voxnadalen, for instance, of Stone Age settlements and Iron Age burials.

Previous research work conducted at the mentioned universities, along with national, regional and local environmental monitoring, deal with the topics described in Section 16.1.1.

16.1.3. Indicate what research infrastructure is available in the proposed biosphere reserve, and what role the biosphere reserve will play in supporting such infrastructure.

Infrastructure and other resources for research and environmental monitoring are available at the above-mentioned universities, the County Administrative Board and at The Predator Centre The Big 5.

16.2. Education for sustainable development and public awareness:

16.2.1. Describe existing and planned activities, indicating the target group(s) and numbers of people involved (as "teachers" and "students") and the area concerned.

In order to promote sustainable development, education is carried out in the area through teaching at schools, focused authority work and through the commitment of local companies and associations.

A few of the schools in the area are connected to the national communication platform *Skogen i skolan* (the 'Forest at school'). The pedagogic idea of the 'Forest at School' project is to link theory with practice in order to enhance the interest of teachers and children to know more about forests. Outdoor pedagogics and use of 'School Forests' near the school are important tools in this work. Within the planned biosphere reserve, there are School Forests in the communities of Los, Viksjöfors and Edsbyn.

During the biosphere reserve candidature, outings have been arranged to the Eco Park at Grytaberg, for both school children and the public, by Ovanåker Municipality in collaboration with the forestry company, Sveaskog, the Swedish Society for Nature Conservation and the Predator Centre The Big 5. The purpose is to educate children and adults about questions concerning the forest and to inspire people to spend time outdoors in the local area. Every year, Region Gävleborg and Region Dalarna arrange a three-day long conference for young people, *Miljötinget*, ('The Environmental Convention'). *Miljötinget* is oriented towards young

people at school (aged 13–18), giving 300 school pupils the chance to take part each year. The aim is to increase their knowledge of the environment and of the climate, as well as to provide them with tools to increase their influence in society. Ljusdal Municipality hosted *Miljötinget* in 2017.

Rovdjurscentret De 5 Stora (The Predator Centre The Big Five) arranges a 'Predator School' for school children free of charge. In the predator school, the children learn about Sweden's large predatory animals and the relationship between humans and these animals. The Predator Centre also runs a web-based Predator School.

The work of the authorities

Guidance for farmers of the area is provided by the County Administrative Boards among others. The County Administrative Boards run the projects *Greppa näringen* (Focus on Nutrients), *Ekologisk produktion* (Organic Production) and *Ett rikt odlingslandskap* (A varied Agricultural Landscape). The aim of the 'Focus on Nutrients' project is to reduce leaching of nutrients and impact on the environment.

The work of companies

The regionally based (Gävleborg County) business network *Företagare för Miljön* (Businesses for the Environment) is a collaborative organisation for sustainable, climate friendly and energy efficient business development, looking to the needs of small and medium-sized businesses. The network is intended to stimulate, support and rouse environmental awareness and attention to energy matters through inspiration meetings and education. During 2016, the network also trained local ambassadors.

Voluntary work

Voluntary organisations in the area are engaged in preserving and promoting natural values and the cultural heritage of the area. Local and regional sections of the Swedish Society for Nature Conservation arrange forest outings and lectures, and educate private persons in surveying forests with high natural value. Each occasion attracts 10–30 people of all ages.

The Swedish Association for Hunting and Wildlife Management (*Svenska Jägareförbundet*) provides education in questions concerning handling of meat, hunting ethics, supervision of the hunt, safety, shooting and sustainable wildlife management.

In which way can a Biosphere Reserve be a supplement to existing activities?

The planned biosphere reserve intends to support current and new educational activities that promote sustainable development in Voxnadalen, for example by:

- Training Biosphere Ambassadors. The five existing biosphere reserves in Sweden have successfully trained Biosphere Ambassadors. The planned biosphere reserve intends to follow their example and thus be inspired by the positive results of the other biosphere reserves. The planned training of Biosphere Ambassadors is oriented towards the inhabitants but also towards local companies. A plan for the training of Biosphere Ambassadors will be included in the Developent Plan (Section 17.4).
- Arranging lectures, workshops and theme days. The planned biosphere reserve intends to be a neutral and inclusive arena for the collaboration of the many interested parties in the area (Section 13). For example, this can be carried out by arranging workshops that bring different interested parties together over a certain theme. As part of the biosphere reserve candidature, a theme day on the use of outlying land was arranged in the Våsbo Fäbodar Summer Farm cultural heritage reserve. Eighty people interested



Figure 16.1: A theme day on the use of outlying land was arranged in the Våsbo Fäbodar Summer Farm cultural heritage reserve. Eighty people interested in summer farming, local food production and conservation of the open and biodiverse cultural landscape assembled for the day. Photography: Fia Johannessen

in summer farming, local food production and landscape conservation assembled for the day, Fig. 16.1.

16.2.2. What facilities and financial resources are (or will be) available for these activities?

The municipalities, Region Gävleborg and the County Administrative Boards provide a range of supportive functions that can be used in communication work. The Predator Centre The Big 5 have premises and other infrastructure available for education in relation to questions concerning predatory animals. Local associations can provide guidance on their specific fields of knowledge and local knowledge at outdoor events and excursions.

This work may partially be financed through the biosphere reserve organisation's core funding (Section 17.4.11). The biosphere reserve organisation will be applying to the Government, Region or Trusts etc. for various forms of project funding.

16.3. Contribution to the World Network of Biosphere Reserves:

16.3.1. How will the proposed biosphere reserve contribute to the World Network of Biosphere Reserves, its Regional and Thematic Networks?

The contribution of Voxnadalen to the World Network of Biosphere Reserves comprises a region that centres around the use of the forest, flourishing lakes and streams, open farmland and a unique natural and cultural heritage in the form of summer farms and the Decorated Hälsingland Farmhouses World Heritage Site.

Currently, there are relatively few biosphere reserves that are located in northern Europe and the fertile parts of the Taiga. Voxnadalen belongs to a region where the use of ecosystem services generated by the forest is a vital part of the economy and growth of the area, in a historical and contemporary perspective. There is a long tradition here of refining raw material from the forest, as well as a substantial knowledge of handling various forms of

biomass. In reference to the rich access to high quality timber (Hälsingland pine, Fact file 7), Voxnadalen possesses favourable prospects of continuing development within the field of bio-economy, thus contributing useful examples to the World Network of Biosphere Reserves. The extensive and unlimited access to uninhabited quiet woodlands provides excellent opportunities of illuminating the multitude of ways of living on what the forest provides. This can be done by showing the values of the forest in various outdoor-experience contexts and by developing business models for commercial use of the forest as a resource for e.g. eco-tourism.

In the work of restoring waterways that were cleared for log driving, the vision of the planned biosphere reserve is to be a leading organisation in integrated cooperation between nature conservation, heritage environment management and the tourist industry, with the aim that the work should be conducted on equal terms. In regard to the current work of promoting recreational fishing tourism in the area (FIMS, Section 15.1), the planned biosphere reserve can contribute useful examples that link together water and fish conservation, recreational fishing and rural development.

Summer farms are a unique core value of the planned biosphere reserve. Today, most of the summer farms are no longer in traditional use, although knowledge and traditions of use of the outlying land still exist. By making use of the competence and tradition of using outlying land in Voxnadalen, a natural and cultural heritage that is unique for the area can be conserved, developed and brought to life. In this work, the planned biosphere reserve hopes to contribute positive examples of rural development and the collaboration between nature conservation, heritage environment management, landowners, farmers, tourism and people who work with food.

The historical use of the landscape has shaped the entire area, from the farmland of the River Voxnan valley to the forest settlements, summer farms and the decorated Hälsingland farmhouses, making the area unique. The World Heritage Site is concerned with the decorations and interior design of the buildings. Designation as a biosphere reserve would provide the opportunity of strengthening the area as a whole, by accentuating natural and cultural heritage values that originate in the utilisation of land and forest. The designation of decorated Hälsingland farmhouses as a World Heritage Site illustrates the positive experiences that people have of preserving as well as developing earlier traditions through successful collaboration.

The planned biosphere reserve hopes to provide positive examples for the benefit of the World Network of Biosphere Reserves and other relevant thematic networks (e.g. EuroMAB and NordMAB). During the candidature, the biosphere reserve organisation has already participated in several network meetings with other biosphere reserves in Sweden (e.g. national workshops and committee conferences) as well as internationally (e.g. NordMAB 2016). Furthermore, Voxnadalen hosted the annual workshop of Biosphere Programme Sweden in 2015.

16.3.2. What are the expected benefits of international cooperation for the biosphere reserve?

One of the most important benefits of international cooperation for the area is the exchange of knowledge, experience and positive examples for sustainable development – among people and biosphere reserves.

Examples of benefits from international collaboration for Voxnadalen, and exchange of experience with other biosphere reserves, include dealing with the issue of interaction between humans and large predators, as well as the development of a sustainable tourist industry associated with the forest and with water.

The intention of the biosphere reserve is to contribute to existing national and international networks e.g. NordMAB and EuroMAB. Designation as a biosphere reserve would also set the Decorated Farmhouses of Hälsingland World Heritage Site into a context in

which both are able to strengthen each other and contribute to each other's development.

Universities, businesses and entrepreneurs within reach of the area are also provided a further channel for dissemination of research results and to establish national and international collaboration/contacts.

16.4. Internal and external communication channels and media used by the biosphere reserve:

16.4.1. Is (will) there (be) a biosphere reserve website? If yes, what is its URL?

Website url: www.voxnadalen.org

16.4.2. Is (will) there (be) an electronic newsletter? If yes, how often will it be published?

An electronic newsletter is sent out to subscribers and is published on the website. The newsletter was issued twice during the first year in 2015. If the area is designated as a biosphere reserve, the aim is to publish the newsletter twice a year.

16.4.3. Does (will) the biosphere reserve belong to a social network (Facebook, Twitter, etc.)?

Facebook: www.facebook.com/biosfarivoxnadalen. Instagram: @Voxnadalen and #biosfarvoxnadalen.

17. GOVERNANCE, BIOSPHERE RESERVE MANAGEMENT AND COORDINATION

17.1. Management and coordination structure:

17.1.1. What is the legal status of the biosphere reserve?

The biosphere reserve will be subject to general Swedish legislation and so will not be covered by any national laws or regulations specific to the biosphere reserve. However, parts of the biosphere reserve will be covered by special conservation orders (Section 17.1.2).

17.1.2. What is the legal status of the core area(s) and the buffer zone(s)?

The legal status of the core areas and buffer zones has been set out in detail in Section 9.3. In summary, the legal status of the core areas and buffer zones is regulated by the Swedish Environmental Code (*Miljöbalken*) and/or the Heritage Conservation Act (*Kulturmiljölagen*).

17.1.3. Which administrative authorities have competence for each zone of the biosphere reserve (core area(s), buffer zone(s), transition area(s))?

Section 9.3 includes a detailed description of the authorities responsible for managing all or part of the biosphere reserve. In summary, the municipalities are responsible for planning how the area's land and water resources are used, while the County Administrative Boards in the two counties involved (Gävleborg and Dalarna) are responsible for the management of all the core areas in the biosphere reserve. The Swedish Forest Agency has responsibility for the management of any forest-related issues in the buffer zones and the transition area.

17.1.4. Clarify the respective competence of each of these authorities. Make a distinction between each zone if necessary and mention any decentralized authority.

Core areas

The County Administrative Boards have full jurisdiction in terms of the management of Hamra National Park and its nature reserve. The Boards also have overall responsibility for the Natura 2000 sites and the Våsbo Fäbodar Summer Farm cultural heritage reserve. The Decorated Farmhouses of Hälsingland World Heritage Site is managed by the World Heritage Council (Section 17.1.7).

Buffer zones

The County Administrative Boards have official responsibility for parts of the buffer zones. The steps to be taken to uphold national interests in respect of nature conservation, outdoor recreation or heritage environment conservation are clarified during permit application processes. As part of any process, consideration must be given as to whether or not the proposed development, e.g. a new windfarm, will enable the national interest to be upheld. If the requirements of the national interest are not met, the state can intervene through the

County Administrative Board, irrespective of whether the proposed development relates to land within or outside the area of national interest itself. In the case of woodland nature conservation agreements, e.g. for the Eco Park at Grytaberg, each individual agreement specifies what forestry activity is permitted.

The transition area

Each individual municipality has a 'planning monopoly' in respect of the use of land and water (Section 9.3). County Administrative Boards oversee historic buildings, churches and ancient monuments and remains. The Swedish Forest Agency is responsible for overseeing and investigating forest-related issues. Any landowner wishing to fell trees must submit an application to the Swedish Forest Agency, and approval must be granted before felling can take place.

17.1.5. Indicate the main land tenure (ownership) for each zone.

Core Areas

50% state-owned 45% commercially-owned 5% privately-owned

Buffer Zones

60% commercially-owned 40% privately-owned

The Transition Area

70% privately-owned 30% commercially-owned

17.1.6. Is there a single manager/coordinator of the biosphere reserve or are several people in charge of managing it? If one manager/coordinator, who designates and employs him/her (national authorities, environmental administrative agency, local authorities)?

The Voxnadalen Biosphere Reserve body that will manage the UNESCO remit following official designation is coordinated by a Biosphere Coordination Office, currently consisting of two employees, including one Coordinator – 1.6 posts in total. The Biosphere Coordination Office staffs are employed by Ovanåker Municipality.

17.1.7. Are there consultative advisory or decision-making bodies (e.g., scientific council, general assembly of inhabitants of the reserve) for each zone or for the whole biosphere reserve?

The authorities and other bodies with an advisory and/or decision-making role in respect of all or part of the biosphere reserve are as follows:

Municipalities and County Administrative Boards The municipalities have an important advisory function in the management of issues relating to areas of national interest. The County Administrative Boards also provide advice in this context to the municipalities.

- World Heritage Council The World Heritage Council is responsible for the management of the Decorated farmhouses of Hälsingland World Heritage Site. The Council comprises the County Governor, Gävleborg County (Landshövdingen Gävleborgs Län) (chair); the owners of the World Heritage Site farmhouses; Bollnäs, Ljusdal, Ovanåker, Söderhamn, Hudiksvall and Nordanstig municipalities; Gävleborg County Administrative Board (Länsstyrelsen Gävleborg); Region Gävleborg; Gävleborg County Museum (Länsmuseet Gävleborg); Hälsingland Museum and the University of Gävle (Högskolan i Gävle).
- Local community councils and associations There are a large number of volunteerrun local community councils and associations in Voxnadalen working to keep rural areas alive and to promote the interests and well-being of local residents. Community associations and councils may have an advisory role in that they sometimes contribute to consultations relating to their interests. They also often organise social activities to create a sense of well-being and community.
- Local interest groups The area is home to a large number of interest groups operating
 on a voluntary basis. These sometimes contribute to consultations relating to their
 interests and therefore have an advisory role in various decision-making contexts.
 Some interest groups have special expertise that means they are consulted about
 various municipal projects.
- Voxnadalen Biosphere Reserve The body that will manage the biosphere reserve as a whole and its input into the Man and the Biosphere Programme global strategy is described in detail in Section 17.1.8.

17.1.8. Has a coordination structure been established specifically for the biosphere reserve?

A Steering Group (Section 13.4) was set up in 2014 at the start of the biosphere reserve candidacy process as part of the Biosphere Candidate Voxnadalen project. The group's role has been to lead and support the work of preparing an application for biosphere reserve status. As part of this, the group worked up a proposal for an organisational structure for the biosphere reserve, which was launched in April 2018 in conjunction with the handover from the Steering Group to the initial biosphere reserve Management Board (Section 13.3).

Figure 17.1 shows Biosphere Reserve Voxnadalen's organisational structure. The task of this body is to coordinate and progress the work on the biosphere reserve and to manage the UNESCO remit that comes with an award of biosphere reserve status. The various functions shown in Fig. 17.1 are described below:

- Management Board The organisation's Management Board is based on representation
 from a broad range of stakeholder organisations (Section 13.3). Each organisation is
 voted in for a two-year period, and each individual organisation appoints its own
 representative to the Board. The Board will meet minimum four times a year and
 will make the ultimate decisions in respect of the biosphere reserve's development
 and operational plans and its allocated funds. The organisation's statutes govern the
 composition of the Board and its decision-making processes (Annex III).
- Annual open meeting An open annual meeting will give members of the public, including stakeholders not represented on the Board, an opportunity to give their views on the composition of the Board (applies to private/voluntary sector stakeholders), its development plans and activities. The general public thus has an advisory role in respect of the Board.

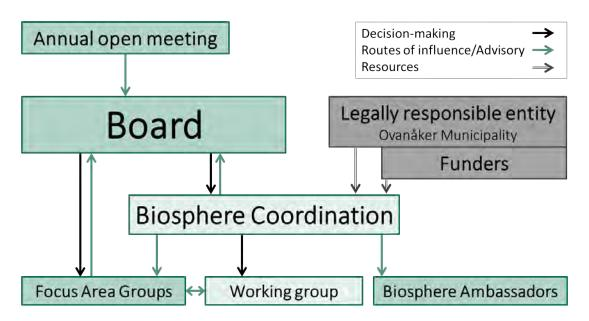


Figure 17.1: Voxnadalen Biosphere Reserve's organisational structure.

- Ovanåker Municipality The municipality is the legal owner and core funder of the biosphere reserve. Funding is in the form of direct financial contributions and support for the Biosphere Coordination Office (e.g. personnel and payroll administration, premises and IT support). Ovanåker Municipality is represented on the organisation's Board, but does not have a majority and has no decision-making powers of its own.
- Funders The Swedish Environmental Protection Agency and Ljusdal and Bollnäs municipalities contribute to the Biosphere Office's core finances by providing annual funding. The municipalities also provide staff for the Working Group.
- Biosphere Coordination Office The organisation's various functions and the biosphere reserve's day-to-day, practical work will be coordinated by a Biosphere Coordination Office that currently consists of two employees, including one Coordinator. The Biosphere Coordination Office staff are employed by Ovanåker Municipality.
- The Working Group The Working Group will be responsible for preparing material to support the Board's decision-making and will support and act as a sounding board for the Coordinator. The Group will also function as the Board's nominations committee, basing its recommendations on comments received from stakeholders and the general public. The Group will be staffed by officers from Ovanåker, Ljusdal and Bollnäs municipalities.
- Focus Area Groups Project activity focusing on the three focus areas (Section 13.2) will be undertaken by special Focus Area Groups. The Groups will be dynamic, their make-up depending on the specific project being run at any given time, and members will be drawn from a wider group of stakeholders than the Board. The work of the Focus Area Groups will be coordinated by the Biosphere Coordination Office and by designated individuals from the Board.
- Biosphere Ambassadors Biosphere Ambassadors will be tasked with raising awareness of the Voxnadalen Biosphere Reserve and encouraging engagement. The role is voluntary, and training will be provided by the Biosphere Coordination Office.

17.1.9. How is the management/coordination adapted to the local situation?

The proposed biosphere reserve will be officially managed by several parties and there are several special-interest organisations active in Voxnadalen, and so the composition of the Board has been devised to reflect this. The member organisations of the Board (Section 13.3) also mirror the three focus areas (Section 13.2).

Since municipalities, authorities, companies and special-interest organisations are already working in various ways to promote a society that is environmentally, socially and financially sustainable, it is not the task of the biosphere reserve to develop a new sustainability strategy of its own. The reserve will instead aim to:

- Inspire residents, companies and organisations to take action for environmentally, socially and financially sustainable community development
- Act as a broker between new and existing ideas, initiatives and projects that help develop a sustainable community and break down silo mentalities
- Lead projects and processes that individual players are unable or have no mandate to run themselves
- Provide a forum by acting as a neutral hub for collaboration for and by local stakeholders

17.1.10. Is there a procedure for evaluating and monitoring the effectiveness of the management?

The official management of the biosphere reserve, which will mainly be the responsibility of the municipalities and the County Administrative Boards, will be governed by the principles of administrative law. The effectiveness of the authorities will in turn be reviewed and evaluated by the Swedish National Audit Office (*Riksrevisionen*).

Work undertaken by the biosphere reserve body itself (Fig. 17.1) will be the subject of a public annual operational report. A more comprehensive review of the organisation's work will be undertaken for the 10-yearly evaluation required by UNESCO. Criteria and indicators for the evaluation of the organisation's work and effectiveness will be detailed in Voxnadalen Biosphere Reserve's five-year development plans (Section 17.4).

17.2. Conflicts within the biosphere reserve:

17.2.1. Describe any important conflicts regarding the access or the use of natural resources in the area considered (and precise period if accurate). If the biosphere reserve has contributed to preventing or resolving some of these conflicts, explain what has been resolved or prevented, and how this was achieved for each zone.

Use of the forest

The major natural resource in the area is forest. The forest has an important role to play in ending society's dependence on energy from fossil fuels and replacing the latter with renewable resources. The climate benefits this can bring will help to meet the national environmental objective of 'Reduced Climate Impact'. At the same time, more intensive use of the forest, shorter rotation periods and use of non-indigenous but faster-growing species of trees (e.g. lodgepole pine) will conflict with the national environmental objective of 'Sustainable Forests' that seeks to achieve greater biodiversity.

There have also been conflicts of interest between the need to protect species and their habitats, in line with the Swedish Species Protection Ordinance (Section 9.3), and the right of an individual landowner to use/fell their forest. In one notable case from Hälsingland, five

landowners were refused permission by the Swedish Forest Agency to fell a total of 29.5 ha of forest, without financial compensation. The proposed felling was halted due to the presence of the Siberian jay (*Perisoreus infaustus*, LC), which is protected by the EU Habitats Directive and the Species Protection Ordinance (Section 9.3). The matter is currently the subject of a legal review. This case has contributed to the heated debate that sometimes flares up between the Swedish forestry sector and the environmental movement around forestry, the rights of landowners and species protection.

There is increasing recognition of the forest's social values, i.e. the values created by people's own experiences of the forest. Many people feel that even-aged stand management, especially in the case of clear-felling when a whole stand is harvested at the same time, diminishes a forest's aesthetic and social values. Planned forestry activity that means a forest is no longer considered attractive may lead to conflict with the interests of those taking part in outdoor recreation activities and wilderness tourism businesses.

River Voxnan, hydropower and fishing

The major expansion of hydropower in Sweden took place mainly during the first half of the 20th century. Several hydropower stations are still operating today on the basis of permissions granted under the 1918 Water Act, which means that they are not always fully environmentally compatible. Opposition to hydropower comes chiefly from the recreational fishing sector and those involved in other outdoor activities, as the dams block migration routes for fish and fish risk being sucked into the turbines and killed. In addition, the artificial regulation of water, dictated by electricity needs, has a negative impact on the whole ecosystem. The Voxnan east of Runemo is covered by an area of national interest for energy supply and is part of the national hydropower plan. However, the national interest conflicts with Ovanåker Municipality's investment in rural development and fishing tourism, as further expansion of hydropower is likely to lead to the loss of good fishing waters.

Reinstating watercourses cleared for log driving to promote ecological values can conflict with the heritage value of the remains of the log-driving activity. While the reinstatement of such watercourses improves conditions for living organisms, it also removes the traces of a shared cultural heritage site that illustrates the basis of the history and fortunes of the area.

The interests of the tourism industry may also be affected if watercourses previously cleared for log driving are reinstated. For example, returning large stones and boulders to the water may make canoeing more difficult. However, a watercourse with a more natural flow may be more interesting for canoeists, for example if they gain access to tributaries that have previously been closed off.

Spread of major predators

All Sweden's major predators can be found in the middle region of the country. The presence of predators can give rise to various conflicts of interest, and there is an extremely polarised debate in Sweden around the spread of predators, in particular the re-establishment of the wolf. Some people want to significantly reduce, or eradicate, the Swedish wolf population, while others want to allow wolves to flourish. Poaching of wolf and other major predators are occurring in the area.

The various conflicts of interest that arise in relation to the spread of major predators include concerns about predators attacking domestic cattle and dogs used for hunting. Some hunters also see the major predators as competitors for the wild game that is permitted quarry. The presence of predators in a forest may also be off-putting to some potential visitors. In 2013, the Swedish Parliament decided that concentrations of predators should be reduced where they are highest and that the population of wolves should be 170–270 in total. The difficulties experienced by the authorities in achieving these targets have led to further polarisation in the conflict.

Expansion of wind power

There are differences of opinion around a proposed expansion of wind power just outside the south-eastern section of the proposed biosphere reserve, as some groups feel it will have a negative impact on the landscape and local birdlife.

Successful conflict management – an example from the biosphere reserve

In winter 2010-2011, trees were felled along the Voxnan within the Sässman area Natura 2000 site (Section 7.4). The Sässman area is also an area of national interest for nature conservation and a consultation area under the Swedish Environmental Code (Section 9.3). The felling was reported to the relevant administrative authority (Gävleborg County Administrative Board/ Länsstyrelsen Gävleborg), who in turn reported a suspected offence to the police.

It became clear from the incident that there was lack of knowledge about the specific rules that applied to the individual landowner in the area concerned, leading to worry and frustration. As a result, Ovanåker Municipality and the Federation of Swedish Farmers (LRF) invited all the area's landowners on a field visit. They were joined by representatives from Gävleborg County Administrative Board, the Swedish Society for Nature Conservation (SNF) and the Maskinringen company. The visit facilitated constructive conversations both about what had happened and about the challenges in the area and potential developments.

Following on from this, Ovanåker Municipality successfully applied for project funding to carry out a detailed landscape analysis of the Sässman area (completed in 2014) in order to conserve and develop the area and establish the basis on which it is to be used and managed. The analysis was undertaken in close consultation with users of the area and relevant special-interest organisations (the LRF, SNF, Swedish Forest Agency and Gävleborg County Administrative Board).

17.2.2. If there are any conflicts in competence among the different administrative authorities in the management of the biosphere reserve, describe these.

The biosphere reserve is officially managed through a well-functioning partnership between the constituent municipalities and the public authorities (the County Administrative Boards, the regions and the Swedish Forest Agency).

17.2.3. Explain the means used to resolve these conflicts, and their effectiveness.

Use of the forest

The Swedish Forest Agency has been holding local meetings for companies in the forestry sector on an annual basis for several years. The Agency uses the meetings to present information on its work on production and nature conservation and to provide an annual update of news and plans. The companies are also given an opportunity to describe their own work on production and nature conservation. One common focus for the meetings is an exchange of views on how the forestry sector's shared objectives for various habitats (Section 14.2.4) apply in practical terms to forestry activity. Attendees also discuss the Agency's 'dialogue project', which involves field visits in conjunction with felling applications and post-felling feedback.

Increased allocations of funding for the protection of particular sites, e.g. nature reserves, has made it easier for the County Administrative Boards to acquire areas that need protection. Since the start of the 2000s, there has also been a national debate about forestry methods that avoid clear-felling. The use of these methods means the ground is not left bare and so the forest feel is retained. One advantage of this is that the structure of older forest remains intact, which is better for species associated with these environments and also for preserving the forest's social values.

River Voxnan, hydropower and fishing

Various types of restorative work in the area's watercourses is undertaken by the municipalities and the County Administrative Boards and by volunteers from fishery conservation area associations. Recently, large areas of the Voxnan and its tributaries have been surveyed to assess the ecological qualities of the watercourses and the number of obstacles to migration, with the results being used to draw up new municipal water and fisheries conservation plans. This work forms part of the Development Plan for Fishery Resources and Water Conservation in the Ljusnan-Voxnan Catchment Area (*Utvecklingsplan för fiskresursen och vattenvård i Ljusnan-Voxnans avrinningsområde*), a joint project of Bollnäs, Ljusdal and Ovanåker municipalities.

Hydropower installations with permits dating from the 1918 Water Act may be re-examined in line with new provisions in Swedish environmental legislation. Where there are plans to reinstate watercourses cleared for log driving, consultation with the heritage environment conservation section of the County Administrative Board is mandatory. For any activity impacting watercourses, it is important that all the stakeholders concerned (hydropower, nature conservation, heritage environment conservation and tourism, etc.) are involved at an early stage in the decision-making process so that they are aware of each other's views. In this context, the biosphere reserve can play an important role as a neutral forum (Section 13).

Spread of major predators

The County Administrative Board is responsible for the management of major predators in accordance with a regional management plan. The management plan is drawn up with the assistance of a wildlife management delegation comprising representatives from amongst the residents of the county. In addition to politicians, Gävleborg County's delegation comprises stakeholders from summer farming, the forestry industry, nature conservation, outdoor recreation, agriculture and hunting. The plan sets out how the County Administrative Board is to achieve its political aims in respect of predators, i.e. a favourable conservation status and a viable long-term population. The County Administrative Boards have management responsibility for surveys, preventive measures (e.g. putting up predator secure fences), overseeing hunting and monitoring unlawful hunting. The Boards also provide briefings on larger predators and deal with cases of injury to domestic animals. In addition, they are authorised to make decisions on protective hunting and licensed hunting and pay compensation to the owners of domestic animals injured by predators.

The Predator Centre The Big 5 (*De 5 Stora*) provides extensive information about the major predators and how they interact with humans. Its vision is to be the best provider of information on these issues in Sweden.

Expansion of wind power

The installation of wind turbines requires a permit under the Swedish Environmental Code (Section 9.3), and an application for a permit must include an Environmental Impact Assessment (miljökonsekvensbeskrivning, MKB). Under the terms of the Swedish Environmental Code, anyone proposing to engage in any activity requiring a permit must consult with the County Administrative Board, the municipality, any individuals who may be particularly affected by the activity and the general public.

In its Thematic Structure Plan "Wind power and large unexploited areas" (*Vindkraft och stora opåverkade områden*), Ovanåker Municipality has designated an area (a 'large unexploited area', SOO; Section 9.3 that must be protected as far as possible from any activity that may significantly impact the unbroken nature of the landscape (e.g. expansion of wind power, establishment of major roads or quarries).

17.3. Representation, participation and consultation of local communities:

17.3.1. At what stages in the existence of a biosphere reserve have local people been involved: design of the biosphere reserve, drawing up of the management/cooperation plan, implementation of the plan, day to day management of the biosphere reserve? Give some specific examples.

The consultative process used during the process of developing the biosphere reserve has been detailed in Section 13.4.

17.3.2. Describe how the local people (including women and indigenous communities) have been, and/or are represented in the planning and management of the biosphere reserve (e.g., assembly of representatives, consultative groups).

The consultative process used when developing the biosphere reserve, and which has been detailed in Section 13.4, involved local people in a variety of ways. For example, the Steering Group for the Biosphere Candidate Voxnadalen project (Section 13.4) includes local, elected municipal politicians who represent the interests of the residents of the municipality. Elected local politicians also sit on the new Management Board that was launched in April 2018 (Section 13.3).

The membership organisations on the biosphere reserve Board represent the various interests of their members, i.e. groups of local residents. Through the involvement of the Federation of Swedish Farmers (*Lantbrukarnas Riksförbund*), the *Mellanskog* forest owners' association, the Swedish Society for Nature Conservation (*Naturskyddsföreningen*), the Swedish Association for Hunting and Wildlife Management (*Svenska Jägareförbundet*) and the Swedish Association of Summer Farmers (*Föreningen Sveriges Fäbodbrukare*), the interests of landowners, the agriculture and forestry sectors, hunters and wildlife wardens, summer farmers, and those with a general interest in nature conservation are all represented in the processes that are taking the work forward. In addition, the biosphere reserve's open annual meeting will give local people the opportunity to put forward their views and ideas about the composition of the Board, development plans and activities etc. (Section 17.1.8).

17.3.3. Describe the specific situation of young people in the proposed biosphere reserve (e.g., potential impacts of the biosphere reserve on youth, consideration of their interests and needs, incentives to encourage them to participate actively in the governance system of the biosphere reserve).

Young people aged 0 to 25 comprise approximately 27% of the population of the area. Region Gävleborg has the highest level of youth unemployment in Sweden, reaching 14.5% within the biosphere reserve. There is no post-secondary education and training in the biosphere reserve itself. However, the University of Gävle and Dalarna University (Section 16) are within commuting distance either by public transport or by car. Both institutions also offer several online and web-based distance-learning programmes. Young men are more likely to stay in the area, while a higher proportion of young women leave. The biosphere reserve's vision 'Voxnadalen – a significant part of the world' (Section 13) aims to highlight and enhance the unique assets of the biosphere reserve and to promote the vitality of its rural areas, thus making Voxnadalen an attractive place in which to live and work. If the biosphere reserve is successful in this, young people may see the potential of staying in the area or returning after completing studies elsewhere, which would be a positive demographic development. With the area seen as more attractive, the various local employers will find it easier to attract people with sought-after professional skills who perhaps did not have a previous connection with the area.

The main means of communicating and interacting with young people in the biosphere reserve is through the local compulsory schools. The Biosphere Candidate Voxnadalen project has included activities aimed at children, school pupils and/or whole families in partnership with local stakeholders. For example, in September 2017 the Biosphere Coordination Office, the Sveaskog forestry company and the Swedish Society for Nature Conservation organised two forest days at the Eco Park at Grytaberg, one targeted at school classes (10–12 years old) and the other at families. The aim of the days was to teach the children and families about forests and forestry, to raise the profile of the Eco Park at Grytaberg as a destination and to increase awareness of the application for biosphere reserve status. Similar activities taking place in partnership with various organisations will be an important part of the work of engaging children and young people in the work of developing the biosphere reserve.

There is currently no young person on the biosphere reserve Board, but this may be an objective for the future. Older young people will also be able to get involved with the biosphere reserve as Biosphere Ambassadors (Section 16).

17.3.4. What form does this representation take (e.g., companies, associations, environmental associations, trade unions)?

The representation of local people and various stakeholders in the biosphere reserve organisation has been detailed in Sections 13.3, 13.4 and 17.1.8.

17.3.5. Are there procedures for integrating the representative body of local communities (e.g., financial, election of representatives, traditional authorities)?

The representation of local people and various stakeholders in the biosphere reserve organisation has been detailed in Sections 13.3, 13.4 and 17.1.8.

17.3.6. How long-lived are consultation mechanisms (permanent assembly, consultation on specific projects)? Make a complete description of this consultation. What are the roles of involved stakeholders compared to the role of the biosphere reserve?

Consultation on the formulation of the actual application for biosphere reserve status took place between January 2014 and January 2018 (Section 13.4). An open, annual meeting will allow residents and other stakeholders without a position on the Board to put forward their views on the general development of the biosphere reserve, the composition of the Board, development plans and activities (Section 17.1.8). Parallel to the candidacy, ad hoc consultation groups were established for specific, time-limited projects run by the Biosphere Coordination Office along with local players (such as the LONA Project, a local nature conservation initiative). Future projects coordinated by the Biosphere Coordination Office will employ the same working method.

17.3.7. What consultation mechanisms have been used, and who has been involved? Are they for specific purposes or long-term? What impacts have they had on decision-making processes (decisional, consultative or merely to inform the population)?

Consultation mechanisms used during the biosphere reserve candidacy process are described in Sections 13.4 and 17.3.1.

17.3.8. Do women participate in community organizations and decision-making processes? Are their interests and needs given equal consideration? What incentives or programmes are in place to encourage their representation and participation (e.g.: was(were) a "gender impact assessment(s)" carried out)?

Both women and men are active in community organisations and take part in municipal and political decision-making processes. Men have traditionally had greater involvement in planning and consultation than women. However, when a new Structure Plan was produced for Ovanåker Municipality (ÖP 2030, adopted 2017), an evaluation showed that more women than men had taken an active part in the civil dialogue. Ovanåker and Bollnäs municipalities have also signed the Council of European Municipalities and Regions' 'European Charter for Equality of Women and Men in Local Life'.

17.4. The management/cooperation plan/policy:

17.4.1. Is there a management/cooperation plan/policy for the biosphere reserve as a whole?

Work started on a development plan for the proposed Voxnadalen Biosphere Reserve during the candidacy process, and the current draft document is appended to this application (Annex III). At the point when the earlier Steering Group (Section 13.4) handed over to the biosphere reserve's first Board (section 13.3) in April 2018, several new stakeholders became involved in the process, including two nearby universities, the University of Gävle and the Dalarna University, and two member organisations, the Swedish Association for Hunting and Wildlife Management (*Svenska Jägareförbundet*) and the Swedish Association of Summer Farmers (*Föreningen Sveriges Fäbodbrukare*). It is very important that the new stakeholders are co-creators of the biosphere reserve's development plan, and so this work on the plan will continue throughout 2018 and 2019. A timetable (Table 17.1) has been produced for the co-creation process, showing that the development plan should be adopted by the Board in November/December 2019. The timetable has been set out to lead up to a possible award of biosphere reserve status in summer 2019.

17.4.2. Which actors are involved in preparing the management/cooperation plan? How are they involved?

A development plan for the biosphere reserve will be produced by the biosphere reserve body (Section 17.1.8), with the Board having ultimate responsibility. This means that all members of the Board (Section 13.3) will be co-creators of the plan. The Board will meet at least four times a year and so provide guidance to the Biosphere Coordination Office and Working Group who will do the practical work of drawing up the plan. A first open meeting to gather information from local people and other stakeholders is planned for November 2018 (Table 17.1). Any views gathered from various stakeholders during the earlier period of the candidacy (Section 13.4) will also be included in the material informing the work. For example, views gathered from almost 80 participants during a day on the theme of the cultivation of outfields (Fig. 16.1) will form the basis of sections of the development plan (Focus area 'An open, living landscape'; Section 13.2).

For the 2018–2019 period, the Biosphere Coordination Office has also been granted funding by Region Gävleborg to organise various activities for the three focus areas – SEK 100,000 each for 'Forest as a sustainable resource', 'Living water' and 'An open, living landscape'. One of the aims of the activities, which may take the form of theme days, is to promote the active involvement of various stakeholders in the development plan.

Table 17.1: Timetable for Voxnadalen Biosphere Reserve's Development Plan 2020-2025, from draft to adopted plan.

Process/Activity	Responsibility	Completion date
Launch of the new	Steering Group/	10 April 2018
organisation	Management Board	
Gathering of ideas from the	Board/Biosphere	Seven Board meetings in
Board – Board meetings	Coordination Office	2018-2019
Theme day for focus area	Biosphere Coordination	September 2018
'Forest as a sustainable	Office/Board	
resource'		
Gathering of ideas from the	Biosphere Coordination	November 2018
general public — open	Office/Board	
meeting		
Theme day for focus area	Biosphere Coordination	Spring 2019
'Living water'	Office/Board	
Further development of	Focus Area	Ongoing activities to
focus area 'An open, living	Groups/Board/Biosphere	August 2019 (Theme day
landscape'	Coordination Office	already completed,
		September 2017)
Formulation of SMART	Groups/Board/Biosphere	Coordination Office
objectives for each focus		October 2019
area		
Development Plan for	Board	November-December 2019
Voxnadalen Biosphere		Possible award of
Reserve 2020-2025		biosphere reserve status by
adopted by Board		UNESCO

17.4.3. Do local authorities formally adopt the management/cooperation plan? Are local authorities making reference to it in other policies and/or plans? If so, please provide details.

The biosphere reserve's Board (Section 13.3) will formally approve and adopt the development plan when completed. No local authorities are currently making reference to the biosphere reserve development plan as the document is not yet complete.

17.4.4. What is the duration of the management/cooperation plan? How often is it revised or renegotiated?

The development plan will run over a five-year period, i.e., the biosphere reserve's initial development plan will cover the period 2020–2025. The development plan will be reviewed at the start of each new year. Depending on how the work evolves, the outcomes achieved and whether new challenges have arisen, the development plan may then be revised on behalf of the Board. One reference point for the revision of the 2020–2025 development plan is the start of the EU's new programme period in 2021. It will be announced at this point which areas will be prioritised in future aid programmes.

17.4.5. Describe the contents of the management/cooperation plan. Does it consist of detailed measures or detailed guidelines? Give some examples of measures or guidelines advocated by the plan?

The development plan for the biosphere reserve is currently in preparation and a draft is appended to this application (Annex III). The plan will give a clear and straightforward outline of the biosphere reserve's values, visions, goals and actions. It should be seen as a living document and will be easily accessible to local people and other stakeholders, including via the biosphere reserve website. The draft 'Development Plan for Voxnadalen Biosphere Reserve 2020–2025' currently consists of the following sections:

- A timetable for completion of the Development Plan for Voxnadalen Biosphere Reserve 2020–2025
- A description of the biosphere reserve ranging from a global to a local perspective, and an outline of the added value an award of biosphere reserve status will bring to the population of Voxnadalen and its many stakeholders
- A description of the biosphere reserve organisational structure. The regulations that the Board must comply with in relation to, for example, its composition and decision—making processes are appended to the development plan
- Voxnadalen Biosphere Reserve's set of values along with SMART objectives, i.e. specific, measurable, agreed, realistic and time-bound objectives for the reserve's input into the Man and the Biosphere Programme's global strategy (Lima Action Plan, LAP)
- A description of the aspirations for the Voxnadalen Biosphere Reserve's three focus areas 'Forest as a sustainable resource', 'Living water' and 'An open, living landscape'. The plan will include SMART objectives for all three focus areas, to be completed during the 2018–2019 period
- A strategy and SMART objectives for communications and branding
- A strategy and SMART objectives for the training of local Biosphere Ambassadors
- A strategy and SMART objectives for the long-term funding of the biosphere reserve

17.4.6. Indicate how this management/cooperation addresses the objectives of the proposed biosphere reserve (as described in section 13.1)

The objectives and the three focus areas of the biosphere reserve (Sections 13.1 and 13.2) themselves form the basis of the development plan that is in preparation. See Section 17.4.5.

17.4.7. Is the plan binding? Is it based on a consensus?

The biosphere reserve's development plan will not be binding in the legal sense. However, the development plan will be jointly adopted by the members of the Board, and by adopting the plan they undertake to work towards its implementation.

17.4.8. Which authorities are in charge of the implementation of the plan, especially in the buffer zone(s) and the transition area(s)? Please provide evidence of the role of these authorities.

The biosphere reserve organisation – and ultimately its Board (Section 13.3) – are responsible for coordinating the work and implementing the development plan. The Biosphere Coordination Office will have the practical responsibility for the coordination of the work. Responsibility for the implementation of management and other stewardship plans that affect core areas and parts of the buffer zones (e.g. the Eco Park at Grytaberg) lies with the County Administrative Boards and the Swedish Forest Agency (Section 9.3).

17.4.9. Which factors impede or help its implementation (e.g.: reluctance of local people, conflicts between different levels of decision-making).

Some of the factors that assist with the implementation of the biosphere reserve's development plan are as follows:

- The Board members/member organisations demonstrate a good ability to work together and a good understanding of their differing perspectives
- Local people and other stakeholders show a strong interest in the functions of the biosphere reserve and the various initiatives that are undertaken
- Local people and stakeholders are generally aware and appreciative of the biosphere reserve's function as a neutral forum for collaboration
- Stable, long-term core funding

Some of the factors that may hamper the implementation of the biosphere reserve's development plan are as follows:

- The Board members/member organisations show a lack of understanding of, and trust in, each other
- Local people and other stakeholders show a lack of interest in, and commitment to, the functions of the biosphere reserve and the work that is carried out
- The stakeholders in the area are not very aware of the biosphere reserve's function as a neutral forum for collaboration
- Global environmental challenges, such as climate change and air pollution
- Absence of adequate core funding and lack of suitable project funds to apply for
- National and global changes in the economy and political circumstances

17.4.10. Is the biosphere reserve integrated in regional/national strategies? Vice versa, how are the local/municipal plans integrated in the planning of the biosphere reserve?

The biosphere reserve's development plan has not yet been integrated into any national or regional strategies as the plan is not yet complete. At the local level, the biosphere reserve has been integrated into Ovanåker Municipality's new Structure Plan 2030 (ÖP 2030) and environmental objectives (*Lokala miljömål 2020*). For example, the Structure Plan states that the Municipality sees a biosphere reserve as 'a practical way for a smaller Municipality to work on sustainability in a broad sense'. Ljusdal and Bollnäs municipalities have new, updated Structure Plans that align with the objectives and development of the proposed biosphere reserve.

Conversely, the biosphere reserve will incorporate other organisations' action plans and strategies into its own development plan where these align with the biosphere reserve's own visions and objectives. For example, the water and fisheries conservation plans for Voxnan and its tributaries will be integrated into the biosphere reserve's development plan as part of the 'Living water' focus area. Gävleborg County Administrative Board and Region Gävleborg are currently developing a regional food strategy, due to be completed by autumn 2018. Similarly, parts of the regional food strategy may be integrated into the biosphere reserve's development plan as part of the 'An open and living landscape' focus area.

17.4.11. Indicate the main source of the funding and the estimated yearly budget.

The core funding for the Biosphere Coordination Office will primarily come from public sources. In the 2018–2019 period, core funding will come from the following funders:

- the Swedish Environmental Protection Agency (*Naturvårdsverket*) (state level), SEK 400,000/year
- Region Gävleborg (regional level), SEK 800,000/year
- Municipalities (local level): Ovanåker, SEK 250,000/year, Ljusdal SEK 100,000/year, Bollnäs SEK 75,000/year
- Total budget, SEK 1,625,000/year

The three municipalities also provide staff for the Working Group (Section 17.1.8). As Ovanåker Municipality is the entity with legal responsible for the organisation, it also provides support in the form of personnel and payroll administration, IT support, premises and other staff expertise. As part of the funding from Region Gävleborg, SEK 100,000 has been allocated to each focus area to support various activities.

Provided that Voxnadalen is awarded official UNESCO Biosphere Reserve status, the Swedish Environmental Protection Agency and the municipalities will all continue to contribute to the core funding of a Biosphere Coordination Office. In addition to direct funding, the municipalities will also continue to provide staff for the Working Group and Ovanåker Municipality will continue to provide various support functions.

- the Swedish Environmental Protection Agency (state level), SEK 400,000/year
- Municipalities (local level): Ovanåker, SEK 250,000/year, Ljusdal SEK 100,000/year, Bollnäs SEK 75,000/year
- Total budget, SEK 825,000/year

To complement the core funding, the Biosphere Coordination Office will seek external funding from regional and national authorities, EU programmes, e.g. LEADER, and other funds to finance specific projects. The estimated basic annual operating costs for the Biosphere Coordination Office are currently expected to break down as follows:

- Salaries including pension on-costs, equivalent of 1 post, SEK 575,000/year
- Premises, SEK 50,000/year
- Administration, SEK 75,000/year
- Operational costs SEK 125,000/year
- Total cost: SEK 825,000/year

17.5. Conclusions:

17.5.1. In your opinion, what will ensure that both the functioning of the biosphere reserve and the structures in place will be satisfactory? Explain why and how, especially regarding the fulfillment of the three functions of biosphere reserves (conservation, development, logistic) and the participation of local communities.

Voxnadalen Biosphere Reserve has already launched an organisation that will ensure the participation of both local people and diverse stakeholders and also act as a neutral forum for collaboration and the sharing of knowledge across non-traditional boundaries. Partnership working of this type, which enables common goals to be identified and sectoralised initiatives to be avoided, has been identified by the UN as a key tool for achieving the Sustainable Development Goals (SDG 17: Partnerships for the Goals). The fact that Ovanåker Municipality is the legal owner of the biosphere reserve organisation ensures that the organisation will be stable, since it will be less dependent on the commitment of individual enthusiasts and so less vulnerable.

Biosphere Programme Sweden provides Sweden's biosphere reserves with excellent support around many issues and the biosphere reserves also constantly share their experiences and discuss joint strategies with one another. Voxnadalen has benefited from this during its candidacy for biosphere reserve status, thus developing a good basis for collaboration, networking and contacts.

The area also benefits from the expertise and experience gained from coordinating and managing a UNESCO World Heritage Site. This experience and the commitment involved will be of value in the work of managing UNESCO Biosphere Reserve status, as the Decorated Farmhouses of Hälsingland World Heritage Site and Voxnadalen Biosphere Reserve will be able to offer each other mutual support, and help to create an overall picture of the importance of the natural and cultural heritage assets for the development of the area.

During the candidacy period, links have been made with the higher education institutions closest to Voxnadalen geographically. As a result, two universities are now represented on the biosphere reserve Board, which is an important step in ensuring the fulfilment of the biosphere reserve logistic support function (Section 16).

These qualities together build a strong foundation that will enable all three biosphere reserve functions to be fulfilled, i.e. conservation, development and logistic support.

18. SPECIAL DESIGNATIONS

(X) UNESCO World Heritage Site

• Decorated farmhouses of Hälsingland World Heritage Site

(-) RAMSAR Wetland Convention Site

(X) Other international/regional conservation conventions/directives (specify)

- The EU Council directive 79/409/EEG of 2 April 1979 on the conservation of wild birds (the Birds Directive, linked to Natura 2000)
- The EU Council directive 92/43/EEG of 21 May 1992 on the conservation of habitats and of wild fauna and flora (the Habitats Directive, linked to Natura 2000)
- The EU Water Framework Directive

(X) Long term monitoring site (specify)

- Monitoring of receiving water The Ljusnan-Voxnan WaterConservation Association (*Ljusnan-Voxnans vattenvårdsförbund*, *LVVF*) has been responsible for the coordinated monitoring of receiving water since 1973. The majority of the Association's members are municipalities and companies that have an impact on the catchment area, for example through emissions from wastewater treatment plants. The monitoring of the receiving water involves testing water quality, using methods such as measuring nitrogen and phosphorus content and examining sediment, flora and fauna etc. The LVVF has five sampling points within the proposed biosphere reserve.
- Water level and flow. The Group of Water Regulating Companies (*Vattenregleringsföretagen*, VRF) measures the water levels in around ten lakes in the Voxnan's catchment area, and at four of these points water flow is also measured by the Swedish Meteorological and Hydrological Institute (SMHI), the VRF and the LVVF.
- Forest inventories. Since 1923, Swedish forests have been surveyed to assess volume of timber, types of tree, etc. in part to collect statistics on growth and felling. The proposed biosphere reserve has around twenty areas with 4-12 test sections that are surveyed once every five years.
- Metereological measurements. SMHI has several long-standing monitoring sites. See 11.2 Climate.

(-) Long Term Ecological Research (LTER site)

(-) Other (specify)

19. SUPPORTING DOCUMENTS (TO BE SUBMITTED WITH NOMINATION FORM)

19.1. Location and zonation map with coordinates

The following maps are appended to the application:

- Zonation map (principal map): see page 60 and file Zonation map.pdf
- Location map (Sweden): see page 11
- Location map (Central Sweden, showing major places): see page 13 and file Overviewmap.pdf
- Map of places with over 50 inhabitants: see page 83 and file Communities.pdf
- Population distribution: see page 29 and file Population.pdf

WGS84 coordinates are given in chapter 6. Other files (shapefiles) attached are:

- BRVoxWGS84.zip (Total area in WGS84)
- CoreVoxWGS84.zip (Core area in WGS84)
- BufferVoxWGS84.zip (Only buffer area in WGS84)
- TransVoxWGS84.zip (Only transition area in WGS84)

All files are found at www.voxnadalen.org/nomination-form. In the webpage there are also shapefiles in the local used coordinate system 'SWEREF 16 30' and all appendicies.

19.1.1. Detailed description of all Core Areas

This section lists all the Core Areas along with detailed maps. Page 62 a map of the whole biosphere reserve marked with all Core Areas. Natura 2000 sites designated under the Birds Directive are marked as SPAs, those designated under the Habitats Directive as SCIs.

1 Voxnan including Hylströmmen

Area: 784 ha

Form of protection: Natura 2000 (SCI) and partially nature reserve

Type of buffer zone: Area of national interest for nature conservation and area of national

interest for outdoor recreation

The area comprises Rullbosjön lake, Kontorslugnet, Värmlandströmmen rapids, Kringelströmmen rapids, Brännslåttströmmen rapids, Klöverhäll, Hylströmmen rapids, Kilströmmen rapids, Vinströmmen rapids, Frostkilen embankment, Kilen, Finnstuga hamlet and the former settlement of Voxna: in total a 190 km-long glittering string of pearls, with the Hylströmmen rapids as the jewel in the crown. The Hylströmmen rapids is the biggest, wildest and most beautiful stretch of rapids in the southern Norrland region, with a drop of 23 metres.

2 Stormyran-Blistermyran

Area: 1,524 ha

Form of protection: Natura 2000 (SCI)

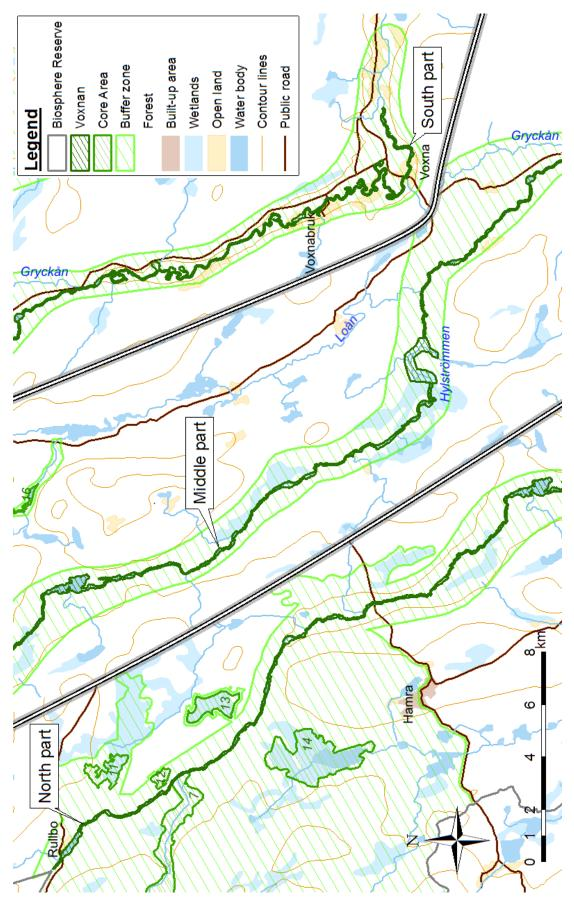


Figure 19.1: Map of the River Voxnan including the Hylströmmen rapids

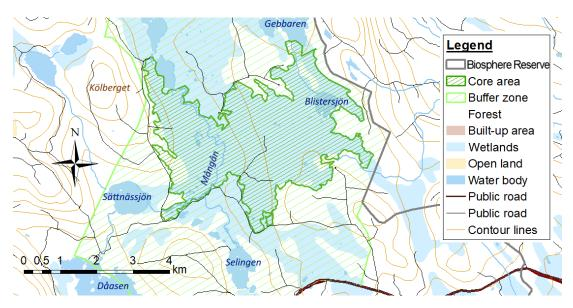


Figure 19.2: Map of Stormyran-Blistermyran

Type of buffer zone: Area of national interest for nature conservation

The area comprises a range of different types of peatlands, mainly aapa mire and soligenous fen. Around Blistersjön lake, to the east, there is an eccentric raised bog and a slightly sloping bog. Typical aapa mire comprises mosaic mixed mire, string fen and string mixed mire. Along the river Mångån, in the western section of the peatlands, there is lush limnogenic fen to the north. These areas have previously been used for haymaking. The area has been is included in Sweden's Mire Protection Plan.

Stormyran, the western part of the area, is rich in birdlife. Large numbers of waders and ducks breed here, including the common crane (*Grus grus*), wood sandpiper (*Tringa glareola*), northern lapwing (*Vanellus vanellus*), European golden plover (*Pluvialis apricaria*), Eurasian teal and mallard (*Anas crecca* and *A. platyrhynchos*). Other breeding species include the red grouse (*Lagopus lagopus scotica*) and three-toed woodpecker (*Picoides tridactylus*).

There is a small amount of red-listed wolf lichen (*Letharia vulpina*) on standing dead trees out in the peatlands. Insect species reported in the area include various typical and common peatland-dwelling species such as the bog fritillary (*Boloria eunomia*), the Baltic grayling (*Oeneis jutta*) and the azure hawker (*Aeshna caerulea*).

3 Fågelsjö Gammelgård

Area: 6 ha

Form of protection: World Heritage Site

Type of buffer zone: Area of national interest for nature conservation and area of national

interest for outdoor recreation

The forest village of Fågelsjö, situated on the border between Dalarna and Hälsingland provinces, is home to the World Heritage Site of Bortomåa or Fågelsjö Gammelgård (Fågelsjö Old Farmhouse). The site features one of the best-preserved 19th century farmhouses in Sweden, which was for many years the home and workplace of a single family originally from Finland. The owners prospered over the generations, as the farm provided diverse ways to make a living, both from agriculture and from making rifles in the on-site gunsmith's workshop that they then sold across the country. In 1910, a new dwelling was built at the farm, called the 'America House'. When the family moved into the America House, Bortomåa was locked up and everything was left as it was – with the result that the farmhouse became

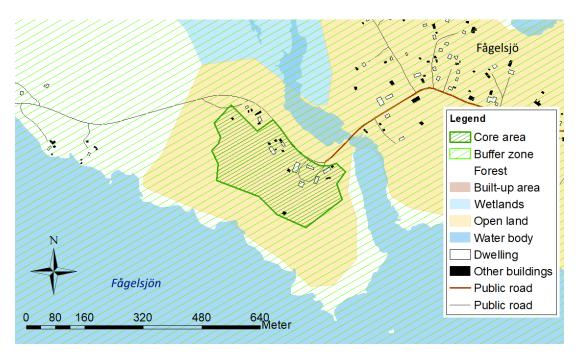


Figure 19.3: Map of Fågelsjö Gammelgård

a fascinating time capsule. Bortomåa's history is also unusually well documented thanks to the diaries written by the father of the family, Jonas Olsson.

Today, in addition to the Old Farmhouse and the America House, there are around ten outbuildings on the site, including a grain store with as many as seven locks. The Old Farmhouse is a 'parstuga' on two floors, with twelve rooms furnished with remarkably well-preserved 19th century paintings and wallpaper. The farm is now owned by Ljusdal Municipality and run as a museum by Fågelsjö local history society.

4 Näveråsen

Area: 20 ha

Form of protection: Nature reserve and Natura 2000 (SCI)

Type of buffer zone: Area of national interest for outdoor recreation

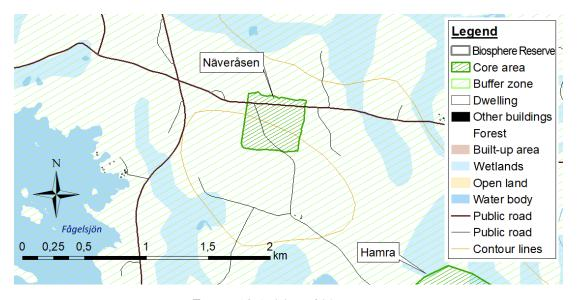


Figure 19.4: Map of Näveråsen

Näveråsen ridge features a small section of mixed coniferous woodland with the appearance of a primeval forest; it has centuries-old spruce (*Picea abies*) and pine (*Pinus sylvestris*) trees reaching up to the skies like lichen-covered giants. Very occasionally, the quiet that reigns is broken by the noise of an old tree finally surrendering and falling to the ground. Trunks and branches then quickly become home to fungi and mosses, and the resulting space enables new, smaller trees to seek out the light as they fight for the best position.

Flowers such as the Alpine sowthistle (*Cicerbita alpina*), creeping lady's tresses (*Goodyera repens*) and the heath spotted-orchid (*Dactylorhiza maculata*) are amongst the many species that are features of this ancient woodland. Lung lichen (*Lobaria pulmonaria*) is sometimes found on old goat willows and the chocolate-brown *Phellinus ferrugineofuscus* fungus can be seen on the fallen trunks of spruce trees.

5 Gryssjömyran

Area: 235 ha

Form of protection: Nature reserve

Type of buffer zone: Area of national interest for nature conservation and area of national

interest for outdoor recreation

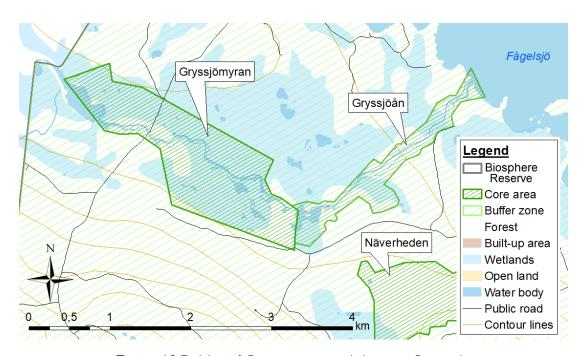


Figure 19.5: Map of Gryssjömyran and the river Gryssjöån

Gryssjömyran is a large and varied area with a mosaic of different types of peatlands, wooded islets and small tarns. The river Gryssjöån has a wilderness feel as it meanders through the reserve, and has high natural values. Fire-affected pine trees of varying ages grow on many of the islets. Parts of the woodland have the characteristics of natural forest, with deadwood and old hold-over pines 250–300 years old. On several of the islets there are also old spruce trees draped in lichen, and in some places there are large stands of deciduous trees in the form of old goat willows and aspen.

The diversity of the reserve and its small, shallow tarns attract many birds, with species including the yellow wagtail (*Motacilla flava*) and waders such as the wood sandpiper (*Tringa glareola*) and common greenshank (*Tringa nebularia*).

6 Gryssjöån

Area: 83 ha

Form of protection: Nature reserve being established

Type of buffer zone: Area of national interest for nature conservation and area of national

interest for outdoor recreation

The river Gryssjöån flows through the Gryssjömyran peatlands, a previously-established nature reserve. Old log-driving channels and stone embankments bear witness to earlier log-driving activity, and there are also beaver (*Castor fiber*) lodges and newly-built dams along the river.

7 Hamra

Area: 1,382 ha

Form of protection: National Park, partly Natura 2000 (SPA and SCI)

Tupe of buffer zone: Area of national interest for nature conservation and area of national

interest for outdoor recreation

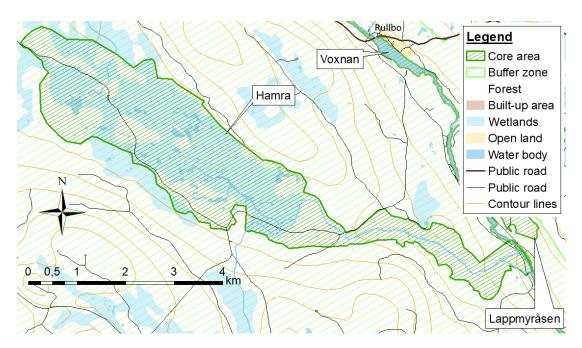


Figure 19.6: Map of Hamra

Hamra National Park was established to ensure that the natural environment and wildlife experiences of the area remain essentially undisturbed, within a section of plains and rocky hilltops that includes forested areas with elements of ancient woodland, a mixed-species mire complex, other types of wetland and a watercourse with unaffected hydrology.

Hamra National Park lies in an undulating landscape of rolling hills on Precambrian bedrock. The National Park covers 1,383 hectares and consists of forest, peatlands and watercourses. It is best known for its forest; the oldest part of the National Park is one of the few untouched forests in central Sweden. Many of the ancient forest's flora and fauna species live in old or dead trees.

Almost half of the National Park is a large area of contiguous mire complex consisting of fen, streams, small tarns, quagmire and islets with pine trees. The large, undisturbed peatlands are popular with both birds and walkers. The river Svartån, which drains the peatland, has never been used for log driving, and so there is still a jumble of stones in the water to provide a suitable habitat for fish and small aquatic animals.

8 Fågelsjö

Area: 2 ha

Form of protection: Natura 2000 (SCI)

Type of buffer zone: Area of national interest for outdoor recreation

The area is located about 1 km northwest of Sjöändan at the western end of Ljusdal Municipality. The forest is mixed conifer with a field layer rich in plants. The various vascular plants include herb-paris (*Paris quadrifolia*), mountain everlasting (*Antennaria dioica*), wood crane's-bill (*Geranium sylvaticum*), one-flowered wintergreen (*Moneses uniflora*), stone bramble (*Rubus saxatilis*), coralroot orchid (*Corallorhiza trifida*), lesser twayblade (*Neottia cordata*) and mountain melick (*Melica nutans*). The forest has been impacted by thinning and fertiliser application and by some more recent felling in the northern part of the area.

9 Näverheden

Area: 138 ha

Form of protection: Nature reserve

Type of buffer zone: Area of national interest for outdoor recreation

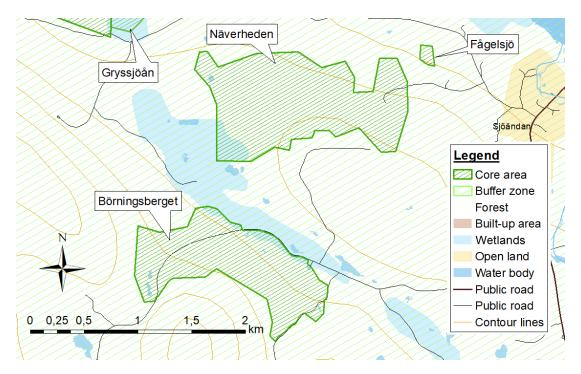


Figure 19.7: Map of Fågelsjö, Näverheden and Börningsberget

Näverheden is a large, contiguous area of natural forest with pine and mixed conifers. It comprises old hold-over pines, 250-300 years old, small bodies of water, peatland, depressions with spruce trees and areas of pure pine forest. There is also a large volume of deadwood in the form of fallen and standing trees.

To the west, there are peatlands. Two islets are home to some very fine old natural woodland. Evidence of fire can be seen in the large old tree stumps left behind after earlier dimension felling. One standing dead tree shows the effects of four forest fires. In the eastern part of the reserve, the forest is characterised by stones and boulders. A glaciofluvial channel, formed by glacial retreat, slopes down towards the north east.

Some areas of the reserve have large numbers of deciduous trees, and red-listed species such as lung lichen (*L. pulmonaria*) and the *Haploporus odorus* fungus grow on old goat wil-

lows (Salix caprea) and aspens (Populus tremula). Other species evidencing the area's high natural values are Nadvornik's horsehair lichen (Bryoria nadvornikiana) and creeping lady's tresses (Goodyera repens). The reserve is also home to the three-toed woodpecker (P. tridactylus) and various members of the grouse family: western capercaillie (Tetrao urogallus), black grouse (Lyrurus tetrix) and hazel grouse (Tetrastes bonasia).

10 Börningsberget

Area: 102 ha

Form of protection: Nature reserve and Natura 2000 (SCI)

Type of buffer zone: Area of national interest for outdoor recreation

The western and eastern sections of Börningsberget nature reserve boast old spruce and mixed conifer woodland, while the intervening section is natural forest, mainly pine. Much of the forest consists of 300 year-old pine trees, with some trees almost 40 metres high. There is also deadwood in the form of fallen and standing trees. The reserve hosts a number of threatened species, including various mosses, lichens, fungi and insects. In the southern section of the reserve, a stream and several pools make the ground fertile and rich in plant species.

There were more forest fires in the past than there are today, and there is evidence of earlier fires in Börningsberget, primarily in the form of wounds on ancient pine trees.

A forest museum in the west of the reserve features charcoal-burners' huts, tools, sledges and other equipment used when working in the forest. The museum is managed by Ljusdal Municipality. The reserve's majestic forest with its tall trees is an impressive sight and a popular visitor destination.

11 Långtjärnsmyrarna-Flåmhalsen

Area: 95 ha

Form of protection: Natura 2000 (SCI)

Type of buffer zone: Area of national interest for nature conservation

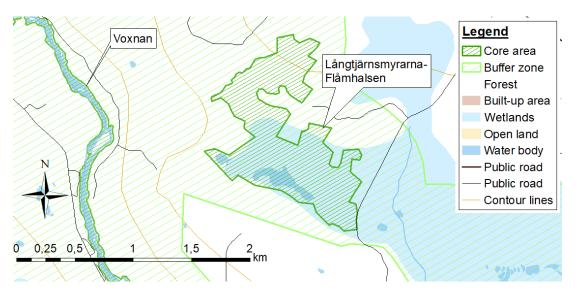


Figure 19.8: Map of Långtjärnsmyrarna-Flåmhalsen

The Långtjärnsmyrarna-Flåmhalsen Natura 2000 site is part of one of the classic areas of rich fen around the village of Los. The basic greenstone of the bedrock has led to the formation of well-developed rich fens. The area is a mixture of open wet flark fen, rich fen that is

firmer and wooded, and wooded solid ground. The western and northern sections are mainly wooded peatlands, while in the south and east there are mostly large, open peatlands. In the southern section there are two small humic tarns, Lilltjärn and Långtjärn. The wooded morainic landscapes and islands have been affected in varying degrees by forestry. The types of wetland vary considerably, but virtually all the constituent peatlands are rich fen and many of them are extremely rich fen. The only known occurrence in Hälsingland of the bird's-eye primrose (*Primula farinosa*) is in the area and there is also a population here of the lady's-slipper orchid (*Cypripedium calceolus*), which is protected under the EU Habitats Directive.

12 Lappmyråsen

Area: 30 ha

Form of protection: Natura 2000 (SCI)

Type of Buffer Zone: Area of national interest for nature conservation and area of national

interest for outdoor recreation

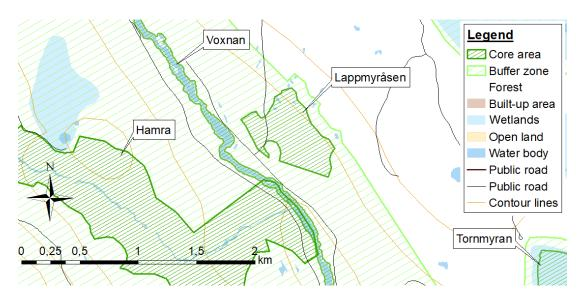


Figure 19.9: Map of Lappmyråsen

Lappmyråsen is located about 11 km west of the village of Los, not far from the north-eastern bank of the River Voxnan, and consists of an undulating area with a mosaic of tree-covered/open fen, wet hollows that sometimes dry out and wooded ridges. The woodland is subject to conventional forestry except where there are dips in the landscape and around the wetlands. It is particularly in these areas that the natural values are apparent. The effects of the occurrence of greenstone on the vegetation can be seen in hollows in the ground. The forested areas here are species-rich and the fen is intermediate fen bordering on rich fen.

The area hosts several rare and threatened species that are associated with forest continuity. Several of the rare species are also dependent on the ground having a high base cation content and elements of fen and wet terrain. Amongst the red-listed and flagship species are the liverworts Scapania glaucocephala, Scapania apiculata, Scapania carinthiaca, Calypogeia suecica, Hamatocaulis vernicosus and Lophozia ascendens, and the fungi Sarcodon fennicus, Cortinarius aureopulverulentus, Cortinarius aureofulvus, Hydnellum gracilipes, Byssomerulius albostramineus and Postia lateritia.

Vascular plants also include several species typical of calcareous soil, for example lady's-slipper orchid (*C. calceolus*), common hepatica (*Anemone hepatica*), herb-paris (*Paris quadrifolia*), baneberry (*Actaea spicata*), mezereon (*Daphne mezereum*) and common twayblade (*Neottia ovata*).

13 Tornmyran

Area: 118 ha

Form of protection: Natura 2000 (SPA and SCI)

Type of buffer zone: Area of national interest for nature conservation

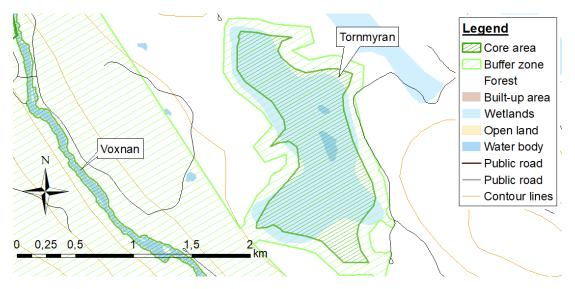


Figure 19.10: Map of Tornmyran

Tornmyran is a large area of flark fen sloping slightly to the south, with long, 50 cm-high strings that are generally highly branched towards the edges. The flarks have either mudbottoms or clear water. There are a small number of deep tarns in the fen, dammed by sturdy peat embankments with gnarled birch trees reminiscent of alpine woodland. The richest vegetation is probably that found adjacent to the outflow of the peatland, where rich fen species such as the early marsh-orchid (*Dactylorhiza incarnata*) have been observed. Tornmyran has various interesting and valuable species of peatland birds, including several waders, ducks and passerines.

14 Hägenlammsmyran

Area: 457 ha

Form of protection: Natura 2000 (SPA and SCI)

Type of buffer zone: Area of national interest for nature conservation and area of national

interest for outdoor recreation

Hägenlammsmyran is a large, continuous, mixed-species mire complex comprising several areas of different types of peatland. The area features in Sweden's Mire Protection Plan. The Hägenlammsmyran peatland itself is an extensive flark fen with flarks and extensively winding strings that are normally wooded and often branching as they reach the edges of the solid ground. There is usually a considerable difference in level between adjacent flarks, and in some cases the differences are extremely significant – up to 1.5 m – giving the fen a terraced appearance. The flark fen is mainly a rich fen, hosting species such as the early marsh-orchid (*D. incarnata*), broad-leaved cotton grass (*Eriophorum latifolium*), Scottish asphodel (*Tofieldia pusilla*), bog rush (*Juncus stygius*), common butterwort (*Pinguicula vulgaris*) and scant occurrences of bog orchid (*Malaxis paludosa*). The vegetation on the strings is notably lush in some places. The south-eastern section differs in topography, and is more like a mixed mire.

Fastersmyran also largely consists of flark fen with wet limnogenic fen along the stream running through it. The western section of Västersjömyran consists of unilaterally sloping

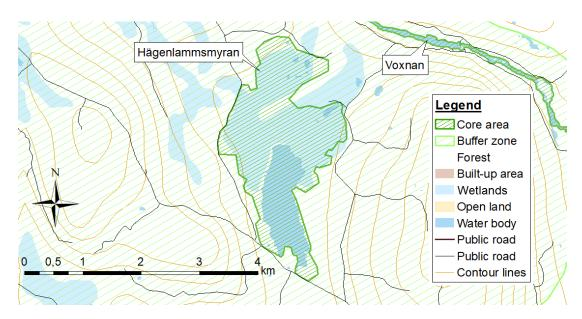


Figure 19.11: Map of Hägenlammsmyran

bog, which is traversed by several belts of fen. The eastern section is separated from the western section by a small curtain of trees. Eastern Västersjömyran mainly consists of wet sedge fen with springy carpets.

The mire complex is rich in bird life, with a large number of species breeding on the peatland. It is also an excellent resting site for groups such as waders; the Eurasian curlew (*Numenius arquata*) is one wader that has nested in the area. Wolf lichen (*L. vulpina*) can be found growing in the northern section.

15 Fräkentjärn

Area: 13 ha

Form of protection: Natura 2000 (SCI)

Type of buffer zone: Area of national interest for nature conservation

The area is situated just over 2 km south west of Los Church and consists of a tarn (Fräkentjärn) and its surrounding peatlands and forest lands. The area around Los is well-known for its rich fen and Fräkentjärn is included in Sweden's Mire Protection Plan.. The bedrock is basic, comprising calcareous greenstone that influences most of the wetlands in the area. In the rich fen and extremely rich fein around Fräkentjärn there is a large population of lady's-slipper orchid (*C. calceolus*). In and close to the area there are also species such as the sedge *Schoenus ferrugineus*, common twayblade (*Neottia ovata*), common hepatica (*Anemone hepatica*), mezereon (*Daphne mezereum*), baneberry (*Actaea spicata*), Solomon's seal (*Polygonatum odoratum*), fragrant orchid (*Gymnadenia conopsea*), bearded couch (*Elymus caninus*), hair sedge (*Carex capillaris*), slender green feather moss (*Hamatocaulis vernicosus*), tufted fen-moss (*Paludella squarrosa*) and the textured lungwort lichen (*Lobaria scrobiculata*). Just south of secondary road 310, the Geyer's whorl snail (*Vertigo geyeri*), a Natura 2000 species, has been observed in an area of extremely rich fen along the reaches of the Hästtjärnsbäcken stream.

16 Nätsjöbäcken

Area: 138 ha

Form of protection: Natura 2000 (SCI)

Type of buffer zone: Area of national interest for nature conservation

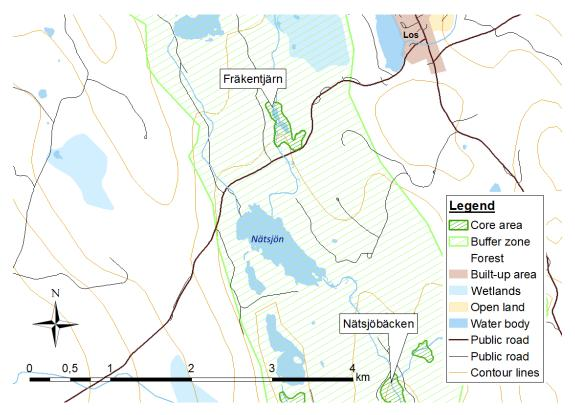


Figure 19.12: Map of Fräkentjärn

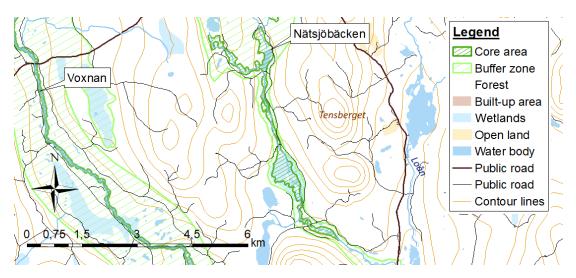


Figure 19.13: Map of Nätsjöbäcken

The Nätsjöbäcken Natura 2000 site lies about 10 km south of Los at the western end of Hälsingland. It follows the course of the Nätsjöbäcken stream, including surrounding shore wetlands, from just north of Rotsjön lake down to Storlugnan lake. The area also includes sections of the Mårdsjöbäcken and Uttertjärnsbäcken tributaries.

Nätsjöbäcken has been cleared and used for log-driving, and at the outflow from the Stortallbergsmyran peatlands the remains of a log-driving dam can just be made out. At the point where Storlugnan lake flows out into Nätsjöbäcken there is an embankment across the peatlands on the northern side of the watercourse, probably left over from the log-driving period. Nätsjöbäcken downstream of Storlugnan has undergone quite significant clearance for log-driving, and there are some remains of stone dams.

The terrain around the streams and lakes is relatively flat and there are wide areas of shore wetland in several places. Around Rotsjön lake there are several small areas of peatland, mostly wooded lawn and a rich fen. Some of the peatland along the Mårdsjöbäcken stream is string fen. Stortallbergsmyran lies in the southern part of the Natura 2000 site. This is a large peatland area, the western part of which consists of a large, well-developed, limestone-influenced string fen, while the remainder is open or sparsely wooded topogenous fen. The open topogenous fen also shows the influence of limestone.

The mire complex is strongly limestone influenced in several places, and has a well-developed rich fen flora, making it of great interest to botanists. Of the vascular plants, there are several typical rich fen species and other moisture-loving species such as Selkirk's violet (*Viola selkirkii*), wavy bittercress (*Cardamine flexuosa*), narrow-leaved marsh-orchid (*Dactylorhiza traunsteineri*), lady's-slipper orchid (C. calceolus), bog orchid (*M. paludosa*), the sedge *Carex capitata*, the grass *Poa remota* and the sedge *Schoenus ferrugineus*.

There is diverse moss flora. Approximately 190 different species of moss have been reported from the area or just adjacent to it on the *Artportalen* (Swedish Species Observation System). These include several red-listed and flagship species such as thick-nerved applemoss (*Philonotis calcarea*), fountain apple-moss (*Philonotis fontana*), woolly apple-moss (*Philonotis tomentella*), long seta hump moss (*Meesia longiseta*), lesser curled hook-moss (*Palustriella decipiens*), slender green feather moss (*Hamatocaulis vernicosus*), flat neckera (*Neckera complanata*), green shield moss (*Buxbaumia viridis*), Oake's wood-moss (*Hylocomiastrum pyrenaicum*), whip fork-moss (*Dicranum flagellare*), frizzled crisp-moss (*Tortella tortuosa*), Heller's notchwort (*Anastrophyllum hellerianum*), *Lophozia longiflora*, pointed earwort (*Scapania apiculata*) and Carinthian earwort (*Scapania carinthiaca*).

The European bullhead (*Cottus gobio*), common minnow (*Phoxinus phoxinus*), northern pike (*Esox lucius*), brook lamprey (*Lampetra planeri*) and burbot (*Lota lota*) have been observed in Nätsjöbäcken during electrofishing. Other wildlife in the area includes the Geyer's whorl snail (*V. geyeri*) and the European otter (*Lutra lutra*).

17 Grytaberget

Area: 303 ha

Form of protection: Natura 2000 (SPA and SCI)

Type of buffer zone: Eco park

The area lies within the Eco Park at Grytaberg, approximately 20 km north of Edsbyn. Grytaberg features both old, multilayered spruce forests, pine forests with hold-over pines up to 240 years old, an area of slightly flowing water in swamp forest with mature alder (Alnus glutinosa), goat willow (S. caprea), birch (Birch sp.) and spruce (P. abies), and younger woodland similar to that growing naturally after a fire. Many of the stands are about 110–150 years old. Topographically, the area is flat with gentle slopes. The dominant soil type is boulder-poor till. One characteristic of the area is the unusually large number of substantial, fallen dead pine trees, often showing fire damage. Some of these have been left behind after felling. Between 1295 and 1866 (the time of the most recent fire), there was a fire somewhere in the area on average at least every 13 years. The frequency of the fires suggests that they must have been caused at least to some extent by human action (probably during burn-beating and when burning off pasture land).

The area was earlier impacted by dimension felling, but there has been little human impact on the forest since the 1950s. Since then there has been no felling in recent times, apart from that recently undertaken to create a roadway and two logging areas. Between the areas of forest deemed by the Swedish Forest Agency to be of special significance for floral and fauna, there is slightly younger woodland that currently lacks structures such as deadwood. Stands in the area have been affected by fertilisation work in the forest in 1983.

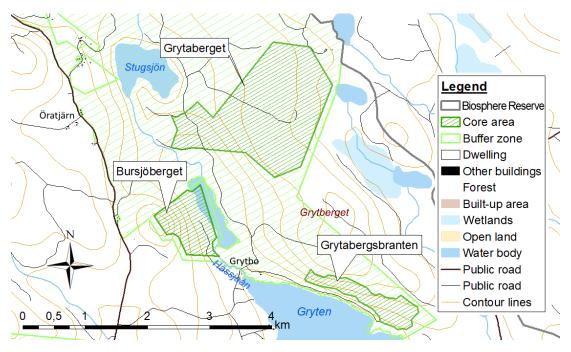


Figure 19.14: Map of Grytaberget, Bursjöberget and Grytebergsbranten, all within the Eco Park at Grytaberg

Among the red-listed and flagship species reported from the area are pendulous wingmoss (Antitrichia curtipendula), the liverwort Calypogeia suecica, Heller's notchwort (Calypogeia suecica), the lichens Collema occultatum and Collema curtisporum, the fungi Antrodia albobrunnea, Cinereomyces lenis, Postia lateritia, Skeletocutis stellae and Gloiodon strigosus, and the beetles Tragosoma depsarium and Necydalis major.

18 Bursjöberget

Area: 67 ha

Form of protection: Nature reserve Type of buffer zone: Eco park

Visitors to the forest in Bursjöberget nature reserve will notice that it has been strongly affected by fire. The reserve lies in an area in which regular forest fires in earlier times left their mark on the forest landscape.

The highest natural values are to be found on the steep, bouldered eastern slopes of the mountain. There is pine forest here showing substantial evidence of fire, with many old pine trees between 250 and 300 years old. Large amounts of standing deadwood and high stumps together with isolated large, old fallen pine trees help make this a valuable environment. Species noted that are worthy of protection include the *Carbonicola anthracophila* lichen and wolf lichen (*L. vulpina*).

Below the scarp there is pine forest whose natural values are a little lower, and the County Administrative Board carried out a controlled burning here in August 2006. This increases the natural values considerably, so that the fire-dependent species still resident after previous fires can continue to live there.

19 Grytabergsbranten

Area: 52 ha

Form of protection: Natura 2000 (SPA and SCI)

Type of buffer zone: Eco park

Grytabergsbranten lies within the Eco Park at Grytaberg, just over 15 km north of Edsbyn. The area consists of a wooded and sometimes steep south/south-west sloping hillside. Its main assets are the natural forest, the high proportion of deciduous trees and the rich flora. The old forests also make good habitats for birds, including various species of woodpecker and grouse.

Several red-listed and flagship species have been observed in the area. Amongst the species associated with deciduous trees are neckera moss (Neckera pennata), the Collema subflaccidum and Collema furfuraceum lichens, the bearded jellyskin lichen (Leptogium saturninum), Parmeliella triptophylla lichen, lung lichen (L. pulmonaria) and crown coral fungus (Artomyces pyxidatus). The Cinereomyces lenis, Junghuhnia collabens and Fomitopsis rosea fungi have been observed on fallen dead spruce trees. One species with a liking for plant-rich, moist and shaded forest with mobile soil water is the ghost orchid (Epipogium aphyllum), which has been recorded in the eastern part of the site.

20 Våsbo fäbodar

Area: 22 ha

Form of protection: Cultural heritage reserve

Type of buffer zone: Area of national interest for nature conservation and area of national

interest for heritage environment conservation

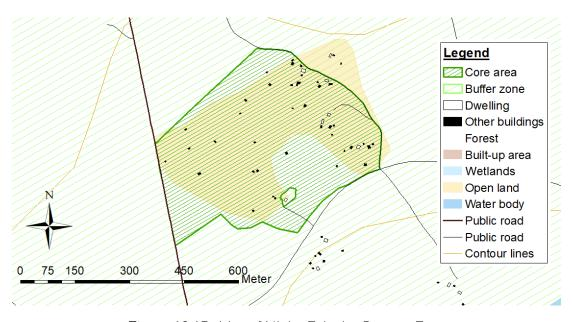


Figure 19.15: Map of Våsbo Fäbodar Summer Farm

The forested areas belonging to Ovanåker Municipality in Hälsningland are home to some of the best-preserved summer farm sites in the country. As a result, Ovanåker's summer farm forest has been designated as being of national interest for heritage environment conservation. Våsbo Fäbodar Summer Farm was chosen from amongst these farms to be the county's second cultural heritage reserve in 2008.

With its preserved buildings, flora and well-tended land, Våsbo Fäodar Summer Farm is a good example of how summer farming worked in Hälsingland at the end of the 19th century. The aim of the Våsbo Fäbodar Summer Farm cultural heritage reserve is to preserve and develop the area's high cultural heritage and biological values through continued, careful use of the land. One reason why Våsbo Fäbodar Summer Farm was chosen was the involvement of the summer farm owners who were keen to protect the environment for the future.

Settings like Våsbo Fäbodar Summer Farm were part of the everyday landscape for Hälsingland farmers in the 19th century, but the agricultural economy and food sector today are completely different. Våsbo Fäbodar Summer Farm can be seen as a very good educational example of a late 19th century summer farm. The area is open to visitors and used for teaching, science and immersive experiences.

21 Morabo

Area: 1 ha

Form of protection: Natura 2000 (SCI)

Type of buffer zone: Area of national interest for nature conservation and area of national

interest for heritage environment conservation



Figure 19.16: Map of Morabo

Morabo summer farm is located in the hilly forested area that lies approximately 9 km north of Edsbyn. The Natura 2000 site consists of an old stony meadow which has been grazed along traditional management lines since 1969. Prior to this, it had been a hay meadow for a long period. The setting has been very well preserved, with a number of old buildings, wooden fences and clearance cairns all giving some indication of how the farm would traditionally have operated. A long, unbroken period of traditional management with no outside intervention has resulted in a flora that is very rich in species. The land is mainly mat grass heath and is almost completely open, with some scattered junipers (*Juniperus communis*), with the exception of the area close to the road where there are greater numbers of juniper and small spruce trees.

The area hosts a large number of species indicative of long-term traditional grass-land management, for example frog orchid(Coeloglossum viride), alpine bistort (Polygonum viviparum), mouse-ear hawkweed (Hieracium pilosella), imperforate St. John's wort (Hypericum maculatum), ox-eye daisy (Leucanthemum vulgare), harebell (Campanula rotundifolia), red clover (Trifolium pratense), ragged robin (Lychnis flos-cuculi), mat grass (Nardus stricta) and heather (Calluna vulgaris). Around the summer farm there are also several species of meadow fungi, such as the dark purple earthtongue (Microglossum atropurpureum), violet coral (Clavaria zollingeri) and several different members of the Hygrophoraceae family. A marginalised population of field gentians (Gentianella campestris) can also be found in the location. The species has probably been disadvantaged by management unsuited to it, i.e. too little traditional management (high-growing shading vegetation, accumulation of organic debris) and sheep put out to graze too early. A more controlled maintenance regime for the

site, designed to benefit the gentians, is now in place. A survey in 2016 did not find any field gentians at the location. However, the County Administrative Board did find a number of plants earlier the same year in spring, probably because they were easier to find before the vegetation developed. The variety of field gentian growing at Morabo is likely to be the early-flowering variety (*G. campestris* var. Suecica).

22 Sässmanområdet

Area: 644 ha

Form of protection: Natura 2000 (SPA)

Type of buffer zone: Area of national interest for nature conservation and area of national

interest for heritage environment conservation

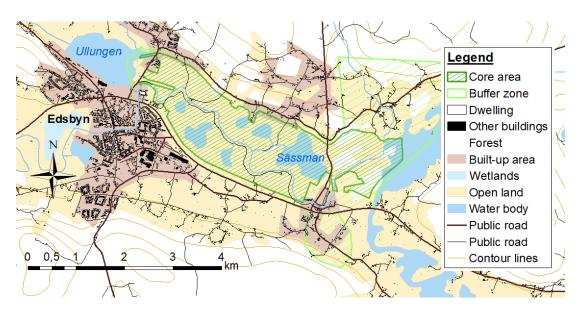


Figure 19.17: Map of Sässmanområdet

Here, the River Voxnan takes a gently meandering course between the Ullungen and Vägnan lakes. It is surrounded on both sides by a mosaic landscape, with fields edged with areas of deciduous woodland, different-sized tarns and various types of wetland. The edge zones along the river and around the tarns and wetland areas are dominated by deciduous woodland. In the outlying areas of the site there are some sections of coniferous forest.

The area is noted for its numerous lakes and tarns. Most of them are to be found in the northern part of the area, where sediment-covered end moraines have formed pockets, later cut off by the river meandering down into the basement rocks. In the eastern part of the area, the Voxnan has formed a small delta at the outflow from Vägnan.

The rate of flow varies greatly over the course of the year and the area is often flooded when the snow melts in spring. The levels of most of the lakes in the area have been lowered and water inflow is regulated by sluices in the Voxnan, as the river is sometimes higher than the lakes.

Sässmanområdet is very rich in bird life. Around 150 species have been recorded here, of which approximately 60 breed. In terms of migratory birds, it is one of the most interesting locations in the interior of the province. Large numbers of ducks, grebes, waders etc. are drawn to the area when there is flooding in the spring following the snow melt. The rich variety of habitats also provides suitable conditions for large numbers of different species of passerines.

23 Pallars

Area: 3 ha

Form of protection: World Heritage Site

Type of buffer zone: Area of national interest for heritage environment conservation

Pallars, a World Heritage Site, is one of Hälsingland's biggest farms, located in the village of Långhed, outside Alfta. Built in 1858, the large, white farmhouse is two and a half storeys high and unusually wide, with three windows in a row on the gable end. The impression of grandeur is enhanced by the special shape of its roof — a mansard roof with sloping gable ends. The farm dates from the time in Hälsingland when the trend for building large residences known as 'wooden castles' was at its peak. The story goes that the house was built for the marriage of Jonas Nilsson and Brita Olofsdotter, and that the bride demanded a home that was as imposing as the house where she was born (Sjols in Näsbyn).

24 Jon-Lars

Area: 2 ha

Form of protection: World Heritage Site

Type of buffer zone: Area of national interest for heritage environment conservation

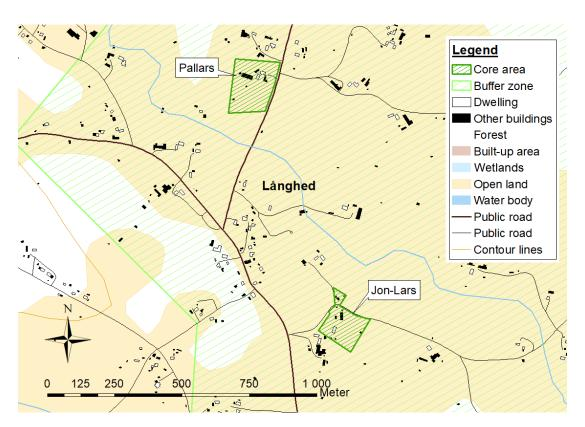


Figure 19.18: Map of Pallars and Jon-Lars

The Jon-Lars World Heritage Site farmhouse is also located in the village of Långhed just outside Alfta. The main building is one of the biggest residential buildings to be found on a Hälsingland farm. The enormous house also has an unusual layout, having been built as two mirroring apartments with a shared porch and two entrances. The porch is one of the biggest in the Voxnan valley. There are 700 square metres of living space, split over 17 rooms with a total of more than 60 windows. In addition to the house, there are ten outbuildings on the site. The house was built by two brothers after the original main building was destroyed by

a fire in 1851. The brothers each lived in one of the apartments with their respective wives, and both households had shared use of a hall for celebrations and entertainment. Half the building has now been modernised, but the 19th century interior of the other half has been preserved. The house is still occupied by the same family-lineage that originally built it.

25 Tälningsbrännan

Area: 493 ha

Form of protection: Nature reserve being established Type of buffer zone: Large unexploited area (SOO)

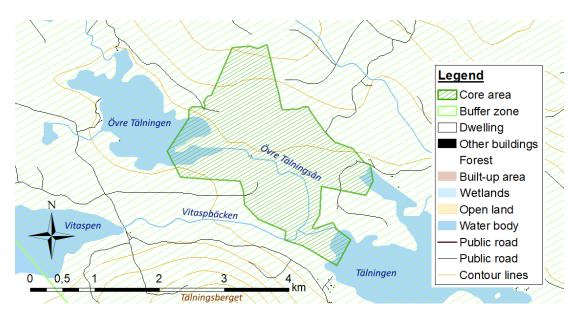


Figure 19.19: Map of Tälningsbrännan

Tälningsbrännan is a valuable area of land along and around the Övre Tälningsån river. Historically, it has been much affected by fire. This is probably due to the strong burnbeating culture of immigrant Finns, but also to a locally continental climate. Övre Tälningen lake lies to the north west, and Tälningen lake is to the south east. The Övre Tälningsån flows through the area, starting from Övre Tälningen lake. The Övre Tälningsån has previously been used for log driving and log-driving channels, stone dams and blasted stone are still visible.

26 Stormyran-Grannäsen

Area: 1038 ha

Form of protection: Natura 2000 (SPA and SCI)

Type of buffer zone: Area of national interest for nature conservation

The site is located west of Grannäsen lake, approximately 17 km south of Alfta. It consists of a high peatland plateau of mosaic-like character that is drained in several directions. Stormyran and the adjoining peatlands by Grannäsen together form an extensive mire complex which, in addition to various types of bog and fen, also has around 30 tarns, streams and areas of dry land of various dimensions.

With the exception of the ditch between Bladtjärn tarn and Grannäsen, the area has not been impacted by earth works. The commonest types of peatland in the area are unilaterally sloping bogs, usually sparsely wooded, smooth sloping fens and level fens that turn into

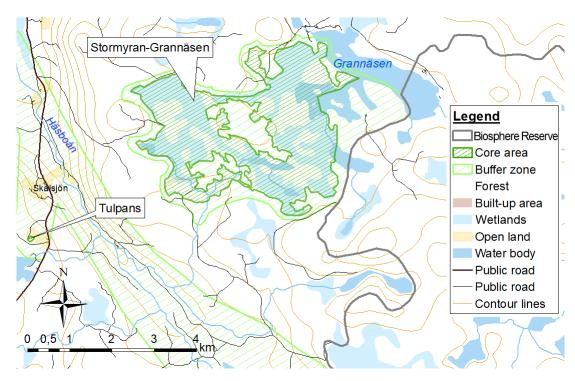


Figure 19.20: Map of Stormyran-Grannäsen and Tulpans

quagmire around the tarns. There is also some flark fen in the area. The boundaries between fen and bog are often indistinct, with strings of bog projecting into the fen.

In the peatland north of Häståsen ridge, there is a partially spring-fed rich fen with species such as alpine bistort (*Polygonum viviparum*), marsh violet (*Viola palustris*) and Hornemann's willowherb (*Epilobium hornemannii*). Birdlife in the area includes several species typical of peatlands, tarns and coniferous forest, such as the red-throated diver (*Gavia stellata*), black-throated diver (*Gavia arctica*), whooper swan (*Cygnus cygnus*), common crane (*Grus grus*), golden plover (*Pluvialis apricaria*), wood sandpiper (*Tringa glareola*) and black grouse (Lyrurus tetrix). Wolf lichen (*Letharia vulpina*) has been recorded in several places in the area.

The area features in Sweden's Mire Protection Plan. Grannäsen is included in the liming action plan. It has been limed several times and will be limed again in 2018.

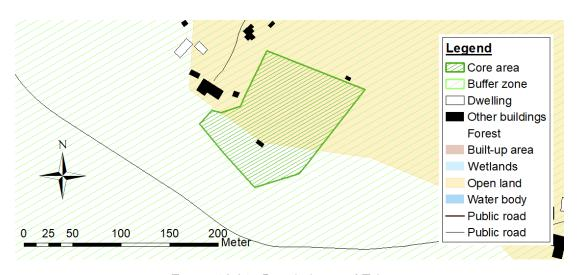


Figure 19.21: Detailed map of Tulpans

27 Tulpans

Area: 1 ha

Form of protection: Natura 2000 (SCI)

Type of buffer zone: Area of national interest for nature conservation and area of national

interest for heritage environment conservation

Tulpans is one of three farms in the village of Skålsjön in Alfta 'Finn woods'. The farm is on a hill that rises to 380 m above sea level. This is a very old landscape incorporating a farm, grazing land and areas of stony meadow and surrounded by tree-clad hills. The land at Tulpans consists of the farm's naturally occurring fodder lands, i.e. stony meadows, open pastureland and grazed woodland.

The vegetation types in the area are mat grass heath and *Calluna* heathland, mesic grassland with common bent (*Agrostis capillaris*) and wood crane's bill (*Geranium sylvaticum*), and wet meadows. The area also has a small number of fields and a small amount of former farmland. Wooden fences still surround much of the infields, and there are 17 large clearance cairns scattered across the area. The farm operated on a two-field system and there are traces of several different phases of cultivation.

The land has been continuously traditionally managed, at least since the immigration of Finns in the 16th and 17th centuries, and is thus very species-rich. The area hosts a large number of species indicative of long-term traditional management. These include pyramidal bugle (Ajuga pyramidalis), moonwort (Botrychium lunaria), harebell (Campanula rotundifolia), pill sedge (Carex pilulifera), frog orchid (Dactylorhiza viridis), heath spotted-orchid (Dactylorhiza maculata), eyebright (Euphrasia stricta), fen bedstraw (Galium uliginosum), ox-eye daisy (Leucanthemum vulgare), mat grass (Nardus stricta), grass of Parnassus (Parnassia palustris), alpine timothy (Phleum alpinum), lesser butterfly-orchid (Platanthera bifolia), alpine bistort (Polygonum viviparum) and the spikemoss Selaginella selaginoides. Birch, pine and rowan (Sorbus aucuparia) are the dominant types of tree in the area, and there are also good numbers of juniper bushes, Various species of the Hygrophoraceae family of fungi have also been observed around the area's grasslands, and wolf lichen (L. vulpina) grows on one of the hay barns.

Previously, there has also been a population of field gentians (*G. campestris*) within the Natura 2000 site. They have probably disappeared because of an unsuitable sheep-grazing regime. However, there are still field gentians growing on four small sites nearby. In a survey of field gentians in Hälsingland in 2016, the field gentians at Tulpans were recorded as the early-flowering variety (*G. campestris* var. suecica), which flowers in mid July. The survey found 241 plants that were either flowering or had finished flowering at these locations.

19.2. Vegetation map or land cover map

- Land use map: see page 96 and file Land use map.pdf
- Map of rock types: see page 99 and file Map of Bedrock.pdf
- Map of soil types: see page100 and file Map of Soil types.pdf

19.3. List of legal documents (if possible with English, French or Spanish synthesis of its contents and a translation of its most relevant provisions)

English translation follows the swedish orginal.

Dnr 1694-18

828 80 Edsbyn



Biosfärkandidatområde Voxnadalen Biosfärkontoret Ovanåkers kommun

Information om skyddade områden

I detta dokument redovisas beslutade nationalparker, naturreservat, Natura 2000-områden, kulturreservat, UNESCO-världsarv, byggnadsminnen och riksintresseområden för friluftsliv, naturvård, kulturmiljövård och skyddade vattendrag inom det planerade biosfärområdet Voxnadalen i Gävleborgs län.

Nationalpark

Inom det planerade biosfärområdet Voxnadalen i Gävleborgs län utgör följande område nationalpark beslutad enligt 4 § nationalparksförordningen (SFS 1987:938).

Name	Area (ha)	Date	
Hamra Nationalpark	1383	2011-06-23	

Naturreservat

Inom det planerade biosfärområdet Voxnadalen i Gävleborgs län utgör följande områden naturreservat beslutade enligt 7 kap 4 § miljöbalken (SFS 1998:808).

1770.000/.		
Name	Area (ha)	Date
Garpkölen	80	2009-09-29
Gryssjömyran	234	2009-09-29
Bursjöberget	92	2006-12-15
Börningsberget	102	2013-11-11
Näveråsens domänreservat	20	1996-12-10
Näverheden	138	2009-12-01
Storkvarnberget	98	2016-01-21
Tornmyran	191	2017-06-15
Hägenlammsmyran	485	2017-09-28
Ålkarstjärnarna	789	2017-12-18

Kulturreservat

Inom det planerade biosfärområdet Voxnadalen i Gävleborgs län utgör följande område kulturreservat beslutat enligt 7 kap 9 § miljöbalken (SFS 1998:808).

Name	Area (ha)	Date	
Våsbo fäbodar	22	2008-06-09	

and the same of th

Natura 2000-områden

Inom det planerade biosfärområdet Voxnadalen i Gävleborgs län utgör följande områden fastställda Natura 2000-områden.

Name	Area (ha)	Type	Date
Börningsberget	102	SCI	2005-01-01
		SAC	2011-03-01
Fräkentjärn	13	SCI	2005-01-01
		SAC	2011-03-01
Fågelsjö	2	SCI	2005-01-01
		SAC	2011-03-01
Grytaberget	317	SPA	2000-07-01
		SCI	2005-01-01
		SAC	2011-03-01
Grytabergsbranten	71	SPA	2000-07-01
		SCI	2005-01-01
		SAC	2011-03-01
Hägenlammsmyran	457	SPA	2000-07-01
		SCI	2005-01-01
		SAC	2011-03-01
Kolarsjöbäcken	2	SCI	2005-01-01
		SAC	2011-03-01
Lappmyråsen	59	SCI	2005-01-01
		SAC	2011-03-01
Lillån	2	SCI	2005-01-01
		SAC	2011-03-01
Långtjärnsmyrorna-	96	SCI	2005-01-01
Flåmhalsen		SAC	2011-03-01
Morabo	0,6	SCI	2005-01-01
		SAC	2011-03-01
Näsudden	7	SCI	2005-01-01
		SAC	2011-03-01
Nätsjöbäcken	180	SCI	2005-01-01
		SAC	2011-03-01
Näveråsen	17	SCI	2005-01-01
		SAC	2011-03-01
Storkullen	34	SCI	2005-01-01
		SAC	2011-03-01
Stormyran-Grannäsen	1171	SPA	2000-07-01
		SCI	2005-01-01
		SAC	2011-03-01
Svansjömyran med del av	179	SPA	2002-01-01
Hamra nationalpark		SCI	2005-01-01
		SAC	2011-03-01

Tornmyran	180	SPA	2000-07-01
		SCI	2005-01-01
		SAC	2011-03-01
Tulpans	1	SCI	2005-01-01
		SAC	2011-03-01
Voxnan	912	SCI	2005-01-01
		SAC	2011-03-01
Ålkarstjärnarna	718	SCI	2007-11-01
		SAC	2014-01-16

UNESCO Världsarv

Inom det planerade biosfärområdet Voxnadalen i Gävleborgs län är följande områden inskrivna på UNESCO:s världsarvslista.

Name	Area (ha)	Date of inscription
Fågelsjö gammelgård,	6	2012-07-01
Bortom Åa		
Pallars	3	2012-07-01
Jon-Lars	2	2012-07-01

Byggnadsminnen

Inom det planerade biosfärområdet Voxnadalen i Gävleborgs län utgör följande områden fastställda byggnadsminnen enligt 3 kap 1§ kulturmiljölagen (SFS 1988:950).

Name	Area (ha)	Date
Fågelsjö gammelgård,	6	2004-10-25
Bortom Åa		
Pallars	3	2006-12-19
Jon-Lars	2	1994-06-20

Riksintresse friluftsliv

Inom det planerade biosfärområdet Voxnadalen i Gävleborgs län utgör följande område fastställt riksintresseområde för friluftsliv enligt 3 kap 6 § miljöbalken (SFS 1998:808) inom det planerade biosfärområdet Voxnadalen i Gävleborgs län

Name	Area (ha)	Date	
Voxnan	10246	2016-04-21	

Rikintresse skyddade vattendrag

Inom det planerade biosfärområdet Voxnadalen i Gävleborgs län utgör följande område fastställt riksintresseområde för skyddade vattendrag enligt 4 kap 6 \ miljöbalken (SFS 1998:808).

Name	Area (ha)	Date	
Voxnan uppströms Vallhaga	191 960	1987-07-01	

Riksintresse naturvård

Inom det planerade biosfärområdet Voxnadalen i Gävleborgs län utgör följande områden utgör fastställda riksintresseområden för naturvård enligt 3 kap 6 § miljöbalken (SFS 1998:808).

Name	Area (ha)	Date
Hamra-Svartåmyran	1098	2001-12
Tornmyran	168	2001-12
Los Extremrikkärr	2080	2001-12
Östermyrorna	257	2001-12
Sässmanområdet	1192	2001-12
Stenatjärnsområdet - Bornasenfältet	872	2001-12
Golfersmyran	426	2001-12
Stormyran och Grannäsens myrar	1784	2001-12
Mållångstuga	14	2001-12
Rikkärr vid Rullbo samt Stormyran/Lappmyran	844	2001-12
Hägenlammsmyran	522	2001-12
Gåstjärnsmyran	154	2001-12
Nybo	36	2001-12
Våsbo	135	2001-12
Morabo	53	2001-12
Torp	64	2001-12
Gräsbo	59	2001-12
Bergsbo	89	2001-12
Västbo	80	2001-12
Loftsbo	106	2001-12
Näverberg	13	2001-12
Björnån	3328	2001-12
Trekanttjärnen, Voxmyrorna och Nordslåttmyran	509	2001-12
Voxnan	13768	2001-12

Riksintresse kulturmiljövård

Inom det planerade biosfärområdet Voxnadalen i Gävleborgs län utgör följande område fastställda riksintresseområden för kulturmiljövård enligt 3 kap 6 § miljöbalken (SFS 1998:808).

Name	Area (ha)	Date
"Bortom åa", Fågelsjö	38	1987-11-05
Freluga	131	1987-11-05
Byarna norr om Alfta	1291	2016-12-22
Älvkarhed	235	2016-12-22
Alfta	102	2016-12-22
Skålsjön	68	2016-12-22
Ovanåkers fäbodområde	27016	2016-12-22
Vängsbo	396	2016-12-22
Voxna bruk	207	2016-12-22

Johanna Ehlin

Handläggare

Enheten för naturvård

Anna Sundberg

Handläggare

Enheten för samhällsutveckling

Translation of "Information om skyddade områden" from the County Administrative Board of Gävleborg (*Länsstyrelsen Gävleborg*), 5 pages:

Information regarding officially protected areas

In this document officially designated National Parks, nature reserves, Natura 2000-sites, cultural heritage reserves, UNESCO World Heritage Sites, historic buildings and areas of national interest for nature conservation, outdoor recreation and heritage environment conservation and protected watercourses of national interest within the planned Voxnadalen Biosphere Reserve and the Gävleborg County is listed.

National Park (Nationalpark)

Within the planned Voxnadalen Biosphere Reserve and Gävleborg County the following areas are designated National Parks in accordance to the Swedish National Park Ordinance (4§, SFS 1987:938).

[List with park]

Nature reserve (Naturreservat)

Within the planned Voxnadalen Biosphere Reserve and Gävleborg County the following areas are designated nature reserves in accordance to the Swedish Environmental Code (SFS 1998:808).

[List with reserves]

Cultural heritage reserve (Kulturreservat)

Within the planned Voxnadalen Biosphere Reserve and Gävleborg County the following area is designated a cultural heritage reserve in accordance to the Swedish Environmental Code (Ch. 7, 9 ξ , SDS 1998:808).

[List with reserve]

Natura 2000 sites (Natura 2000-områden)

Within the planned Voxnadalen Biosphere Reserve and Gävleborg County the following areas are designated Natura 2000-sites.

[List with sites]

UNESCO World Heritage Sites (UNESCO Världsarv)

Within the planned Voxnadalen Biosphere Reserve and Gävleborg County the following site is designated a UNESCO World Heritage Site.

[List with sites]

Historic buildings (Byggnadsminnen)

Within the planned Voxnadalen Biosphere Reserve and Gävleborg County the following sites are designated a historical building in accordance to the Swedish Heritage Environment Act (Ch. 3, 1 \S , SFS 1988:950).

[List with buildings]

Area of national interest for outdoor recreation (*Riksintresse friluftsliv*)

Within the planned Voxnadalen Biosphere Reserve and the Gävleborg County the following areas are designated national interest for outdoor recreation according to the Swedish Environmental Code (Ch. 3, 6§, SFS 1998:808).

[List of national interest]

Area of national interest for protected watercourses (*Riksintresse skyddade vattendrag*)

Within the planned Voxnadalen Biosphere Reserve and Gävleborg County the following area is designated protected watercourses of national interest in accordance to the Swedish Environmental Code (Ch. 4, 6§, SFS 1998:808).

[List of national interest]

Area of national interest for nature conservation (Riksintresse naturvård)

Within the planned Voxnadalen Biosphere Reserve and Gävleborg County the following areas are designated national interest of nature conservation in accordance to the Swedish Environmental Code (Ch. 3, 6§, SFS 1998:808).

[List of national interests]

Area of national interest for conservation of the heritage environment (*Riksintresse kulturmiljövård*)

Within the planned Voxnadalen Biosphere Reserve and Gävleborg County the following area is designated a national interest for heritage environment conservation in accordance to the Swedish Environmental Code (Ch. 3 6 \S , SFS 1998:808).

[List of national interests]

Johanna Ehlin Officer Unit for Nature Conservation Gävleborg County Administrative Board

Anna Sundberg Officer Unit for Societal Development Gävleborg County Administrative Board

Dnr: 511-2826-2018



2018-03-14

Biosfärkandidat Voxnandalen hanna.alfredsson@ovanaker.se

Naturvårdsenheten - Naturskydd Jemt Anna Eriksson Direkt 010-2250327 Jemt-Anna.Eriksson@lansstyrelsen.se

Förteckning över alla beslut inklusive skötselplaner för naturreservat, natura 2000, kulturreservat och riksintressen naturvård/friluftsliv/kulturmiljövård inom det planerade biosfärområdet och som berör Länsstyrelsen i Dalarnas län.

Följande objekt i Dalarnas län berör det föreslagna biosfärsområdet

Naturreservat

Tarveroxberget – NVR ID 2022831 Fräkentjärnarna – NVR ID2022809

Natura 2000 områden

Voxnan - ID nr SE630055

Riksintressen Naturvård

Voxnan – ID nr NRO-20-78

Riksintresse Friluftsliv

Voxnan – ID nr FW 15

Björn Forsberg

Enhetschef, naturvårdsenheten

Jemt Anna Eriksson Funktionssamordnare

Denna handling har godkänts digitalt och saknar därför namnunderskrifter.



Translation of "Förteckning över alla beslut inklusive skötselplaner för naturreservat, natura 2000, kulturreservat och riksintressen naturvård/friluftsliv/ kulturmiljövård inom det planerade biosfärområde och som berör Länsstyrelsen i Dalarnas län" from from the County Administrative Board of Dalarna (*Länsstyrelsen Dalarnas län*), 1 page:

List of all decisions including management plans for nature reserve, Natura 2000, cultural heritage reserve and area of national interest for nature conservation / outdoor recreation / cultural heritage within the planned biosphere reserve and which concern the County Administrative Board of Dalarna.

The following objects in Dalarna County concern the proposed biosphere reserve.

Nature reserves (Naturreservat)

[List of reserves]

Natura 2000 sites (Natura 2000 områden)

[List of site]

Area of national interest for nature conservation (Riksintressen Naturvård)

[List of national interest]

Area of national interest for outdoor recreation (Riksintresse Friluftsliv)

[List of national interest]

Björn Forsberg Head of Nature Conservation Unit Dalarna County Administrative Board

Jemt Anna Eriksson Coordinator Dalarna County Administrative Board

This document has been approved digitally and is therefore without signatures.

19.4. List of land use and management/cooperation plans

List of current Structure Plans ($\ddot{o}versiktsplan$, $\ddot{O}P$) for the four municipalities part of the planned biosphere reserve:

- ÖP2030 Översiktsplan Ovanåkers kommun. Adopted by Ovanåker Municipality town council May 29 2017. https://www.ovanaker.se/download/18.444dfa2615f283ba9a68d86f/1508828711398/%C3%96P%202030_plandokument_lagakrafthandling_mini.pdf
- Översiktsplan för Ljusdals kommun. Adopted by Ljusdals Municipality town council February 22 2010. https://www.ljusdal.se/download/18.7b4b850a15065e32c0fbd82/1444983764935/1%20%C3%96versiktsplan.pdf
- Översiktsplan Bollnäs kommun. Adopted by Bollnäs Municipality town council December 14 2015. http://www.bollnas.se/images/SBK/Planer/oversiktsplan/oversiktsplan_Bollnas_kommun.pdf
- Översiktsplan Rättviks kommun. Adopted by Rättviks Municipality town council in 1992. A new Structure Plan is underway.

Land use and management/cooperation plan for Dalarna County, see Section 19.3.

English translation follows the swedish orginal.



Dnr 1694-18



Biosfärkandidatområde Voxnadalen Biosfärkontoret Ovanåkers kommun 828 80 Edsbyn

Information om beslutade skötselplaner i Gävleborgs län

I detta dokument redovisas beslutade skötselplaner för nationalparker, naturreservat, Natura 2000-områden, kulturreservat, UNESCO-världsarv och byggnadsminnen inom det planerade biosfärområdet Voxnadalen i Gävleborgs län.

Nationalpark

Inom det planerade biosfärområdet Voxnadalen i Gävleborgs län utgör följande område nationalpark beslutad enligt 4§ nationalparksförordningen (SFS 1987:938).

Name	Decision date	Date management plan
Hamra Nationalpark	2011-06-23	2011-06-23

Naturreservat

Inom det planerade biosfärområdet Voxnadalen i Gävleborgs län utgör följande områden naturreservat beslutade enligt 7 kap 4§ miljöbalken (SFS 1998:808).

Name	Decision date	Date management plan
Garpkölen	2009-09-29	2009-09-29
Gryssjömyran	2009-09-29	2009-09-29
Bursjöberget	2006-12-15	2006-12-15
Börningsberget	2013-11-11	2013-11-11
Näveråsens domänreservat	1996-12-10	1996-12-10
Näverheden	2009-12-01	2009-12-01
Storkvarnberget	2016-01-21	2016-01-21
Tornmyran	2017-06-15	2017-06-15
Hägenlammsmyran	2017-09-28	2017-09-28
Ålkarstjärnarna	2017-12-18	2017-12-18

Natura 2000-områden

Inom det planerade biosfärområdet Voxnadalen i Gävleborgs län utgör följande områden fastställda Natura 2000-områden.

Name	Type	Government's decision	Date conservation plan
		uccision	(date updated)
Börningsberget	SCI	2005-01-01	2005-08-12
Domnigsberger	SAC	2011-03-01	(2016-02-19)
Fräkentjärn	SCI	2005-01-01	2006-12-15
rakenijam	SAC	2011-03-01	(2017-03-15)
Fågelsjö	SCI	2005-01-01	2005-08-12
rageisjo	SAC	2011-03-01	
Grytaberget	SPA	2000-07-01	(2017-03-15) 2005-08-12
Of ytabelget	SCI	2005-01-01	
	SAC		(2017-01-20)
Gratabaraahrantan	SPA	2011-03-01	2005 00 12
Grytabergsbranten	SCI	2000-07-01	2005-08-12
	SAC	2005-01-01	(2017-01-20)
[Tö conformation		2011-03-01	2006 12 15
Hägenlammsmyran	SPA	2000-07-01	2006-12-15
	SCI	2005-01-01	(2016-11-04)
Z -1	SAC	2011-03-01	0006 10 15
Kolarsjöbäcken	SCI	2005-01-01	2006-12-15
r o	SAC	2011-03-01	(2016-10-21)
Lappmyråsen	SCI	2005-01-01	2006-12-15
r *110	SAC	2011-03-01	(2016-11-18)
Lillån	SCI	2005-01-01	2005-08-12
	SAC	2011-03-01	(2016-11-04)
Långtjärnsmyrorna-	SCI	2005-01-01	2006-12-15
Flåmhalsen	SAC	2011-03-01	(2016-11-18)
Morabo	SCI	2005-01-01	2005-08-12
	SAC	2011-03-01	(2017-03-15)
Näsudden	SCI	2005-01-01	2005-08-12
T00. 1004 to 4	SAC	2011-03-01	(2017-03-15)
Nätsjöbäcken	SCI	2005-01-01	2006-12-15
T11	SAC	2011-03-01	(2017-10-19)
Näveråsen	SCI	2005-01-01	2001-12-15
	SAC	2011-03-01	(2016-09-16)
Storkullen	SCI	2005-01-01	2006-12-15
	SAC	2011-03-01	(2017-03-27)
Stormyran-	SPA	2000-07-01	2006-12-15
Grannäsen	SCI	2005-01-01	(2016-09-16)
	SAC	2011-03-01	
Svansjömyran med	SPA	2002-01-01	2006-12-15
	COIL	2005 01 01	(2016 00 20)
del av Hamra nationalpark	SCI SAC	2005-01-01 2011-03-01	(2016-09-30)

Sässmanområdet	SPA	1996-12-01	2006-12-15 (2017-11-28)	
Tornmyran	SPA	2000-07-01	2005-08-12	
	SCI	2005-01-01	(2016-11-18)	
	SAC	2011-03-01		
Tulpans	SCI	2005-01-01	2005-08-12	
	SAC	2011-03-01	(2017-03-15)	
Voxnan	SCI	2005-01-01	2006-12-15	
	SAC	2011-03-01	(2017-11-17)	
Ålkarstjärnarna	SCI	2007-11-01	2006-12-15	
	SAC	2014-01-16	(2016-10-21)	

UNESCO Världsarv

Inom det planerade biosfärområdet Voxnadalen i Gävleborgs län är följande områden inskrivna på UNESCO:s världsarvslista.

madem militarina pa Oriebootis variabai vinibia.		
Name	Date of inscription	Date management plan
Fågelsjö gammelgård, Bortom Åa	2012-07-01	2003-09-24
Pallars	2012-07-01	2010-11-04
Jon-Lars	2012-07-01	2008-10-24

Kulturreservat

Inom det planerade biosfärområdet Voxnadalen i Gävleborgs län utgör följande område fastställt kulturreservat enligt 7 kap 9 § miljöbalken (SDS 1998:808).

Name	Decision date	Date management plan
Våsbo fäbodar	2008-06-09	2018-01-08

Byggnadsminnen

Inom det planerade biosfärområdet Voxnadalen i Gävleborgs län utgör följande områden fastställda byggnadsminnen enligt 3 kap 1 § kulturmiljölagen (SFS 1988:950).

Name	Decision date	Date management plan
Fågelsjö gammelgård,	2004-10-25	2003-09-24
Bortom Åa		
Pallars	2006-12-19	2010-11-04
Jon-Lars	1994-06-20	2008-10-24

Johanna Ehlin

Handläggare

Enheten för naturvård

Anna Sundberg

Handläggare

Enheten för samhällsutveckling

Translation of "Information om beslutade skötselplaner i Gävleborgs län" from the County Administrative Board of Gävleborg (*Länsstyrelsen Gävleborg*), 3 pages

Information regarding management plans in Gävleborg County

In this document official management plans for national parks, nature reserves, Natura 2000 sites, cultural heritage reserves, UNESCO World Heritage Sites and historic buildings within the planned Voxnadalen Biosphere Reserve and Gävleborg County are listed.

National Park (Nationalpark)

Within the planned Voxnadalen Biosphere Reserve and Gävleborg County the following area is designated National Park in accordance to the Swedish National Park Ordinance (4 §, SFS 1987:938).

[List with park]

Nature reserve (Naturreservat)

Within the planned Voxnadalen Biosphere Reserve and Gävleborg County the following areas are designated nature reserves in accordance to the Swedish Environmental Code (Ch. 7, 4 §, SFS 1998:808).

[List with reserves]

Natura 2000 sites (Natura 2000-områden)

Within the planned Voxnadalen Biosphere Reserve and Gävleborg County the following areas are designated Natura 2000-sites.

[List with sites]

UNESCO World Heritage Sites (UNESCO Världsarv)

Within the planned Voxnadalen Biosphere Reserve and Gävleborg County the following site is designated a UNESCO World Heritage Site.

[List with sites]

Cultural heritage reserve (Kulturreservat)

Within the planned Voxnadalen Biosphere Reserve and Gävleborg County the following area is designated a cultural heritage reserve in accordance to the Swedish Environmental Code (Ch. 7, 9 §, SDS 1998:808). [List with reserve]

Historic buildings (Byggnadsminnen)

Within the planned Voxnadalen Biosphere Reserve and Gävleborg County the following sites are designated a historical building in accordance to the Swedish Heritage Environment Act (Ch. 3, 1 §, SFS 1988:950).

[List with buildings]

Johanna Ehlin Officer Unit for Nature Conservation Gävleborg County Administrative Board Anna Sundberg Officer Unit for Societal Development Gävleborg County Administrative Board

19.5. Species list (to be annexed)

19.5.1. Characteristic species

Characteristic species are listed according to their habitats as described in section 11.5

Forests

Table 19.1: Characteristic forest species

Vascular plants		Red Listed Table 19.9
Pine	Pinus sylvestris	
Spruce	Picea abies	
Silver birch	Betula pendula	
Aspen	Populus tremula	
Willow	Salix caprea	
Rowan	Sorbus aucuparia	
Alder	Alnus incana	
Spring pasque flower	Pulsatilla vernalis	Χ
Ghost orchid	Epipogium aphyllum	
Creeping lady's tresses	Goodyera repens	X
Mosses and lichens		
Taigakolflarnlav	Carbonicola anthracophila	
Lung lichen	Lobaria pulmonaria '	X
Fungi		
Taigaporing	Inonotopsis subiculosa	Χ
Tallticka	Phellinus pini	Χ
Mammals	·	
Brown bear	Ursus arctos	Χ
Wolf	Canis lupus	X
Lynx	Lynx lynx	X
Wolverine	Gulo gulo	X
Flk	Alces alces	/\
Roe deer	Capreolus capreolus	
Birds		
Capercaillie	Tetrao urogallus	
Black grouse	Lyrurus tetrix	
Hazel grouse	Tetrastes bonasia	
Willow grouse	Lagopus lagopus	
Great grey owl	Strix nebulosa	X
Ural owl	Strix uralensis	
Boreal owl	Aegolius funereus	
Pygmy owl	Glaucidium passerinum	
Siberian jay	Perisoreus infaustus	
Goshawk	Accipiter gentilis	Χ
Wood sandpiper	Tringa glareola	· ·
Green sandpiper	Tringa ochropus	
Wood peckers	iga veinopas	
Garden warbler	Sylvia borin	
Common whitethroat	Sylvia communis	
Lesser whitethroat	Sylvia curruca	
Icterine warbler	Hippolais icterina	
Thrush nightingale	Luscinia luscinia	
River warbler	Locustella fluviatilis	Χ
izivei waibiei	LUCUSเซเเน กนิ่งเนิเเเเร	\wedge

Sparrow hawk	Accipiter nisus	
Common buzzard	Buteo buteo	
Honey buzzard	Pernis apivorus	X
Golden eagle	Aquila chrysaetos	

Lakes, rivers and streams

Table 19.2: Characterteristic species in lakes, rivers and streams

Vascular plants		Red Listed Table 19.9
Marsh clubmoss	Lycopodiella inundata	X
Pillwort		^
,,	Pilularia globulifera	
Avjepilört	Persicaria foliosa	
Molluscs		
Freshwater pearl mussel	Margaritifera margaritifera	X
Fish		
European eel	Anguilla anguilla	X
Brown trout	Salmo trutta	
Arctic charr	Salvelinus alpinus	
Perch	Perca fluviatilis	
Pike	Esox lucius	
Invertebrates		
Noble crawfish	Astacus astacus	X
Mammals		
Beaver	Castor fiber	
Otter	Lutra lutra	Χ
Birds		
White-throated dipper	Cinclus cinclus	
Red-thoated diver	Gavia stellata	Χ

Wetlands

Table 19.3: Characteristic species in wetlands

Vascular plants		Red Listed Table 19.9
Capitate sedge	Carex capitata	
Fibrous tussock-sedge	Carex appropinquata	
Fragrant orchid	Gymnadenia conopsea	
Narrow-leaved marsh- orchid	Dactylorhiza traunsteineri	
Early marsh-orchid	Dactylorhiza incarnata	
Club mosses	Lycopodiaceae	
Birds		
Common tea	Anas crecca	
Wigeon	Anas penelope	
Northern shoveler	Anas clypeata	
Wood sandpiper	Tringa glareola	
Greenshank	Tringa nebularia	
Common snipe	Gallinago gallinago	
Lapwing	Vanellus vanellus	

Yellow wagtail	Motacilla flava	
Meadow pipit	Anthus pratensis	X
River warbler	Locustella fluviatilis	Χ
Common grasshopper	Locustella naevia	
Warbler		
Common reed bunting	Emberiza schoeniclus	Χ
Short-eared owl	Asio flammeus	
Long-eared owl	Asio otus	
Corncrake	Crex crex	Χ
Whinchat	Saxicola rubetra	X
Northern wheatear	Oenanthe oenanthe	
Goldfinch	Carduelis carduelis	
Marsh harrier	Circus aeruginosus	
Hobby	Falco subbuteo	
Kestrel	Falco tinnunculus	

Grassland

Table 19.4: Characteristic species in grassland

Vascular plants		Red Listed Table 19.9
Alpine bistort	Bistorta vivipara	
Greater bur-marigold	Bidens radiata	Χ
Meadow rue	Thalictrum simplex	
Needle spike-rush	Eleocharis acicularis	
Bitter-vetch	Lathyrus linifolius	
Fungi		
Dark purple earth	Microglossum atropurpureum	Χ
tongue		
Honey waxcap	Hygrocybe reidii	
Invertebrates		
Spotted caddis fly	Semblis phalaenoides	
Butterflies		
Long-horned beetles	Cerambycidae	
Mammals		
Hare	Lepus europaeus	
Cattle	Bos taurus	
Sheep	Ovis aries	
Horse	Equus caballus	
	•	
Birds		
Skylark	Alauda arvensis	Χ
Whinchat	Saxicola rubetra	Χ
Northern wheatear	Oenanthe oenanthe	
Reed bunting	Emberiza schoeniclus	Χ
Ortolan bunting	Emberiza hortulana	Χ
Hen harrier	Circus cyaneus	Χ
	en eas egamens	, .

Farmland

Table 19.5: Characteristic species in farmland

		Red Listed
Vascular plants		Table 19.9
Oats	Avena sativa	
Barley	Hordeum vulgare	
Wheat	Triticum aestivum	
Meadow fescue	Festuca pratensis	
Timothy	Phleum pratense	
Red clover	Trifolium pratense	
Invertebrates		
Bumblebees	Bombus	
Däggdjur		
Field vole	Microtus agrestis	
Common shrew	Sorex araneus	

Communities

Table 19.6: Characteristic species for built areas

		Red Listed
Vascular plants		Table 19.9
Norway maple	Acer platanoides	
Birch	Betula pendula	
Rowan	Sorbus aucuparia	
Common toadflax	Linaria vulgaris	
Wild lupin	Lupinus polyphyllys	
Rosebay willowherb	Chamerion angustifolium	
Tansy	Tanacetum vulgare	
Mammals		
Hedgehog	Erinaceus europaeus	_
Squirrel	Sciurus vulgaris	
Birds		
Common swift	Apus apus	X
Blackbird	Turdus merula	
Willow warbler	Phylloscopus trochilus	
Barn swallow	Hirundo rustica	
House martin	Delichon urbicun	Χ
House sparrow	Passer domesticus	

19.5.2. Red Listed Species

This list contains all species that have been observed at least once in the area, are listed on the national red list, *Rödlista 2015*, and have been reported to Artportalen. International red-listing by IUCN, listing in the EU Habitats Directive or EU Birds Directive is noted. Abbreviations in table:

Int International red-listingSwe National red-listing

AH, **F** EU Habitats Directive and EU Birds Directive. These are the abbreviations used in the Swedish implementation of the Directives (*Artskyddsförordningen*):

- B The species is of interest at a Union level and specific protection areas (Birds Directive) or Priority Habitats (Habitats Directive) need to be designated. It is listed in Appendix 1 in the Birds Directive or in Appendix 2 in the Habitats Directive.
- **P** A priority species in the Habitats Directive. The species is listed in Appendix 2 in the Habitats Directive.
- N The species requires special protection according to the Habitats Directive. It is listed in Appendix 4 in the Habitats Directive.
- F The species is of such an interest at a Union level that special administrative measures must be taken if the species is collected in nature or if the area is to be developed. It is listed in Appendix 5 in the Habitats Directive.

Table 19.9: Red-listed species

Common name	Latin name	Int	Swe	AH, F
Vascular plants				
Marsh clubmoss	Lycopodiella inundata	LC	NT	
Northern moonwort	Botrychium boreale		NT	
Common moonwort	Botrychium lunaria		NT	
Multifid moonwort	Botrychium multifidum		NT	
Pillwort	Pilularia globulifera	LC	VU	
Arrowhead	Sagittaria sagittifolia	LC	NT	
Creeping lady's tresses	Goodyera repens		NT	
Hudson bay sedge	Carex heleonastes	DD	EN	
Drooping woodreed	Cinna latifolia		VU	B, N
Meadow grass (remota)	Poa remota		NT	
Spring pasque flower	Pulsatilla vernalis	LC	EN	
Pygmyweed	Crassula aquatica		NT	
Brown moor clover	Trifolium spadiceum		NT	
Burnet rose	Rosa spinosissima		RE	
Wych elm	Ulmus glabra		CR	
(Sw) Nordslamkrypa	Elatine orthosperma		VU	
(Sw) Ävjepilört	Persicaria foliosa		NT	B, N
Bird's-eye primrose	Primula farinosa		NT	,
Fragrant bedstaw	Galium triflorum	LC	NT	
Field gentian	Gentianella campestris subsp. campestris		EN	
Mudwort	Limosella aquatica	LC	NT	
Bristly bellflower	Campanula cervicaria		NT	
Greater bur-marigold	Bidens radiata		VU	
(Sw) Kopparbergsfibbla	Hieracium cuprimontanum		EN	
(Sw) Gripfibbla	Hieracium gripharium		EN	
(Sw) Lofibbla	Hieracium subterscissum		VU	
(Sw) Stor hagfibbla	Hieracium megavulgatum		NT	
(Sw) Smyckefibbla	Hieracium ornatum		NT	
Mosses				
Ovate tetrodontium moss	Tetrodontium ovatum		VU	
Thick-nerved apple-moss	Philonotis calcarea		NT	
(Sw) Liten trumpetmossa	Tayloria tenuis		NT	_
Slender green feather moss	Hamatocaulis vernicosus		NT	В
(Sw) Blå säckmossa	Calypogeia azurea		NT	
(Sw)Vedsäckmossa	Calypogeia suecica		VU	
A liverwort	Cephalozia affinis		NT	
cephalozia	Cephalozia catenulata		NT	
A liverwort	Anastrophyllum hellerianum		NT	
Michaux's anastrophyllum	Anastrophyllum michauxii		NT	

Small notchwortLophozia ascendensVUDelicate notchwortLophozia capitataNT(Sw) VedflikmossaLophozia longifloraNTPointed earwortScapania apiculataENShort-stemmed earwortScapania brevicaulisVUCarinthian earwortScapania carinthiacaENGlaucous-headed earwortScapania glaucocephalaENLichenNeedle lichenChaenotheca gracillimaNTNeedle lichenChaenotheca subroscidaNT(Sw) Blågrå svartspikChaenothecopsis fennicaNTChaenothecopsis lichenChaenothecopsis nanaNTchaenothecopsis lichenChaenothecopsis viridialbaNTsphinctrina lichenSphinctrina anglicaEN	
(Sw) VedflikmossaLophozia longifloraNTPointed earwortScapania apiculataENShort-stemmed earwortScapania brevicaulisVUCarinthian earwortScapania carinthiacaENBGlaucous-headed earwortScapania glaucocephalaENLichenNTNTNeedle lichenChaenotheca gracillimaNTNeedle lichenChaenotheca subroscidaNT(Sw) Blågrå svartspikChaenothecopsis fennicaNTChaenothecopsis lichenChaenothecopsis nanaNTchaenothecopsis lichenChaenothecopsis viridialbaNT	
Pointed earwort Short-stemmed earwort Scapania apiculata Scapania brevicaulis VU Carinthian earwort Glaucous-headed earwort Scapania glaucocephala EN B Chaenotheca gracillima Needle lichen Needle lichen Chaenotheca subroscida (Sw) Blågrå svartspik Chaenothecopsis fennica NT Chaenothecopsis lichen Chaenothecopsis nana Chaenothecopsis lichen Chaenothecopsis viridialba NT	
Short-stemmed earwort Carinthian earwort Scapania brevicaulis VU Carinthian earwort Scapania carinthiaca EN B Glaucous-headed earwort Scapania glaucocephala EN Lichen Needle lichen Needle lichen Chaenotheca gracillima NT Needle lichen Chaenotheca subroscida (Sw) Blågrå svartspik Chaenothecopsis fennica NT Chaenothecopsis lichen Chaenothecopsis nana NT Chaenothecopsis lichen Chaenothecopsis viridialba	
Carinthian earwort Glaucous-headed earwort Scapania glaucocephala EN Lichen Needle lichen Needle lichen Chaenotheca gracillima NT Needle lichen Chaenotheca subroscida (Sw) Blågrå svartspik Chaenothecopsis fennica Chaenothecopsis lichen Chaenothecopsis nana NT Chaenothecopsis lichen Chaenothecopsis viridialba	
Lichen Chaenotheca gracillima NT Needle lichen Chaenotheca gracillima NT Needle lichen Chaenotheca subroscida NT (Sw) Blågrå svartspik Chaenothecopsis fennica NT Chaenothecopsis lichen Chaenothecopsis nana NT chaenothecopsis lichen Chaenothecopsis viridialba NT	
LichenNeedle lichenChaenotheca gracillimaNTNeedle lichenChaenotheca subroscidaNT(Sw) Blågrå svartspikChaenothecopsis fennicaNTChaenothecopsis lichenChaenothecopsis nanaNTchaenothecopsis lichenChaenothecopsis viridialbaNT	
Needle lichenChaenotheca gracillimaNTNeedle lichenChaenotheca subroscidaNT(Sw) Blågrå svartspikChaenothecopsis fennicaNTChaenothecopsis lichenChaenothecopsis nanaNTchaenothecopsis lichenChaenothecopsis viridialbaNT	
Needle lichenChaenotheca subroscidaNT(Sw) Blågrå svartspikChaenothecopsis fennicaNTChaenothecopsis lichenChaenothecopsis nanaNTchaenothecopsis lichenChaenothecopsis viridialbaNT	
(Sw) Blågrå svartspikChaenothecopsis fennicaNTChaenothecopsis lichenChaenothecopsis nanaNTchaenothecopsis lichenChaenothecopsis viridialbaNT	
Chaenothecopsis lichenChaenothecopsis nanaNTchaenothecopsis lichenChaenothecopsis viridialbaNT	
chaenothecopsis lichen Chaenothecopsis viridialba NT	
sphinctrina lichen Sphinctrina analica FN	
Sprinicum ungued LN	
(Sw) Blanksvart spiklav Calicium denigratum NT	
Notaris' soot lichen <i>Cyphelium notarisii</i> EN	
Soot lichen Cyphelium tigillare NT	
(Sw) Kolflarnlav Carbonicola anthracophila NT	
(Sw)Mörk kolflarnlav Carbonicola myrmecina NT	
Parasite cup lichen Cladonia parasitica NT	
(Sw) Allékantlav Lecanora impudens VU	
Witch's hair lichen Alectoria sarmentosa NT	
Twocolor horsehair lichen Bryoria bicolor EN	
Spiny gray horsehair lichen Bryoria nadvornikiana NT	
Mountain oakmoss lichen Evernia divaricata VU	
Powdered tube lichen <i>Hypogymnia bitteri</i> NT	
Wolf lichen Letharia vulpina NT	
Norwegian ragged lichen Platismatia norvegica VU	
(Sw)Ladkantlav Protoparmelia oleagina VU	
(Sw) Gropig skägglav Usnea barbata VU	
(Sw) Långskägg Usnea longissima VU	
Hedlund's dot lichen Micarea hedlundii VU	
(Sw) Mjölig dropplav Cliostomum leprosum NT	
(Sw) Trådbrosklav Ramalina thrausta EN	
(Sw) Vedflamlav Ramboldia elabens NT	
(Sw) Staketflamlav Ramboldia insidiosa VU	
(Sw) Vedskivlav Hertelidea botryosa NT	
(Sw) Skorpgelélav Rostania occultata NT	
Effervescent tarpaper lichen Collema furfuraceum NT	
Jelly lichen Collema curtisporum VU	
Jelly lichen Collema subflaccidum EN	
Jelly lichen Collema subnigrescens NT	
Lung lichen Lobaria pulmonaria NT	
Textured lungwort lichen Lobaria scrobiculata NT	
(Sw) Staketflarnlav Pycnora praestabilis VU	
Ahlner's microcalicium lichen <i>Microcalicium ahlneri</i> NT	
(Sw) Solfjäderlav Cheiromycina flabelliformis NT	
Fungi	
Dark purple earth tongue Microglossum atropurpureum VU	
Witches Cauldron Sarcosoma globosum NT VU	
(Sw) Gammelgransskål Pseudographis pinicola NT	
(Sw) Vaddporing Anomoporia kamtschatica NT	
Pendent bracket Irpicodon pendulus NT	
(Sw)Vridfingersvamp Clavaria amoenoides VU	
Smoky spindles Clavaria fumosa NT	
(Sw) Brun fingersvamp Clavaria pullei EN	

Common name	Latin name	Int	Swe	AH,
Magenta coral	Clavaria zollingeri		VU	
Sw) Gyllenspindling	Cortinarius aureofulvus		VU	
Sw) Puderspindling	Cortinarius aureopulverulentus		NT	
Sw) Blekspindling	Cortinarius caesiostramineus		NT	
Sw) Porslinsblå spindling	Cortinarius cumatilis		VU	
Sw) Kopparspindling	Cortinarius cupreorufus	NT	VU	
Sw) Doftskinn	Cystostereum murrayi		NT	
Sw) Hagnopping	Entoloma turci		NT	
Scarlet waxy cap	Hygrocybe punicea		NT	
Spicy knight	Tricholoma matsutake		VU	
Św) Gröntagging	Kavinia alboviridis		NT	
Sw) Gultoppig fingersvamp	Ramaria testaceoflava		NT	
Sw) Vitplätt	Chaetodermella luna		NT	
Sw) Tallstocksticka	Osmoporus protractus		VU	
Sw) Kolticka	Gloeophyllum carbonarium		EN	
Sw) Stjärntagging	Asterodon ferruginosus		NT	
Sw)Taigaporing	Inonotopsis subiculosa		VU	
Sw) Harticka	•		NT	
Sw) Granticka	Onnia leporina Phollipus chrusoloma		NT	
	Phellinus chrysoloma			
Sw) Ullticka	Phellinus ferrugineofuscus		NT NT	
Sw) Gränsticka	Phellinus nigrolimitatus		NT	
Sw) Tallticka	Phellinus pini		NT	
Sw) Stor aspticka	Phellinus populicola		NT	
Sw) Violmussling	Trichaptum laricinum		NT	
Sw) Lappticka	Amylocystis lapponica		VU	
Sw) Fläckporing	Antrodia albobrunnea		VU	
Sw) Urskogsporing	Antrodia infirma		EN	
Sw) Urskogsticka	Antrodia primaeva		EN	
Sw) Veckticka	Antrodia pulvinascens		NT	
Sw) Kritporing	Antrodia crassa/creatcea		CR	
Sw) Rosenticka	Fomitopsis rosea		NT	
Sw) Lateritticka	Postia lateritia		VU	
Sw) Laxporing	Rhodonia placenta		VU	
Sw) Vågticka	Spongiporus undosus		VU	
Soft bracket	Leptoporus mollis		NT	
Sw) Laxgröppa	Byssomerulius albostramineus		VU	
Sw) Laxticka	Hapalopilus aurantiacus		VU	
Sw) Rynkskinn	Phlebia centrifuga		VU	
Sw) Kådvaxskinn	Phlebia serialis		NT	
Sw) Asptagging	Radulodon erikssonii		VU	
			NT	
Sw) Kristallporing	Gelatoporia subvermispora Odonticium romellii			
Sw) Nordtagging			NT VU	
Sw) Gräddporing	Cinereomyces lenis			
Aniseed polypore	Haploporus odorus		VU	
Sw) Gräddticka	Perenniporia subacida		VU	
Sw) Kristallticka	Skeletocutis stellae		VU	
Sw) Ostticka	Skeletocutis odora		VU	
Sw) Ulltickeporing	Skeletocutis brevispora		VU	
Sw) Grantickeporing	Skeletocutis chrysella		VU	
. 3	Skeletocutis borealis		DD	
Sw) Sprickporing	Diplomitoporus crustulinus		VU	
Sw) Blackticka	Junghuhnia collabens		VU	
Sw) Kandelabersvamp	Artomyces pyxidatus		NT	
Coral tooth	Hericium coralloides		NT	
Spruce tooth	Bankera violascens		NT	
Drab tooth	Bankera fuligineoalba		NT	
Grey falsebolete	Boletopsis grisea		VU	
Orange tooth	Hydnellum aurantiacum		NT	

Common name	Latin name	Int	Swe	AH, F
Blue tooth	Hydnellum caeruleum		NT	
(Sw) Gul taggsvamp	Hydnellum geogenium		NT	
(Sw) Smalfotad taggsvamp	Hydnellum gracilipes	VU	VU	
(Sw) Dofttaggsvamp	Hydnellum suaveolens Phellodon connatus		NT NT	
(Sw) Svartvit taggsvamp Black tooth	Phellodon connatus Phellodon niger		NT	
(Sw) Tajgataggsvamp	Phellodon secretus		VU	
(Sw) Bitter taggsvamp	Sarcodon fennicus		VU	
Bitter tooth	Sarcodon scabrosus		NT	
(Sw) Motaggsvamp	Sarcodon squamosus		NT	
(Sw) Hornvaxskinn	Crustoderma corneum		NT	
(Sw) Rostskinn	Crustoderma dryinum		VU	
Roothole rosette	Stereopsis vitellina		VU	
Invertebrates				
Powder-post beetle	Stephanopachys substriatus		NT	В
A Llnghorned beetle	Tragosoma depsarium		NT	
(Sw) Reliktbock	Nothorhina muricata		NT	
(Sw) Guldkantad rörbock	Donacia aureocincta		DD	
A lead and the leader	Mantura rustica		NT	
A bark-gnawing beetle	Calitys scabra		NT VU	
(Sw) Stubbfuktbagge	Cryptophagus lysholmi Atomaria alpina		NT	
(Sw) Svartvingad svampbagge	Leiestes seminiger		NT	
(Sw) Granbarkmögelbagge	Enicmus planipennis		NT	
(5W) Granbarkinogetbagge	Corticaria interstitialis		NT	
	Corticaria polypori		NT	
	Gonotropis dorsalis		NT	
(Sw) Stor plattnosbagge	Platyrhinus resinosus		NT	
(Sw) Stor sumpvivel	Lixus paraplecticus		NT	
(Sw) Cholodkovskys bastborre	Carphoborus cholodkovskyi		NT	
Sharp-dentated bark beetle	lps acuminatus		NT	
(Sw) Tallfjällknäppare	Danosoma conspersum		NT	
(Sw) Svart ögonknäppare	Denticollis borealis		NT	
(Sw) Sexstrimmig plattstumpbagge	Eblisia minor		NT	
(Sw) Heddyngbagge	Aphodius sordidus		NT	
A rove beetle	Olisthaerus substriatus		NT	
	Dropephylla clavigera		NT	
(Sw) Tiefläckig vodsvemphagge	Scaphisoma subalpinum		NT NT	
(Sw) Tiofläckig vedsvampbagge (Sw) Rödhalsad vedsvampbagge	Mycetophagus decempunctatus Mycetophagus fulvicollis		NT	
(5W) Rodridtsdd Vedsvaiiipbagge	Dolichocis laricinus		NT	
(Sw) Gulbandad brunbagge	Orchesia fasciata		NT	
(Sw) Gropig brunbagge	Zilora ferruginea		NT	
(Sw) Gransvartbagge	Bius thoracicus		VU	
(Sw) Tvåfärgad barksvartbagge	Corticeus bicolor		NT	
(Sw) Tallbarksvartbagge	Corticeus fraxini		VU	
(Sw) Mindre barkplattbagge	Pytho abieticola		VU	
(Sw) Urskogsvedfluga	Xylophagus kowarzi		NT	
(Sw) Silversandbi	Andrena argentata		NT	
(Sw)Tallvägstekel	Dipogon vechti		NT	
(Sw) Baltiskt skogsfly	Xestia baltica		NT	
(Sw) Turkos blåvinge	Aricia nicias		VU	
(Sw) Skiktdynemott	Apomyelois bistriatella		NT NT	
(Sw) Jättesvampmal	Scardia boletella	EN	NT EN	B, F
Freshwater pearl mussel Geyer's whorl snail	Margaritifera margaritifera Vertigo geyeri	LC	en NT	В, F В
Noble crayfish	Astacus astacus	VU	CR	F
Hobic cragion	, istacus ustacus	1 **	CIV	•

Fish European eet Anguilla anguilla CR CR CR	Common name	Latin name	Int	Swe	AH, F
Bean goose Anser fabalis	Fish				
Bean goose	European eel	Anguilla anguilla	CR	CR	
Bean goose					
Tundra bean-goose Anser fabalis rossicus NT Northern pinitail Anos acusta LC VU Cariganey Anos querquedula LC VU Common pochard Aythya ferina VU VU Common pochard Aythya ferina VU VU Common qual Cotarnix coturnix LC NT Common qual Cotarnix coturnix LC NT Red-throated loan Gavia stellata LC NT B Bittern Botaurus stellaris LC NT B White Stork Ciconia ciconia LC CR R Honey buzzard Pernis opivorus LC NT B Black kite Milvas migrans LC NT B Black kite Milvas migrans LC NT B White-failed sea-eagle Holiaceetus albicilla LC NT B Hen parter Circus cyaneus LC NT B Witte-sull de sea-eagle <t< td=""><td></td><td>A</td><td>1.0</td><td>N I T</td><td></td></t<>		A	1.0	N I T	
Northern piniail Anas acuta Garganey Ants querquedula LC VU Common pochard Aythya ferina VU VU White-winged acoter Melonitta fusco VU NT Common quail Coturnix coturnix LC NT Red-throated loon Gavia stellata Bittern Botaurus stellaris LC NT Bittern Botaurus stellaris LC NT Bittern Botaurus stellaris LC NT Bittern White-stork Honey buzzard Perins apivorus LC NT Bilack kite Milivas migrans LC NT B Northern goshawk Accipiter gentilis Northern goshaw Accipiter gentilis Northern goshaw Accipiter gen			LC		
Garganey Anas querquedula LC VU Common pochard Aythya ferina VU Common pochard LC Willya marila LC Will White-winged acoter Common quail Common quai		_	1.0		
Common pochard Greater acaup Aythya ferina Aythya ferina LC VU White-winged acoter Common quail Red-throated loon Bittern Botourus stellaria Bittern Botourus stellaria Black kite Milvus migrans Hen harrier Circus cyaneus Northern goshawk Accipiter gentilis Northern goshaw Northern goshaw Northern goshaw Northern g	•				
Greater acaup White-winged acoter Melanita fusca With NT Common quail Coturnix coturnix LC NT Red-throated loon Grovia stellata Bittern Botaurus stellata White stork Ciconia ciconia LC NT B Bittern White stork Ciconia ciconia LC NT B Black Kate Milvus migrans White-tailed sea-eagle Haliaeetus albicilla LC NT B White-tailed sea-eagle Haliaeetus albicilla LC NT B Northern geshawk Accipier genitilis LC NT B Rough-legged buzzard Buteo lagopus LC NT B Rough-legged buzzard Golden eagle Aquila chrysaetos LC NT B Rough-legged buzzard Golden eagle Aquila chrysaetos LC NT B Spotted crake Porzana porzana LC VU B Corncrake Crex crex Colidris pugnax LC VU Great snipe Gallinago media NT NT B Black-tailed godwit Limosa limosa Black-tailed godwit Limosa lapponica NT VU B Eurasian curlew Lesser black-backed Gull Lerus argentatus Lerus fuscus LC NT B Black term Childroines niger LC VU Black term Common switl Apus apus LC VU B Common switl Apus apus LC VU B Common switl Apus apus LC VU B Common hoopoe Upupa epops LC NT Black woodpecker Picus viridis LC NT B Common hoopoe Upupa epops LC NT B Collared sand martin Delichon urbicum LC NT Northern house martin		• •			
White-winged acoter Common quall Coturnix coturnix Coturn					
Common quait Red-throated loon Gavia stellata Red-throated loon Re					
Red-throated loon Bittern Botourus stellata LC NT B Bittern Botourus stellaris LC NT B Honey buzzard Pernis apivorus LC NT B Black kite Milvus migrams LC EN B Black kite Milvus migrams LC EN B Black kite Milvus migrams LC NT B Hen harrier Circus cyaneus LC NT B Hen harrier Circus cyaneus LC NT B Northern goshawk Accipiter gentilis LC NT B Northern goshawk Accipiter gentilis LC NT B Northern goshawk Accipiter gentilis LC NT B Peregrine falcon Buteo lagopus LC NT B Peregrine falcon Falco peregrinus LC NT Lesser black-backed Gull Larus fuscus LC NT Lesser black-backed Gull Larus fuscus LC NT Lesser black-backed Gull Larus fuscus LC NT B Pering gull Lorus argentatus LC VU B Peregrine falcon Milvi Ruscus LC NT B Peregrine falcon Milvi Ruscus LC NT B Peregrine falcon Milvi Ruscus Ruscus LC NT B Peregrine falcon Milvi Ruscus R					
Bittern Botaurus stellaris LC NT B White stork Ciconia ciconia LC C R B Honey buzzard Pernis apivorus LC NT B Black kite Milvus migrans LC EN B White-tailed sea-eagle Holiaeetus albicilla LC NT B Northern goshawk Accipiter gentilis LC NT B Northern goshawk Accipiter gentilis LC NT B Rough-legged buzzard Buteo lagopus LC NT B Colden eagle Aquila chrysaetos LC NT B Peregrine falcon Falco peregrinus LC NT B Spotted crake Porzana porzana LC VU B Spotted crake Porzana porzana LC VU B Black-tailed godwit Limosa lapponica NT NT B Bar-tailed godwit Limosa lapponica NT VU B Eurasian curlew Numenius arquata NT NT Lessen black-backed Gull Larus argentatus LC VU B Black tern Childonias niger LC VU B Black tern Childonias niger LC VU B Creat grey owl Strix nebulosa LC VU B Creat grey owl Strix nebulosa LC NT B Common swift Apus apus LC VU B Common swift Apus apus LC VU B Common hoopoe Upupa epops LC RE Cree woodpecker Dryocopus martius LC NT B Black modepecker Dryocopus martius LC NT B Black modepecker Dryocopus martius LC NT B Common house martin Deliction urbicum LC VU Read-trior point in the service of the control of the co					D
White stork					
Honey buzzard Pernis apivorus LC NT B Black kite Milvus migrans LC EN B Hen harrier Circus cyoneus LC NT B Rough-legged buzzard Buteo lagopus LC NT B Rough-legged buzzard Buteo lagopus LC NT B Peregrine falcon Falco peregrinus LC NT B Peregrine falcon Falco peregrinus LC NT B Rough-legged buzzard Coverage LC NT B Rough-legged buzzard LC NT Rough-legged buzza					
Black kite Milvus migrans LC EN B White-tailed sea-eagle Holloaeetus albicilla LC NT B Hen harrier Circus cyaneus LC NT B Northern goshawk Accipiter gentilis LC NT B Rough-legged buzzard Buteo lagopus LC NT B Peregrine falcon Falco peregrinus LC NT B Peregrine falcon Falco peregrinus LC NT B Spotted crake Porzana porzana LC VU B Corncrake Crex crex LC NT B Ruff Calidris pugnax LC VU Great snipe Gallinago media NT NT B Black-tailed godwit Limosa limosa NT CR Bar-tailed godwit Limosa limosa NT CR Bar-tailed godwit Limosa limosa NT NT B Eurasian curlew Numenius arquata NT NT Lesser black-backed Gull Larus uscus LC NT B Black tern Childonius niger LC VU B Eagle-owl Bubo bubo LC VU B Creat grey owl Strix nebulosa LC VU B Common swift Apus apus LC VU B Common swift Apus apus LC VU B Black woodpecker Picus wiridis LC NT B Sky lark Alauda arvensis LC NT B Sky lark Alauda arvensis NT NT NT S Red-throated pipit Anthus cervinus LC NT S Great reed-warbler Acroeephalus arundinaceus LC NT S Regulus reegulus regulus LC NT S Regulus reegulus LC NT S Regulus regulus LC NT S Regulus regu					
White-tailed sea-eagle Haliaeetus albicilla LC NT B Hen harrier Circus eyaneus LC NT B Northern goshawk Accipiter gentiliis LC NT B Northern goshawk Accipiter gentiliis LC NT B Rough-legged buzzard Buteo lagopus LC NT Golden eagle Aquila chrysaetos LC NT B Peregrine falcon Falco peregrinus LC NT B Spotted crake Porzana porzana LC VU B Corncrake Crex crex LC NT B Callaris pugnax LC VU B Callaris pugnax LC VU Great snipe Gallinago media NT NT B Black-tailed godwit Limosa limosa NT CR Ba-tailed godwit Limosa limosa NT CR B-tarialed godwit Limosa lapponica NT VU B Eurasian curlew Numenius arquata NT NT Lessen black-backed Gull Larus fuscus LC VU B Larus argentatus LC VU B Larus argentatus LC VU B Back tern Childonias niger LC VU B B Eagle-owl Bubo bubo LC VU B Common swift Apus apus LC VU B Common swift Apus apus LC VU B Common hoopoe Upupa epops LC RE Green woodpecker Picus viridis LC NT B Black woodpecker Picus viridis LC NT B Collared sand martin Riparia riparia LC NT B Collared sand martin Riparia riparia LC NT B Collared sand martin Riparia riparia LC NT Northern house martin Delichon urbicum LC NT Red-throated pipit Anthus pratensis NT NT NT Red-throated pipit Anthus pratensis LC NT Northern house martin Delichon urbicum LC NT Northern house martin Phylloscopus borealis LC NT Northern house martin Phylloscopus borealis LC NT Northern nutcracker Phylloscopus borealis LC NT Northern nutcracker Phylloscopus borealis LC NT Northern nutcracker Northera Northera Northera CLC NT N		,			
Hen harrier Circus cyaneus LC NT B Northern goshawk Accipiter genitilis LC NT B Rough-legged buzzard Buteo lagopus LC NT Colden eagle Aquila chrysoetos LC NT B Peregrine falcon Falco peregrinus LC NT B Spotted crake Porzana porzana LC VU B Corncrake Crex crex LC NT B Ruff Calidris pugnox LC VU Creat snipe Callinago media NT NT B Black-tailed godwit Limosa lapponica NT VU B Eurasian curlew Numenius arquata NT NT CR Lesser black-backed Gull Larus fuscus LC VU B Eagle-owl Bubo bubo LC VU B Creat grey owl Strix nebulosa LC VU B Common swift Apus apus LC VU B Common hoopoe Upupa epops LC RE Common hoopoe Upupa epops LC RE Creen woodpecker Picus viridis LC NT Black woodpecker Dendrocopos minor LC NT Black woodpecker Dendrocopos minor LC NT Collared sand martin Delichon urbicum LC NT Northern house martin Delichon urbicum LC NT Red-throated pipit Anthus crevinus LC NT Red-throated pipit Anthus pratensis NT NT Red-throated pipit Anthus crevinus LC NT Red-throated pipit Anth					
Northern goshawk Rough-legged buzzard Buteo lagapus Colden eagle Peregrine falcon Spotted crake Porzana porzana Porzana porzana Porzana porzana LC NT B Ruff Calidris pugnax LC NT B Ruff Calidris pugnax LC VU Great snipe Bar-tailed godwit Limosa limosa Bar-tailed godwit Limosa limosa LC NT B Bar-tailed godwit Limosa lapponica NT VU B Eurastan curlew Numenius arquata NT NT Lesser black-backed Gull Larus argentatus LC VU B Black tern Childonias niger LC VU B Creat grey owl Strix nebulosa Common swift Apus apus Common hoopoe Upupa epops LC RE Creen woodpecker Picus viridis Black woodpecker Dendrocopos minor Three-toed woodpecker Picus viridis Northern house martin Red-throated pipit Anthus pardensis NT NT Red-throated pipit Anthus pardensis LC NT Black rend Roll Arous argenia LC VU Roll Anthus pardensis NT NT Roll C NT					
Rough-legged buzzard Golden eagle Aquila chrysaetos LC NT B Peregrine falcon Falco peregrinus LC NT B Spotted crake Porzana porzana LC VU B Corncrake Crex crex Crex crex LC NT B Ruff Calidris pugnax LC VU Great snipe Gallinago media NT NT B Black-tailed godwit Limosa limosa NT CR Bar-tailed godwit Limosa lapponica NT VU B Lesser black-backed Gull Larus fuscus LC NT Herring gull Larus fuscus LC VU Black tern Chlidonias niger LC VU Black tern Common swift Apus apus Common swift Apus apus Common hoopoe Upupa epops Creen woodpecker Picoides tridactylus Black woodpecker Picoides tridactylus Ryparia riporia NT NT B Black woodpecker Picoides tridactylus Ryparia riporia LC NT NT Red-throated pipit Anthus pratensis NT NT Red-throated pipit Anthus pratensis NT NT Artic warbler Acrocephalus arundinaceus LC NT Regulus regulus LC NT Red-throated pipit Arcocephalus dumetorum Arcocephalus dumetorum Arcocephalus dumetorum LC NT Red-throated pipit Anthus pratensis Regulus regulus Regulus regulus Regulus regulus Rorthern nutcracker Nucifraga caryocatactes LC NT Northern nutcracker					
Golden eagle Aquila chrysaetos LC NT B Peregrine falcon Falco peregrinus LC NT B Spotted crake Porzana porzana LC VU B Corncrake Crex crex LC NT B Ruff Calidris pugnax LC VU Great snipe Gallinago media NT NT B Black-tailed godwit Limosa limosa NT CR Bar-tailed godwit Limosa lapponica NT VU B Eurasian curlew Numenius arquata NT NT NT Lesser black-backed Gull Larus fuscus LC VU Black tern Chlidonius niger LC VU B Eagle-owl Bubo bubo LC VU B Creat grey owl Strix nebulosa LC VU B Kingfisher Alcedo atthis LC VU B Common swift Apus apus LC VU B Black woodpecker Picus viridis LC NT Black woodpecker Dendrocopos minor LC NT Black woodpecker Picoides tridactylus LC NT Collared sand martin Riparia riparia LC NT Northern house martin Delichon urbicum LC NT Blyth's reed-warbler Acrocephalus arundinaceus LC NT Black worbler Phylloscopus torkuisi LC NT Blyth's reed-warbler Acrocephalus arundinaceus LC NT Blyth's reed-warbler Acrocephalus arundinaceus LC NT Black worbler Phylloscopus torkuisi LC NT Blyth's reed-warbler Acrocephalus arundinaceus LC NT Black redstart Phoenicurus ochruros LC NT Black redstart LC NT Northern nutcracker Nucifraga caryocatactes LC NT Northern nutcracker Nucifraga caryocatactes					Ь
Peregrine falcon Falco peregrinus LC NT B Spotted crake Porzana porzana LC VU B Corncrake Crex crex LC NT B Ruff Calidris pugnax LC VU Great snipe Gallinago media NT NT B Black-tailed godwit Limosa limosa NT CR Bar-tailed godwit Limosa lapponica NT VU B Eurasian curlew Numenius arquata NT NT Lesser black-backed Gull Larus fuscus LC NT Herring gull Larus argentatus LC VU B Back tern Chlidonias niger LC VU B Creat grey owl Strix nebulosa LC VU B Common swift Apus apus LC VU B Kingfisher Alcedo atthis LC VU B Black woodpecker Picus viridis LC NT Black woodpecker Dendrocopos minor LC NT B Lesser spotted woodpecker Picoides tridactylus LC NT B Sky lark Alauda arvensis LC NT Collared sand martin Riparia riparia LC NT Northern house martin Delichon urbicum LC NT Red-throated pipit Anthus cervinus LC NT Red-throated pipit Anthus cervinus LC NT Great reed-warbler Acrocephalus dumetorum LC NT Great grey walter Phylloscopus torchiloides LC NT Great grey woodpecker Phylloscopus suratius LC NT Red-throated pipit Anthus cervinus LC NT Red-throated pipit Anthus cervinus LC NT Red-throated Phylloscopus trachiloides LC NT Great reed-warbler Acrocephalus dumetorum LC NT Arctic warbler Phylloscopus trachiloides LC NT Arctic warbler Phylloscopus trachiloides LC NT Arctic warbler Phylloscopus trachiloides LC NT Northern nutcracker Nucifraga caryocatactes LC NT Whinchat Saxicola rubetra LC NT Northern nutcracker					R
Spotled crake Porzana porzana LC VU B Corncrake Crex crex LC NT B Ruff Calidris pugnax LC VU Great snipe Gallinago media NT NT B Black-tailed godwit Limosa limosa NT VU B Bar-tailed godwit Limosa lapponica NT VU B Eurasian curlew Numenius arquata NT NT LC NT Herring gull Larus fuscus LC VU Black tern Chlidonias niger LC VU B Back tern Chlidonias niger LC VU B Great grey owl Strix nebulosa LC VU B Common swift Apus apus LC VU B Common swift Apus apus LC VU B Common hoopoe Upupa epops LC RE Green woodpecker Picus viridis LC NT Black woodpecker Dendrocopos minor LC NT Three-toed woodpecker Picoides tridactylus LC NT B Collared sand martin Riparia riparia LC NT Northern house martin Delichon urbicum LC VU River warbler Acrocephalus dumetorum LC NT Great reed-warbler Acrocephalus dumetorum LC NT Arctic warbler Phylloscopus torchiloides LC NT Arctic warbler Phylloscopus torchiloides LC NT Arctic varbler Phylloscopus torchiloides LC NT Arctic varbler Phylloscopus torchiloides LC NT Morthern nutcracker Nucifraga caryocatactes LC NT Whinchat Saxicola rubetra LC NT Worthern nutcracker Nucifraga caryocatactes LC NT Whinchat Saxicola rubetra LC NT Northern nutcracker					
Corncrake Crex crex Ruff Calidris pugnax Creat snipe Gallinago media NT NT B Black-tailed godwit Limosa limosa NT VU B Bar-tailed godwit Limosa lapponica NT VU B Eurasian curlew Numenius arquata NT NT Lesser black-backed Gull Larus fuscus LC NT Herring gull Larus argentatus LC VU B Bagle-owl Bubo bubo LC VU B Eagle-owl Strix nebulosa LC VU B Common swift Apus apus LC VU B Common hoopoe Upupa epops LC RE Green woodpecker Picus viridis LC NT B Lesser spotted woodpecker Picus viridis LC NT B Sky lark Alauda arvensis LC NT B Sky lark Alauda arvensis LC NT B Northern house martin Delichon urbicum LC VU Red-writer Arcocephalus arundinaceus LC NT Regults' Arcocephalus arundinaceus LC NT Regults' Red-worbler Arcocephalus arundinaceus LC NT Regults' Red-worbler Arcocephalus arundinaceus LC NT Red-worbler Phylloscopus borealis LC NT Red-worbler Phylloscopus broadinaceus LC NT Red-worbler Regulus Regulus LC NT Red-worther LC NT Red-worbler Regulus regulus LC NT Northern nutcracker Nucifraga cargocatactes LC NT Northern nutcracker Nocifraga cargocatactes LC NT Northern nutcracker					
Ruff Great snipe Gallinago media NT NT B Black-tailed godwit Limosa limosa NT CR Bar-tailed godwit Limosa lapponica NT VU B Eurasian curlew Numenius arquata NT NT Lesser black-backed Gull Larus fuscus LC NT Herring gull Larus argentatus LC VU Black tern Chlidonias niger LC VU B Great grey owl Great grey owl Strix nebulosa Great grey owl Kingfisher Alcedo atthis Common swift Apus apus LC VU Kingfisher Alcedo atthis Common hoopoe Upupa epops LC RE Green woodpecker Picus viridis Black woodpecker Dryacapus martius LC NT Black woodpecker Picoides tridactylus LC NT Black alduda arvensis LC NT Northern house martin Delichon urbicum Northern house martin Phylloscopus borealis LC NT Green is Aerocephalus dumetorum LC NT Green reed-warbler Aerocephalus arundinaceus LC NT Green reed-warbler Phylloscopus borealis LC NT Northern nutcracker Nucifraga caryocatactes LC NT Whinchat Saxicola rubetra LC NT Northern nutcracker Nucifraga caryocatactes LC NT Northern nutcracker LC NT Northern nutcracker Nucifraga caryocatactes LC NT Northern nutcracker LC NT Northern nutcracker Nucifraga caryocatactes LC NT Northern nutcracker LC NT Northern nutcracker Nucifraga caryocatactes LC NT Northern nutcracker		·			
Great snipe Black-tailed godwit Limosa limosa Bar-tailed godwit Limosa limosa Bar-tailed godwit Limosa limosa Bar-tailed godwit Limosa lapponica NT VU B Lesser black-backed Gull Larus fuscus LC NT Herring gull Larus argentatus LC VU Black tern Chlidonias niger LC VU B Eagle-owl Bubo bubo LC VU Kingfisher Alpus apus Common swift Apus apus LC VU Kingfisher Alcedo atthis LC VU B Black woodpecker Picus viridis LC NT Blesser spotted woodpecker Dendrocopos minor Three-toed woodpecker Picoides tridactylus LC NT BSky lark Alauda arvensis LC NT Northern house martin Delichon urbicum Red-throated pipit Anthus pratensis NT NT Red-throated pipit Anthus cervinus Black red-warbler Acrocephalus arundinaceus Coldrest Regulus regulus Black redstart Phoenicurus ochruros LC NT Whinchat Northern nutcracker Nucifraga caryocatactes LC NT Northern nutcracker					Ь
Black-tailed godwit Bar-tailed godwit Bar-tailed godwit Limosa lapponica NT VU B Eurasian curlew Numenius arquata NT NT Lesser black-backed Gull Larus fuscus LC NT Herring gull Larus argentatus LC VU Black tern Chlidonias niger LC VU B Eagle-owl Bubo bubo LC VU B Common swift Apus apus LC VU Kingfisher Alcedo atthis Common hoopoe Upupa epops Green woodpecker Picus viridis LC NT Black woodpecker Dendrocopos minor Three-toed woodpecker Picoides tridactylus Sky lark Alauda arvensis LC NT Northern house martin Delichon urbicum River warbler Bluth's reed-warbler Acrocephalus arundinaceus Acrocephalus arundinaceus LC NT Green in Acrocephalus arundinaceus LC NT Greenish warbler Phylloscopus trochiloides LC NT Regults regulus Black redstart Phoenicurus ochruros LC NT Whinchat Northern nutcracker Nucifraga caryocatactes LC NT Northern nutcracker					R
Bar-tailed godwit Limosa lapponica NT VU B Eurasian curlew Numenius arquata NT NT NT Lesser black-backed Gull Larus fiscus LC NT Herring gull Black tern Chlidonias niger LC VU B Eagle-owl Bubo bubo LC VU B Great grey owl Apus apus LC VU B Common swift Apus apus LC VU B Common hoopoe Upupa epops Green woodpecker Picus viridis LC NT Black woodpecker Dendrocopos minor LC NT Bleeser spotted woodpecker Picoides tridactylus LC NT Bleeser spotted woodpecker Picoides tridactylus LC NT Northern house martin Delichon urbicum LC NT Northern house martin Delichon urbicum LC VU Meadow pipit Anthus pratensis NT NT Red-throated pipit Anthus cervinus LC NT Blyth's reed-warbler Acrocephalus dumetorum LC NT Great reed-warbler Arcocephalus arundinaceus LC NT Greenish warbler Phylloscopus borealis LC NT Northern nutcracker Nucifraga caryocatactes LC NT Northern nutcracker	·				Ь
Eurasian curlew Lesser black-backed Gull Larus fuscus LC NT Herring gull Larus argentatus LC VU Black tern Chlidonias niger LC VU B Great grey owl Common swift Apus apus Common hoopoe Upupa epops LC VU Black woodpecker Alcedo atthis LC NT Black woodpecker Dryocopus martius LC NT Collared sand martin Riparia riparia LC NT Northern house martin Delichon urbicum LC VU Meadow pipit Anthus cervinus LC NT Blyth's reed-warbler Acrocephalus dumetorum Arctic warbler Phylloscopus borealis LC NT Collareds and resis LC NT Greenish warbler Acrocephalus arundinaceus LC NT Arctic warbler Phyeloscopus borealis LC NT Whinchat Saxicola rubetra Nucifraga caryocatactes LC NT LC NT Northern nutcracker					R
Lesser black-backed Gull Herring gull Larus argentatus LC VU Black tern Chlidonias niger LC VU Black tern Chlidonias niger LC VU B Eagle-owl Bubo bubo LC VU B Great grey owl Common swift Apus apus Common hoopoe Upupa epops LC RE Green woodpecker Picus viridis LC NT Black woodpecker Picus viridis LC NT Black woodpecker Dendrocopos minor LC NT Delichon urbicum Northern house martin Delichon urbicum Neadow pipit Anthus pratensis NT Red-throated pipit Anthus cervinus LC NT Blyth's reed-warbler Acrocephalus arundinaceus LC NT Arctic warbler Phylloscopus borealis LC NT Northern nutcracker Nucifraga caryocatactes LC NT Northern nutcracker Nucifraga caryocatactes LC NT Northern nutcracker LC NT Northern nutcracker					D
Herring gull Black tern Chlidonias niger LC VU B Eagle-owl Bubo bubo LC VU B Great grey owl Great grey owl Common swift Apus apus Kingfisher Alcedo atthis Common hoopoe Upupa epops LC RE Green woodpecker Picus viridis LC NT Black woodpecker Dryocopus martius LC NT Black woodpecker Dendrocopos minor LC NT Three-toed woodpecker Picoides tridactylus LC NT Sky lark Alauda arvensis LC NT Collared sand martin Riparia riparia Northern house martin Delichon urbicum Meadow pipit Anthus pratensis NT Red-throated pipit Anthus cervinus LC NT Blyth's reed-warbler Acrocephalus dumetorum LC NT Great reed-warbler Arcocephalus arundinaceus LC NT Arctic warbler Phylloscopus borealis LC NT Whinchat Saxicola rubetra Nucifraga caryocatactes LC NT Worthern nutcracker					
Black tern Chlidonias niger LC VU B Eagle-owl Bubo bubo LC VU B Great grey owl Strix nebulosa LC NT B Common swift Apus apus LC VU B Common hoopoe Upupa epops LC RE Green woodpecker Picus viridis LC NT B Lesser spotted woodpecker Dendrocopos minor LC NT B Sky lark Alauda arvensis LC NT B Sky lark Alauda arvensis LC NT Northern house martin Delichon urbicum LC NT NOrthern doughed pipit Anthus cervinus LC NT Red-throated pipit Anthus cervinus LC NT Blyth's reed-warbler Acrocephalus arundinaceus LC NT Greenish warbler Phylloscopus trochiloides LC NT Greenish warbler Phylloscopus trochiloides LC NT Greenish warbler Phylloscopus borealis LC NT Goldcrest Regulus regulus LC NT Horthern nutcracker Nucifraga caryocatactes LC NT LC NT Greenish varbler LC NT Greenish warbler Phylloscopus borealis LC NT Northern nutcracker Nucifraga caryocatactes LC NT Northern nutcracker Nucifraga caryocatactes LC NT Northern nutcracker Nucifraga caryocatactes LC NT LC NT Northern nutcracker Nucifraga caryocatactes LC NT Northern nutcracker Nucifraga caryocatactes LC NT Northern nutcracker Nucifraga caryocatactes LC NT Northern nutcracker LC NT Northern nutcracker Nucifraga caryocatactes					
Eagle-owlBubo buboLCVUBGreat grey owlStrix nebulosaLCNTBCommon swiftApus apusLCVUKingfisherAlcedo atthisLCVUBCommon hoopoeUpupa epopsLCREGreen woodpeckerPicus viridisLCNTBlack woodpeckerDryocopus martiusLCNTLesser spotted woodpeckerDendrocopos minorLCNTThree-toed woodpeckerPicoides tridactylusLCNTSky larkAlauda arvensisLCNTCollared sand martinRiparia ripariaLCNTNorthern house martinDelichon urbicumLCNTMeadow pipitAnthus pratensisNTNTRed-throated pipitAnthus cervinusLCVURiver warblerLocustella fluviatilisLCNTBlyth's reed-warblerAcrocephalus dumetorumLCNTGreat reed-warblerAcrocephalus arundinaceusLCNTGreenish warblerPhylloscopus trochiloidesLCNTArctic warblerPhylloscopus borealisLCENGoldcrestRegulus regulusLCNTBlack redstartPhoenicurus ochrurosLCNTWhinchatSaxicola rubetraLCNTNorthern nutcrackerNucifraga caryocatactesLCNT	3 3				R
Great grey owl Common swift Apus apus Common swift Apus apus Common hoopoe Common hoop					
Common swift Apus apus Alcedo atthis LC VU Kingfisher Alcedo atthis LC VU B Common hoopoe Upupa epops LC RE Green woodpecker Picus viridis LC NT Black woodpecker Dendrocopos minor LC NT Three-toed woodpecker Picoides tridactylus LC NT B Sky lark Alauda arvensis LC NT Collared sand martin Riparia riparia LC NT Northern house martin Delichon urbicum Anthus pratensis NT NT Red-throated pipit Anthus cervinus LC VU Acrocephalus arundinaceus LC NT Regulus regulus Regulus regulus Black redstart Phoenicurus ochruros LC NT Northern nutcracker LC NT VU LC NT Acrocephalus arundinaceus LC NT Acrocephalus regulus LC NT Acrocet Regulus regulus LC NT Acrocet NT Acrocet Nucifraga caryocatactes LC NT Northern nutcracker					
Kingfisher Alcedo atthis Common hoopoe Upupa epops LC RE Green woodpecker Picus viridis LC NT Black woodpecker Dryocopus martius LC NT Lesser spotted woodpecker Dendrocopos minor LC NT Three-toed woodpecker Picoides tridactylus LC NT Sky lark Alauda arvensis LC NT Collared sand martin Riparia riparia LC NT Northern house martin Delichon urbicum LC VU Meadow pipit Anthus pratensis NT NT Red-throated pipit Anthus cervinus LC VU River warbler Locustella fluviatilis LC NT Great reed-warbler Acrocephalus arundinaceus Creenish warbler Phylloscopus trochiloides Acrocephalus regulus Black redstart Phoenicurus ochruros LC NT Whinchat Saxicola rubetra Nucifraga caryocatactes LC NT N					Ь
Common hoopoe Green woodpecker Picus viridis Black woodpecker Dryocopus martius LC NT Black woodpecker Dendrocopos minor LC NT Three-toed woodpecker Picoides tridactylus LC NT Black woodpecker Picoides tridactylus LC NT Collared sand martin Riparia riparia LC NT Northern house martin Delichon urbicum Neadow pipit Anthus pratensis NT NT Red-throated pipit Anthus cervinus LC VU River warbler Locustella fluviatilis Blyth's reed-warbler Acrocephalus arundinaceus Greenish warbler Phylloscopus trochiloides Arctic warbler Regulus regulus Black redstart Phoenicurus ochruros LC NT Northern nutcracker Nucifraga caryocatactes LC NT N					R
Green woodpecker Picus viridis LC NT Black woodpecker Dryocopus martius LC NT B Lesser spotted woodpecker Dendrocopos minor LC NT Three-toed woodpecker Picoides tridactylus LC NT Sky lark Alauda arvensis LC NT Collared sand martin Riparia riparia LC NT Northern house martin Delichon urbicum LC VU Meadow pipit Anthus pratensis NT NT Red-throated pipit Anthus cervinus LC VU River warbler Locustella fluviatilis LC NT Blyth's reed-warbler Acrocephalus dumetorum LC NT Great reed-warbler Acrocephalus arundinaceus LC NT Greenish warbler Phylloscopus trochiloides LC NT Arctic warbler Phylloscopus borealis LC EN Goldcrest Regulus regulus LC VU Black redstart Phoenicurus ochruros LC NT Whinchat Saxicola rubetra LC NT Northern nutcracker Nucifraga caryocatactes LC NT	~				Ь
Black woodpecker Lesser spotted woodpecker Dendrocopos minor Lesser spotted woodpecker Three-toed woodpecker Picoides tridactylus Le NT B Sky lark Alauda arvensis Le NT Collared sand martin Riparia riparia Le NT Northern house martin Delichon urbicum Meadow pipit Anthus pratensis Red-throated pipit Anthus cervinus River warbler Locustella fluviatilis Le NT Blyth's reed-warbler Acrocephalus arundinaceus Greenish warbler Arctic warbler Phylloscopus trochiloides Le NT Arctic warbler Regulus regulus Black redstart Phoenicurus ochruros Le NT Whinchat Saxicola rubetra Nucifraga caryocatactes Le NT Le NT NT NT NT NT Red-throated pipit Anthus cervinus Le NT Le NT Le NT Le NT Coustella fluviatilis Le NT Coustella fluviatilis Le NT Acrocephalus arundinaceus Le NT Acrocephalus arundinaceus Le NT Arctic warbler Phylloscopus borealis Le NT Arctic NT Whinchat Northern nuteracker	·				
Lesser spotted woodpeckerDendrocopos minorLCNTThree-toed woodpeckerPicoides tridactylusLCNTSky larkAlauda arvensisLCNTCollared sand martinRiparia ripariaLCNTNorthern house martinDelichon urbicumLCVUMeadow pipitAnthus pratensisNTNTRed-throated pipitAnthus cervinusLCVURiver warblerLocustella fluviatilisLCNTBlyth's reed-warblerAcrocephalus dumetorumLCNTGreat reed-warblerAcrocephalus arundinaceusLCNTGreenish warblerPhylloscopus trochiloidesLCNTArctic warblerPhylloscopus borealisLCENGoldcrestRegulus regulusLCVUBlack redstartPhoenicurus ochrurosLCNTWhinchatSaxicola rubetraLCNTNorthern nutcrackerNucifraga caryocatactesLCNT					В
Three-toed woodpecker					J
Sky larkAlauda arvensisLCNTCollared sand martinRiparia ripariaLCNTNorthern house martinDelichon urbicumLCVUMeadow pipitAnthus pratensisNTNTRed-throated pipitAnthus cervinusLCVURiver warblerLocustella fluviatilisLCNTBlyth's reed-warblerAcrocephalus dumetorumLCNTGreat reed-warblerAcrocephalus arundinaceusLCNTGreenish warblerPhylloscopus trochiloidesLCNTArctic warblerPhylloscopus borealisLCENGoldcrestRegulus regulusLCVUBlack redstartPhoenicurus ochrurosLCNTWhinchatSaxicola rubetraLCNTNorthern nutcrackerNucifraga caryocatactesLCNT					В
Collared sand martinRiparia ripariaLCNTNorthern house martinDelichon urbicumLCVUMeadow pipitAnthus pratensisNTNTRed-throated pipitAnthus cervinusLCVURiver warblerLocustella fluviatilisLCNTBlyth's reed-warblerAcrocephalus dumetorumLCNTGreat reed-warblerAcrocephalus arundinaceusLCNTGreenish warblerPhylloscopus trochiloidesLCNTArctic warblerPhylloscopus borealisLCENGoldcrestRegulus regulusLCVUBlack redstartPhoenicurus ochrurosLCNTWhinchatSaxicola rubetraLCNTNorthern nutcrackerNucifraga caryocatactesLCNT		-			J
Northern house martin Delichon urbicum Meadow pipit Anthus pratensis NT NT Red-throated pipit Anthus cervinus LC VU River warbler Locustella fluviatilis LC NT Blyth's reed-warbler Acrocephalus dumetorum LC NT Great reed-warbler Acrocephalus arundinaceus LC NT Greenish warbler Phylloscopus trochiloides LC NT Arctic warbler Phylloscopus borealis LC EN Goldcrest Regulus regulus Black redstart Phoenicurus ochruros LC NT Northern nutcracker					
Meadow pipitAnthus pratensisNTNTRed-throated pipitAnthus cervinusLCVURiver warblerLocustella fluviatilisLCNTBlyth's reed-warblerAcrocephalus dumetorumLCNTGreat reed-warblerAcrocephalus arundinaceusLCNTGreenish warblerPhylloscopus trochiloidesLCNTArctic warblerPhylloscopus borealisLCENGoldcrestRegulus regulusLCVUBlack redstartPhoenicurus ochrurosLCNTWhinchatSaxicola rubetraLCNTNorthern nutcrackerNucifraga caryocatactesLCNT		, ,			
Red-throated pipitAnthus cervinusLCVURiver warblerLocustella fluviatilisLCNTBlyth's reed-warblerAcrocephalus dumetorumLCNTGreat reed-warblerAcrocephalus arundinaceusLCNTGreenish warblerPhylloscopus trochiloidesLCNTArctic warblerPhylloscopus borealisLCENGoldcrestRegulus regulusLCVUBlack redstartPhoenicurus ochrurosLCNTWhinchatSaxicola rubetraLCNTNorthern nutcrackerNucifraga caryocatactesLCNT					
River warbler Blyth's reed-warbler Acrocephalus dumetorum Creat reed-warbler Acrocephalus arundinaceus Creenish warbler Arctic warbler	· ·				
Blyth's reed-warblerAcrocephalus dumetorumLCNTGreat reed-warblerAcrocephalus arundinaceusLCNTGreenish warblerPhylloscopus trochiloidesLCNTArctic warblerPhylloscopus borealisLCENGoldcrestRegulus regulusLCVUBlack redstartPhoenicurus ochrurosLCNTWhinchatSaxicola rubetraLCNTNorthern nutcrackerNucifraga caryocatactesLCNT	· ·				
Great reed-warbler Acrocephalus arundinaceus Greenish warbler Arctic warbler Arct					
Greenish warbler Phylloscopus trochiloides LC NT Arctic warbler Phylloscopus borealis LC EN Goldcrest Regulus regulus LC VU Black redstart Phoenicurus ochruros LC NT Whinchat Saxicola rubetra LC NT Northern nutcracker Nucifraga caryocatactes LC NT					
Arctic warbler Phylloscopus borealis LC EN Goldcrest Regulus regulus LC VU Black redstart Phoenicurus ochruros LC NT Whinchat Saxicola rubetra LC NT Northern nutcracker Nucifraga caryocatactes LC NT					
Goldcrest Regulus regulus Black redstart Phoenicurus ochruros LC NT Whinchat Saxicola rubetra LC NT Northern nutcracker Nucifraga caryocatactes LC NT					
Black redstartPhoenicurus ochrurosLCNTWhinchatSaxicola rubetraLCNTNorthern nutcrackerNucifraga caryocatactesLCNT					
Whinchat Saxicola rubetra LC NT Northern nutcracker Nucifraga caryocatactes LC NT					
Northern nutcracker Nucifraga caryocatactes LC NT					
9 9					
	Spotted nutcracker	Nucifraga caryocatactes macrorhynchos			

Common name	n name Latin name			AH, F
Common starling	Sturnus vulgaris		VU	
Twite	Linaria flavirostris	LC	VU	
Common rosefinch	Carpodacus erythrinus	LC	VU	
Lapland longspur	Calcarius lapponicus	LC	VU	
Yellowhammer	Emberiza citrinella	LC	VU	
Ortolan bunting	Emberiza hortulana	LC	VU	В
Rustic bunting	Emberiza rustica	VU	VU	
Reed bunting	Emberiza schoeniclus	LC	VU	
Corn bunting	Emberiza calandra		EN	
Mammals				
Eurasian otter	Lutra lutra	NT	NT	B, N
Grey wolf	Canis lupus		VU	В, Р
Brown bear	Ursus arctos		NT	Ν
Lynx	Lynx lynx		VU	F
Wolverine	Gulo gulo		VU	В,Р

19.6. List of main bibliographic references (to be annexed)

Voxnadalen

- Ekeland, K (2006) "Ovanåkersbygden med Voxnan och fäbodskogen. En studie av förutsättningarna att bilda Biosfärområde i Ovanåker. (First pilot study exploring the possibilities of establishing a Unesco Biosphere Reserve in Ovanåker municipality.)", Pilot study, Ovanåkers municipality.
- Berglund, O, Törngren, Å (2013) "Bruka utan att förbruka. Förstudie till kandidatansökan för att utveckla biosfärområdet: Hälsingebygden i Voxnadalen. (Second pilot study exploring the possibilities of establishing a Unesco Biosphere Reserve in Ovanåker municipality.)", Pilot study, Ovanåkers municipality.

Decorated Farm Houses of Hälsingland

- Örhnell, G & Yunchen, S (2017) "Attitude, activity and destination brand identity among Swedish entrepreneurs in heritage tourism. A case study of the UNESCO site of decorated farmhouses in Hälsingland.", Degree project work, 15 ECTS, Uppsala University, id:1113603 at: http://www.diva-portal.org
- Akander, J & Morberg, Å (2017) "Sustainability of world heritage: who inherits the ownership of decorated farmhouses of Hälsingland?", In: Fagerström, A & Cunningham, GM. 2017. A good life for all. Essays on sustainability celebrating 60 years of making life better. ISBN 978-91-7527-174-3
- Paju, M (2016) "Hälsingegården i omvandling. En studie av världsarvsprocessen i Hälsingland./The Decorated Farms of Hälsingland in transition a study of a World Heritage process in Hälsingland.", PhD Thesis, Acta Universitatis agriculturae Sueciae 2016:60. ISBN 978-978-91-576-8622-0
- Grundberg, P & Häll, F (2016) "Energieffektivisering av en Hälsingegård med avseende på bevarandekrav. (Energy efficiency of a decorated farmhouse in Hälsingland with respect to conservation requirements.)", Degree project work, 15 ECTS, University of Gävle. id:955225 at: http://www.diva-portal.org
- Svenshammar, I (2015) "Tillgänglighetsanpassning av världsarvsmärkta hälsingegårdar. Dilemmat mellan bevarandekrav och krav på tillgänglighet. (The World Heritage of The Decorated Farmhouses of Hälsingland and the dilemma between conservation requirements and accessibility.)", Degree project work, 15 ECTS, University of Gävle. id:822231 at: http://www.diva-portal.org
- Lundin, S (2015) "Lokalitet, globalitet och folklighet: Hälsingegårdarna som världsarv. (Locality, globality and popularity: The Decorated Farm Houses of Hälsingland as a World Heritage.)", Degree project work, 30 ECTS, Uppsala University. id:814496 at: http://www.diva-portal.org

- Knutsson, J (2015) "Hälsinglands möbel- och inredningsmåleri: En forskningsöversikt. (Furnishing and interior painting in Hälsingland: a research survey.)" In: RIG Kulturhistorisk tidskrift. nr 1
- Nyström, I & Wilken, S (2015) "FT-Raman analyses of dyes and lac pigments in folk arts and crafts in the interiors of Decorative Farmhouses of Hälsingland, Sweden, UNESCO World Heritage", Book of abstracts. 8th International Conference on the Application of Raman spectroscopy in Art and Archaeology Wroclaw 1–5 September 2015, Polen.
- Jakobsson, S & Marklund, J (2013) "Hälsingegårdarna som världsarv. Möjligheter och svårigheter som världsarvsägare. (The Decorated Farm Houses of Hälsingland as a World Heritage. Possibilities and challenges for farm house owners.)", Degree project work, 15 ECTS, University of Gävle. id:633076 at: http://www.diva-portal.org
- Göllas, M, Lööv, L & Kristofers, SE (2012) "7 världsarvsgårdar i Hälsingland. (7 World Heritage farms in Hälsingland.)" Publishing house Sju Gårdar, Järvsö. ISBN 978-91-637-1350-7
- Bedoire, F & Hogdal, L (2000) "Den stora Hälsingegården: gårdar och befolkning i Voxnans dalgång. (The grand Decorated Farm Houses of Hälsingland: farms and population in the Voxnan valley.)" Publishing house Byggförlaget. ISBN 9179881971

Swedish summer farms

- Linkowski, W (2017) "Managing mountains, past and present conditions for traditional summer farming and sami reindeer husbandry in northern Scandinavia.", PhD Thesis, Acta Universitatis agriculturae Sueciae 2017:80. ISBN 978-91-7760-050-3
- Ekeland, K (2014) "Mångfaldens utmark. (The ecological and cultural diversity of traditional pastoral farm lands.)", Publishing house Carlsson Bokförlag. ISBN 978-91-7331-618-7
- Tunón, H, Bele, B, Axelsson Linkowski, W & Kvarnström, M (2014) "Slutrapport. Utmarksbete ett biologiskt kulturarv som en resurs för en hållbar framtid. (Final report: The ecological and cultural heritage of traditional pastoral farming a resource for a sustainable future.)", CBM:s skriftserie nr 82. Centrum för Biologisk Mångfald, Uppsala & Bioforsk Midt-Norge, Stjordal. ISBN 978-91-89232-93-8
- Eriksson, K (2014) "Arkeologisk undersökning Våsbo Fäbodar. (An archaeological investigation of Våsbo summer farm.)", Balder arkeologi och kulturhistoria, Rapport 2014:01. samla.raa.se/xmlui/handle/raa/7735
- Eriksson, C (2013) "Fäboden som politiskt rum. Att vara fäbodbrukare i den gemensamma jordbrukspolitiken./The Summer Farm as a Political Space: Being a Summer Farmer in the Common Agricultural Policy.", PhD Thesis, Acta Universitatis agriculturae Sueciae 2013:25. ISBN 978-91-576-7788-4
- Håård, U (2013) "Kan man leva på mat? Lokal utveckling och nyföretagande genom närproduktion en processtudie från Hälsingland. (Is it possible to sustain a livelihood on local food production? Local development and new enterprise through local food production a case study from Hälsingland.)", In: Rytkönen, P, Bonow, M, Wramner, P. 2013. Från matproduktion till gastronomi. Södertörn University. ISBN 978-91-975017-7-4
- Eriksson, C (2011) "What is traditional pastoral farming? The politics of heritage and 'real values' in Swedish summer farms (fäbodbruk).", Pastoralism 1:25. https://doi.org/10.1186/2041-7136-1-25
- Larsson, J (2009) "Fäbodväsendet 1550–1920: Ett centralt element i Nordsveriges jordbrukssystem. (Swedish Summer Farms during the time period 1550–1920: a central part of the agricultural system in Northern Sweden.)", PhD Thesis, Sveriges Lantbruksuniversitet. Acta Universitatis agriculturae Sueciae vol. 2009:51. ISBN 978–91–794–8228–2

Forest Finns or burnbeating Finns

Welinder, S (2016) "Vilka var och är skogsfinnarna? En historisk begreppsdiskussion. (Which were and are the Forest Finns?. A conceptual discussion in a historical perspective.)", Finnbygdens Förlag, Falun, ISBN 978-91-88644-34-3

- Welinder, S (2014) "Skogsfinsk arkeologi: etnicitet i det materiella. (The archeology of Forest Finns: ethnicity in the material.)", Finnbygdens Förlag, Falun, ISBN 91-88644-30-8
- Wedin, M (2014) "Skogsfinnarna i Skandinavien. (The fForest Finns in Scandinavia.)", Finnbygdens Förlag, Falun, ISBN 91-88644-32-4
- Bergholm, H (2013) "Minne och livsmönster. Skogsfinsk identitet i tre undersökta bosättningar från tidigmodern tid. (Reminiscence and life styles. The identity of Forest Finns in three investigated settlements from early modern time.)", Degree project work, 15 ECTS, Lund University., lup. lub.lu.se/student-papers/record/4227753
- Wedin, M (2007) "Den skogsfinska kolonisationen i Norrland. (*The colonisation of Forest Finns in Northern Sweden.*)", PhD Thesis, published in book form by Finnbygdens Förlag, Falun., ISBN 91-88644-16-2
- Wedin, M (2004) "Den skogsfinska kolonisationen i Alfta, Bollnäs och Hanebo. (The colonisation of Forest Finns in Alfta, Bollnäs och Hanebo.)", Finnbygdens Förlag, Falun, ISBN 91-88644-06-5

Terrestrial ecosystems and forestry

- von Schenck, A & Berglin, N (2016) "Region Gävleborgs förutsättningar och möjligheter i en framtida bioekonomi. (The conditions and possibilites for Gävleborg County in a future bioeconomy.)", NiNa Innovation AB.
- Johnson, S (2014) "Retention forestry as a conservation measure for boreal forest ground vegetation.", PhD Thesis, Acta Universitatis agriculturae Sueciae 2014:96. ISBN 978-91-576-8140-9
- Hansen, J (2014) "Detaljerad landskapsanalys och utveckling av Sässmanområdet. (Detailed landscape analysis and development proposal for the Natura 2000 area Sässman.)", Ovanåkers kommun 2014-02.
- Nordström EM (2003) "Människan i urskogen vegetationshistoria i Hamra nationalpark under 2500 år. (The man and the virgin forest vegetation history of Hamra Nationalpark during 2500 years.)", Svensk Botanisk Tidsskrift 97:1
- Nord, B, Unger, G & Lidén, S-Å, Staland, P (1989) "Guldådern i din skog. Kvalitetsproduktion av tallvirke. (The golden vein in your forest. Quality production of pine timber.)", Skogsvårdsstyrelsen and Mellanskog.
- Björklund, G (1985) "Geovetenskapliga naturvärden inom Voxnans dalgång mellan Vallhagaforsen och Siksjön. (Geological monuments and natural values within the Voxnan valley.)", Länsstyrelsen Gävleborg id:880171 at: http://www.diva-portal.org

Aquatic ecosystems and resources

- Nerhagen, L & Jonsson, M (2017) "Sportfiske och fisketurism för landsbygdens utveckling: Om intäktspotential, framgångsfaktorer och förvaltning av gemensamma naturresurser. (Development of recreational fishing and fishing tourism as a way to support living and working in rural areas. Revenues, success factors and managment of common natural resources.)", Jordbruksverket Rapport 2017:18. id:1147894 at: http://www.diva-portal.org
- Zetterlund, S (2017) "Potential för återintroduktion av lax (Salmo salar L.) i Bollnäsströmmarna: en sårbarhetsanalys./Potential for reintroduction of Atlantic salmon (Salmo salar L.) in Bollnäsströmmarna, Sweden: a population viability analysis.", Degree project work, 15 ECTS, Karlstad University. id:1107626 at: http://www.diva-portal.org
- Andersson-Sköld, Y & Nyberg, L (2016) "Effective and sustainable flood and landslide risk reduction measures: An investigation of assessment frameworks.", International Journal of Disaster Risk Science, Vol. 7 (4), 374–392.
- Hallgren, P (2016) "Fiskevårdsplan Ljusnan 2016. Restaureringsplan för vattendrag inom Ljusnans tillrinningsområde. (Action plan regarding restoration of river ecosystems and fish conservation measures in Ljusdals municipality.)", Ljusdals kommun 2016–12–12.
- Andersson, S (2015) "Mapping uncertainties. A case study on a hydraulic model of the river Voxnan.", Degree project work, 30 ECTS, KTH Royal Institute of Technology. id:855446 at: http://www.diva-portal.org

- Rickström, D (2014) "Levande vatten en förstudie om fiskevårdsåtgärder Ovanåkers kommun. (Living waters a pilot study regarding restoration of river ecosystems and fish conservation measures in Ovanåkers municipality.)", Ljusnan Voxnans Vattenvårdsförbund 2014–11–03.
- Englund, D (2006) "Syrgasrika hyporheiska flödens påverkan på förekomst av juvenila flodpärlmusslor (Margaritifera margaritifera). (The relationship between oxygenrich hyporheic flows and the occurrence of juvenile freshwater pearl mussels (Margaritifera margaritifera). A study from a tributary to Voxnan.)", Degree project work, 30 ECTS, Uppsala University.

History and archeology

- Eriksson, K (2015) "Kartering och skadeinventering av erosionshotade fornlämningar vid Getryggen. (Mapping and damage survey of ancient monuments subject to erosion.)", Balder Arkeologi och Kulturhistoria, Rapport 2015:03.
- Eriksson, K (2015) "Kulturhistorisk studie av Sässmanområdet. (Survey highlighting the cultural history and values of the Natura 2000-area Sässman.)", Balder Arkeologi och Kulturhistoria, Rapport 2015.
- Eriksson, K (2014) "Fornlämningar och kulturmiljöer i Ovanåkers kommun. (Ancient monuments and historical environments in Ovanåkers municipality.)", Balder Arkeologi och Kulturhistoria, Rapport 2014:02.
- Wejryd, C (2002) "Läsarna som brände böcker: Erik Janson och erikjansarna i 1840-talets Sverige./The book burning lay readers: Erik Jansson and the Erikjansonists in Sweden during the 1840's.", PhD Thesis, Uppsala University, Published in book form by Svenska kyrkohistoriska föreningen. ISBN 91-86024-06-X
- Eriksson Trenter, A (2002) "Anspråk och argumentation: En studie av användning och uttolkning av lag vid naturresurskonflikter i nordvästra Hälsingland, ca 1830–1870. (Use, interpretation and practice of law during law cases concerning natural resources in north-west Hälsingland, year 1830–1870.)", PhD Thesis, Uppsala University, Acta Universitatis Upsaliensis. ISBN 91–554–5428-3

Society and sustainable development

- Schultz, L & Heinrup, M (2017) "Swedish biosphere reserves as arenas for implementing the 2030 Agenda. Analysis and practice.", Naturvårdsverket Rapport 6742, ISBN 978-91-620-6742-7 http://naturvardsverket.se/Om-Naturvardsverket/Publikationer/
- Karlsson, Johan (2017) "Energieffektiv samhällsplanering med hjälp av multikriterianalys: Fallstudie i Ovanåkers kommun. (Incorporating climate and environmental aspects in spatial planning using GIS and Multicriteria Analysis. A case-study from Ovanåkers municipality.)", Degree project work, 15 ECTS, University of Gävle. id:1163320 at: http://www.diva-portal.org
- Wahlström, N (2016) "Gemensamt ansvar? En studie av flyktingmottagande och civilsamhälle i Ovanåkers kommun. (The role of civil society and official agencies during reception of refugees in Ovanåkers municipality a survey.)", Degree project work, 15 ECTS, Swedish University of Agricultural Sciences.
- Lundberg, I (2016) "Miljökonsekvensbeskrivningens roll i översiktplaner. En granskning med fokus på transparens, integrering och avvägningar./The role of Environmental Impact Assessments in comprehensive plans. A review with focus on transparency, integration and trade-offs.", Degree project work, 15 ECTS, Swedish University of Agricultural Sciences.
- Edvardsson, M (2015) "Jämställdhetsintegrering i den fysiska planeringen: Normer, genuskontrakt och samhällsstrukturer som påverkar jämställdhetsarbetet. (Integrating equality in comprehensive plans. Values, gender equality and social structures.)", Degree project work, 15 ECTS, Uppsala University. id:790838 at: http://www.diva-portal.org
- Kellner, E & Attorps, I (2014) "Kollegialt lärande om progression i biologi- och matematikundervisning. (The study concerns joint learning between fellow teachers in order to progress the students learning in biology and mathematics. The study is based on a collaboration between teachers at the primary school Alftaskolan, Ovanåkers municipality, and researchers at Gävle University.)", Nämnaren No. 4.

Olsson, C (2013) "En förstudie om generering och sammansättningen av hushållsavfall i Ovanåkers kommun. (Generation and composition of household waste in Ovanåkers municipality – a pilot study.)", Degree project work, Linnaeus University. id:635135 at: http://www.diva-portal.org

Feldreich, A (2007) "Vargen och känslorna. En artikelserie om människorna som lever nära vargen. (An article series describing the emotions of people living near a wolf territory.)", Degree project work, 15 ECTS, Södertörn University. id:15223 at: http://www.diva-portal.org

19.7. Original Endorsement letters according to paragraph 5

For endorsement letters only written in swedish follows a translation to english after the swedish original.

Dnr 3414-2018



Mats Hindström 010-225 14 33 mats.hindstrom@lansstyrelsen.se

Biosfärområde Voxnadalen

Rekommendationsbrev

Rekommendation

Med detta rekommendationsbrev vill Länsstyrelsen i Gävleborgs län formellt visa sitt stöd för ansökan till UNESCO i september 2018 om att bilda Biosfärområde Voxnadalen. Vi ser fram emot att området blir en del av ett världsomfattande nätverk för hållbar utveckling.

Länsstyrelsen i Gävleborgs län anser att detta arbete, som strävar efter långsiktigt hållbar utveckling i flera avseenden, är ett angeläget projekt och ligger i linje med rådande ambitioner i samhället. Ambitioner som ger sig uttryck för landets miljömålsarbete, i framtagandet av regionala handlingsplaner för grön infrastruktur och strävandena att arbeta i samverkan med många olika aktörer med ett underifrån perspektiv.

På Länsstyrelsens vägnar,

Bún

Per Bill

Landshövding

4.11

Translation of Endorsement letter from the County Administrative Board of Gävleborg (Länsstyrelsen Gävleborg)

Endorsement letter

Recommendation

This letter of recommendation is a formal statement from the County Administrative Board of Gävleborg in support of the application presented to UNESCO in September 2018 to designate Voxnadalen as a Biosphere reserve. We are looking forward to seeing the area become part of a global network for sustainable development.

The County Administrative Board of Gävleborg considers this work, which strives for long-term sustainable development in a number of ways, an important project in line with current ambitions in society. These ambitions are manifested in the work with Sweden's environmental objectives, in developing regional action plans for green infrastructure and in the aim of conducting collaborative work with many different interested parties through a bottom-up perspective.

On behalf of the County Administrative Board Per Bill County Governor

511-2953-2018





Naturvårdsenheten Björn Forsberg Direkt 010-2250239 Bjorn.Forsberg@lansstyrelsen.se Koordinator Biosfärområde Voxnadalen Hanna Alfredsson Ovanåkers kommun Långgatan 24 828 80 Edsbyn

Rekommendation

Med detta rekommendationsbrev vill Länsstyrelsen i Dalarnas län formellt visa sitt stöd för ansökan till Unesco 2018 om att bilda Biosfärområde Voxnadalen. Vi ser fram emot att området blir en del av ett världsomfattande nätverk för hållbar utveckling.

Länsstyrelsen i Dalarnas län anser att detta arbete, som strävar efter långsiktigt hållbar utveckling i flera avseenden, är ett angeläget projekt och ligger i linje med rådande ambitioner i samhället. Ambitioner som ger sig uttryck för landets miljömålsarbete, i framtagandet av regionala handlingsplaner för grön infrastruktur och strävandena att arbeta i samverkan med många olika aktörer med ett underifrån perspektiv.

På Länsstyrelsens vägnar,

Björn Forsberg

Naturvårdsdirektör

Translation of Endorsement letter from the County Administrative Board of Dalarna County (*Länsstyrelsen Gävleborg*)

Endorsement letter

Recommendation

This letter of recommendation is a formal statement from the County Administrative Board of Dalarna County in support of the application presented to UNESCO in September 2018 to designate Voxnadalen as a Biosphere reserve. We are looking forward to seeing the area become part of a global network for sustainable development.

The County Administrative Board of Dalarna County considers this work, which strives for long-term sustainable development in a number of ways, an important project in line with current ambitions in society. These ambitions are manifested in the work with Sweden's environmental objectives, in developing regional action plans for green infrastructure and in the aim of conducting collaborative work with many different interested parties through a bottom-up perspective.

On behalf of the County Administrative Board Björn Forsberg Head of Environmental Protection Unit



SKRIVELSE 2018-05-17 Ärendenr:

Ärendenr: NV-03812-18

Ovanåkers kommun Hanna Alfredsson 828 80 Edsbyn

Rekommendationsbrev inför bildandet av biosfärområde Voxnadalen

Efter önskemål från biosfärkandidaturen om ett rekommendationsbrev vill Naturvårdsverket framhålla följande.

Naturvårdsverket anser att Voxnadalen är en lämplig kandidat till att bli ett nytt biosfärområde i Sverige och ger sitt fulla stöd till ansökan. Naturvårdsverket anser vidare att området kommer kunna spela en viktig roll som nationell förebild i arbetet med långsiktigt hållbar utveckling.

Naturvårdsverket har följt arbetet med att bilda biosfärområde Voxnadalen sedan starten och även bidragit ekonomiskt till kandidaturen.

Grundläggande för biosfärområden är att biologisk och kulturell mångfald ska bevaras samtidigt som social och ekonomisk utveckling gynnas. Dokumentationen i ansökan är omfattande och ger en bild av ett område rikt på natur- och kulturmiljövärden och en bred kunskapsbas.

Den breda gruppen intressenter bakom ansökan, från såväl offentlig som privat och ideell sektor, visar på ett stort lokalt engagemang och ett brett förankringsarbete.

Naturvårdsverket anser att ansökan är väl genomarbetad och att man på ett tydligt sätt hanterat de många remissinstansernas synpunkter, vilket utvecklat och stärkt ansökan. Man har på ett föredömligt sätt inlett arbetet med en utvecklingsplan för 2020-2025.

För Naturvårdsverket

Claes Svedfindh, Avdelningschef Naturavdelningen

BESŐK: STOCKHOLM – VALHALLAVÄGEN 195 ÖSTERSUND – FORSKARENS VÄG 5, HUS UB

POST: 106 48 STOCKHOLM TEL: 010-698 10 00 FAX: 010-698 16 00

E-POST: REGISTRATOR@NATURVARDSVERKET.SE INTERNET: WWW.NATURVARDSVERKET.SE

Translation of Endorsement letter from the Swedish Environmental Protection Agency (*Naturvårdsverket*)

Recommendation letter regarding the planned Voxnadalen Biosphere Reserve

A recommendation letter concerning the planned Voxnadalen Biosphere Reserve has been requested by the Biosphere Candidate Voxnadalen project, and the Swedish Environmental Protection Agency (EPA) wishes to declare the following.

The Swedish EPA considers Voxnadalen a suitable candidate regarding the establishment of a new UNESCO biosphere reserve in Sweden, and fully supports the application. Further, the Swedish EPA believes that Voxnadalen can play a key role at the national level regarding the long-term work for a sustainable development.

The Swedish EPA has followed the Biosphere Candidate Voxnadalen project since the very start, and also provided economical support to the candidature.

Fundamental for biosphere reserves is to conserve biological and cultural diversity, while at the same time socio-cultural and economic development is being strengthened. The documentation in the application is comprehensive and describes an area rich in biological values, cultural heritage environments and a broad knowledge basis.

The broad array of stakeholders involved in the application, from municipalities and public authorities to the private sector and volunteer based organisations, is evidence of a strong local commitment and a broad public consultation process.

The Swedish EPA considers the application to be thorough and that the many comments received during the public consultation process has been clearly handled, which has evolved and strengthened the application. The organization behind the Biosphere Candidate Voxnadalen has in an exemplary way initiated the work with a Development Plan (period 2020–2025) for the planned biosphere reserve.

On behalf of the Swedish Environmental Protection Agency, Claes Svedlindh, Head of Department (Nature Unit)



Endorsement of Application for UNESCO Biosphere Reserve status

Rekommendationsbrev för ansökan till Unesco om att utnämnas till Biosfärområde.

With this letter Region Gävleborg wishes to provide a formal endorsement of the application to UNESCO in September 2018 to create Voxnadalen biosphere reserve. Region Gävleborg looks forward to becoming a part the worldwide network of Biosphere reserves.

For several years Region Gävleborg has been working actively with the biosphere reserve candidate. Region Gävleborg undertakes to play its part to help realise the aims and objectives for the biosphere reserve.

Med detta brev vill Region Gävleborg formellt visa sitt stöd för ansökan till Unesco i september 2018 om att bilda Biosfärområde Voxnadalen. Vi ser fram emot att bli en del av ett världsomfattande nätverk för hållbar utveckling.

Region Gävleborg har under flera år följt arbetet inom biosfärkandidatområdet Voxnadalen. Region Gävleborg kommer vara behjälplig för att förverkliga biosfärområdets mål och vision

Region Gävleborg

Gävle 2018-03-20

President of the Sustainable DevelopmentCommittee/Regionråd



Endorsement of Application for UNESCO Biosphere Reserve status Rekommendationsbrev för ansökan till Unesco om att utnämnas till Biosfärområde.

With this letter Ovanåkers Municipality wishes to provide a formal endorsement of the application to UNESCO in September 2018 to create Voxnadalen Biosphere Reserve. Ovanåkers Municipality looks forward to become a part the Worldwide Network of Biosphere Reserves.

Ovanåkers Municipality has been actively supporting the biosphere reserve candidate process, from the very beginning, when the idea of a biosphere reserve in Voxnadalen was born, until today with a finalized UNESCO application in hand. We already have one of UNESCO's World Heritage Sites in the municipality, the Decorated Farmhouses of Hälsingland, and consider the planned Voxnadalen Biosphere Reserve as a good complement to establish a strong brand and create a coherent whole for Voxnadalen, with both awards reinforcing the other and contributing to positive synergies for the benefit of both local inhabitants and the environment. Ovanåkers Municipality undertakes to play its part to help realise the aim and objectives for the biosphere reserve.

Med detta brev vill Ovanåkers kommun formellt visa sitt stöd för ansökan till Unesco i september 2018 om att bilda Biosfärområde Voxnadalen. Vi ser fram emot att bli en del av ett världsomfattande nätverk för hållbar utveckling.

Ovanåkers kommun har under flera år stöttat och följt arbetet inom biosfärkandidatområdet Voxnadalen. Ovanåkers kommun kommer fortsätta att aktivt stötta och vara behjälplig för att förverkliga biosfärområdets mål och visioner.

Signatur/Signature

2018-05-31

Datum/Date

Yoomi Renström

Kommunairåd/Deputy Mayor Ovanåkers kommun



Endorsement of Application

2018-04-20

Dnr 2014-00227

Environmental coordinator Gunilla Jonsson Tfn: 0278 – 250 00

E-post: gunilla.a.jonsson@bollnas.se

Biosfärskontoret Ovanåkers kommun 828 80 Edsbyn

Endorsement of Application for UNESCO Biosphere Reserve status

With this letter Bollnäs municipality wants to confirm a formal endorsement of the application to UNESCO in September 2018 for Voxnadalen. The municipality looks forward to become a part of the worldwide network of Biosphere reserves.

For several years Bollnäs municipality has followed the work of the biosphere reserve candidate. The municipality has cooperated with other members in the proposed area to develop an application. Bollnäs municipality will play its part to help realise the aim and objectives for the biosphere reserve.

Marie Centerwall

Chairman of the municipality board





Endorsement of Application for UNESCO Biosphere Reserve status Rekommendationsbrev för ansökan till Unesco om att utnämnas till Biosfärområde

With this letter, Ljusdals kommun wants to confirm a formal endorsement of the application to UNESCO in September 2018 for Voxnadalen. Ljusdals kommun looks forward to become a part of the worldwide network of Biosphere reserves.

For several years, Ljusdals kommun has followed the work of the biosphere reserve candidate. Ljusdals kommun undertakes to play its part to help realise the aim and objectives for the biosphere reserve.

Med detta brev vill Ljusdals kommun formellt visa sitt stöd för ansökan till Unesco i september 2018 om att bilda Biosfärsområde Voxnadalen. Vi ser fram emot att bli en del av ett världsomfattande nätverk för hållbar utveckling.

Ljusdals kommun har under flera år följt arbetet inom biosfärskandidatområdet Voxnadalen. Ljusdals kommun kommer att vara behjälplig för att förverkliga biosfärsområdets mål och visioner.

Lars Molin

Mayor of the Executive Committee Kommunstyrelsens ordförande

Datum

2018-04-16

2018-04-16

Nicklas Bremefors Municipal Chief

Kommunchef

Datum





Endorsement of Application for UNESCO Biosphere Reserve status Rekommendationsbrev för ansökan till Unesco om att utnämnas till Biosfärområde.

With this letter The Swedish Forest Agency wants to confirm a formal endorsement of the application to UNESCO in September 2018 for Voxnadalen. The Swedish Forest Agency looks forward to become a part of the worldwide network of Biosphere reserves.

For several years The Swedish Forest Agency has followed the work of the biosphere reserve candidate. The Swedish Forest Agency undertakes to play its part to help realise the aim and objectives for the biosphere reserve.

Med detta brev vill Skogsstyrelsen (distrikt Gävleborg) formellt visa sitt stöd för ansökan till Unesco i september 2018 om att bilda Biosfärområde Voxnadalen. Vi ser fram emot att bli en del av ett världsomfattande nätverk för hållbar utveckling.

Skogsstyrelsen har under flera år följt arbetet inom biosfärkandidatområdet Voxnadalen. Skogsstyrelsen kommer vara behjälplig för att förverkliga biosfärområdets mål och visioner.

On behalf of The Swedish Forest Agency/På Skogsstyrelsens vägnar,

Patrik Karlsson,

Distriktschef Gävleborg/District manager Gävleborg County

k Kongon

Signatur/Signature

Datum/Date

20180403

Endorsement of Application for UNESCO Biosphere Reserve status

With this letter Svenska Fönster wants to confirm a formal endorsement of the application to UNESCO in September 2018 for Voxnadalen. As the largest company in the area, sustainability and environment work are highly prioritized for us. Both towards the vicinity and through the products that we produce.

Svenska Fönster looks forward to becoming a part of the worldwide network of sustainable development, which is an integrated part of our own company strategy.

For several years Svenska Fönster has followed the work of the biosphere reserve candidate. Svenska Fönster undertakes to play its part to help realise the aim and objectives for the biosphere reserve.


Signature

Date

27/3 - 201R

Beatrice Kortner Henriksson

CEO



Endorsement of Application for

UNESCO Biosphere Reserve status

With this letter the Swedish Society for Nature Conservation (SSNC) in Gävleborg county wants to confirm a formal endorsement of the application to UNESCO in September 2018 for Voxnadalen. We look forward to becoming a part the worldwide network of Biosphere reserves.

For several years SSNC in Gävleborg county has followed the work of the biosphere reserve candidate. We appreciate the broad coordination of stakeholders to preserve Voxnadalen's biodiversity, ecosystems and cultural environment values while developing the area in a socio-cultural and economically sustainable way. SSNC in Gävleborg county undertakes to play its part to help realise the aim and objectives for the biosphere reserve.

Swedish Society for Nature Conservation in Gävleborg county

Signature

Date

Stig Hammarsten Chairman of the Board



Endorsement of Application for UNESCO Biosphere Reserve status Rekommendationsbrev för ansökan till Unesco om att utnämnas till Biosfärområde.

With this letter Federation of Swedish Farmers wants to confirm a formal endorsement of the application to UNESCO in September 2018 for Voxnadalen. Federation of Swedish Farmers looks forward to become a part the worldwide network of Biosphere reserves.

For several years Federation of Swedish Farmers has followed the work of the biosphere reserve candidate. Federation of Swedish Farmers undertakes to play its part to help realise the aim and objectives for the biosphere reserve.

Med detta brev vill Lantbrukarnas Riksförbund formellt visa sitt stöd för ansökan till Unesco i september 2018 om att bilda Biosfärområde Voxnadalen. Vi ser fram emot att bli en del av ett världsomfattande nätverk för hållbar utveckling.

Lantbrukarnas Riksförbund har under flera år följt arbetet inom biosfärkandidatområdet Voxnadalen. Lantbrukarnas Riksförbund kommer vara behjälplig för att förverkliga biosfärområdets mål och visioner.

Signature

Date

Maria Jonsson

The region's President



Endorsement of Application for UNESCO Biosphere Reserve status Rekommendationsbrev för ansökan till Unesco om att utnämnas till Biosfärområde.

With this letter the Swedish Biodiversity Centre (CBM) wants to confirm a formal endorsement of the application to UNESCO in September 2018 for Voxnadalen. CBM looks forward to indirectly become a part the worldwide network of Biosphere reserves.

CBM has followed the process already from the first vision of becoming a biosphere reserve candidate in the Voxnadalen. Dr Tunón attended the first meeting at the Swedish Environmental Agency early 2004 when the idea started to take form as well as the first local candidate workshop in Alfta in May 2006. Through the years the process has led to a more elaborated concept and CBM undertakes to play its part to help realise the aim and objectives for the biosphere reserve.

Med detta brev vill Centrum för biologisk mångfald (CBM) formellt visa sitt stöd för ansökan till Unesco i september 2018 om att bilda Biosfärområde Voxnadalen. Vi ser fram emot att indirekt bli en del av ett världsomfattande nätverk för hållbar utveckling.

CBM har följt processen från den allra första visionen om en ansöka om en biosfärkandidatur i området Voxnadalen. Dr Tunón deltog i ett första samrådsmöte på Naturvårdsverket tidigt 2004 där de första tankarna på en biosfärskandidatur väcktes och senare i den första lokala workshopen som hölls i Alfta i maj 2006. Genom åren har processen lett till ett alltmer genomarbetat koncept och CBM kommer att vara behjälplig för att förverkliga biosfärområdets mål och visioner.

Signature

Date

Håkan Tunón (Namnförtydligande) Senior Research Officer (Position)

Signature

Date

Tuija Hilding-Rydevik (*Namnförtydligande*) Head of Department (*Position*) 7/3/18

7/3/18



Gävle 2017-06-12

Ovanåkers kommun Långgatan 24 828 80 Edsbyn

Avsiktsförklaring

Angående framtida samverkan mellan Biosfär Voxnadalen och Högskolan i Gävle.

Den 16 mars 2017 träffades Hanna Alfredsson, som är koordinatorn för ansökan för Biosfär Voxnadalen, och Nils Ryrholm och Kaisu Sammalisto från Högskolan i Gävle. Innehållet i Utvecklingsplanen för Biosfär Voxnadalen, som ansökan gäller, är i linje med Högskolans vision och verksamhetsidé. Därför ser Högskolan flera möjliga samarbetsområden både inom utbildning och forskning.

Några exempel på möjliga samarbetsområden:

- GIS för att skapa överblick och kartlägga olika egenskaper i olika biotoper
- fortsätta den pågående forskningen på Hälsingegårdar och deras kulturmiljöer
- använda skogen som pedagogisk miljö för studenter och integration av nyanlända
- studier av vattenkvalitet i olika vattendrag och undersöka möjliga förbättringar
- utveckling av turistindustri baserad på skogen som rekreation för olika grupper

Högskolan förklarar härmed sin avsikt att samarbeta med Biosfären Voxnadalen, men hur det framtida samarbetet utformas bestäms av parterna om ansökan blir godkänd.

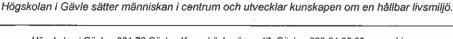
Med vänliga hälsningar

Maj-Britt Johansson

Rektor

Högskolan i Gävle

SE-80176 Gävle





Translation of Endorsement letter from the University of Gävle (Högskolan i Gävle)

Declaration of intent

Concerning future collaboration between Biosphere Voxnadalen and the University of Gävle.

On the 16 March 2017, Hanna Alfredsson, who is coordinator for the Biosphere Voxnadalen application, met with Nils Ryrholm and Kaisu Sammalisto from the University of Gävle. The content of the management strategy for Biosphere Voxnadalen, the application in question, is in line with the visions, ideas and plans of the University of Gävle. Consequently, the University visualises several possible fields of collaboration within both education and research.

A few examples of possible fields of collaboration:

- GIS applications to create an overview and to map features in biotopes.
- Continue the current research on the Decorated Hälsingland Farmhouses and their cultural heritage.
- Use of the forest as an educational environment for students and for integration of people newly settled in Sweden.
- Studies of the quality of water in rivers and streams and investigating possibilities for improvements.
- Development of a tourism industry based on the forest as recreation for various groups

The University thereby declares its intent to collaborate with the Biosphere Voxnadalen. The form of this future collaboration will be determined by the involved parties if the application is approved.

Yours Sincerely Maj-Britt Johansson Vice Chancellor



Endorsement of Application for UNESCO Biosphere Reserve status Rekommendationsbrev för ansökan till Unesco om att utnämnas till Biosfärområde.

With this letter Carnivore center The Big 5 wants to confirm a formal endorsement of the application to UNESCO in September 2018 for Voxnadalen. The center looks forward to become a part the worldwide network of Biosphere reserves.

For several years the carnivore center has followed the work of the biosphere reserve candidate. The Carnivore center undertakes to play its part to help realise the aim and objectives for the biosphere reserve.

Med detta brev vill Rovdjurscentret De 5 Stora formellt visa sitt stöd för ansökan till Unesco i september 2018 om att bilda Biosfärområde Voxnadalen. Vi ser fram emot att bli en del av ett världsomfattande nätverk för hållbar utveckling.

Rovdjurscentret har under flera år följt arbetet inom biosfärkandidatområdet Voxnadalen och kommer vara behjälpligt för att förverkliga biosfärområdets mål och visioner.

Signature

Date

2018-05-03

Benny Gäfvert

Manager



Förbundet Svensk Fäbodkultur och utmarksbruk (FSF)

Swedish association for transhumance, pastoralism and culture heritage in outland use

Recommendation to the Application for UNESCO Biosphere Reserve status Rekommendationsbrev för ansökan till Unesco om att utnämnas till Biosfärområde.

With this letter FSF wishes to provide a formal recommendation to the application to UNESCO in September 2018 to create Biosphere Reserve Voxnadalen. We looks forward to become a part in this context, and thereby become a part in the worldwide network of Biosphere reserves.

FSF have had some interaction with the biosphere reserve candidate in recent years. We intend to be a part and support the work to realise the aims and objectives for the biosphere reserve.

Med detta brev vill FSF formellt visa sitt stöd för ansökan till Unesco i september 2018 om att bilda Biosfärområde Voxnadalen. Vi ser fram emot att bli en part i detta sammanhang, och därigenom i det världsomfattande nätverket för hållbar utveckling.

FSF har under senare år haft viss samverkan med biosfärkandidatområdet Voxnadalen. FSF har för avsikt att delta och medverka i det fortsatta arbetet för att förverkliga biosfärområdets syften och mål.

Signature/Signatur

Kristian Olofsson

FSF Chairman/ordförande

www.fabod.nu

Jalen 2018-06-1

Date/Datum

19.8. Further supporting documents.

A list of all annex appended to this application:

- Annex III Development plan and a description of the organisational structure (file name: AnnexIII—DevelopmentPlanAndOrganisation.pdf)
- Annex IV Environmental objectives in Ovanåker Municipality (file name: AnnexIV-OvanakerEnvironmentalGoals.pdf)
- Annex V Environmental objectives in Ljusdal Municipality (file name: AnnexV-LjusdalEnvironmentalGoals.pdf)
- Annex VI Environmental objectives in Bollnäs Municipality (file name: AnnexVI-BollnasEnvironmentalGoals.pdf)

20. ADDRESSES

20.1. Contact address of the proposed biosphere reserve:

Voxnadalen Biosphere Reserve Ovanåkers Kommun (Ovanåker Municipality) 828 32 Edsbyn Sweden

Telephone: +46 271-57000 E-mail: info@voxnadalen.org Web site: www.voxnadalen.org

20.2. Administering entity of the core areas:

Länsstyrelsen Gävleborg (Gävleborg County Administrative Board)

801 70 Gävle Sweden

E-mail: gavleborg@lansstyrelsen.se Telephone: +46 10 225 10 00

20.3. Administering entity of the buffer zones:

Ovanåkers Kommun (Ovanåker Municipality) 828 80 Edsbyn Sweden

E-mail: kommun@ovanaker.se Telephone: +46 271 570 00

Ljusdals Kommun (Ljusdal Municipality)

827 80 Ljusdal

Sweden

E-mail: kommun@ljusdal.se Telephone: +46 651 180 00

Bollnäs Kommun (Bollnäs Municipality)

821 80 Bollnäs

Sweden

E-mail: bollnas@bollnas.se Telephone: +46 278 250 00 Rättviks Kommun (Rättvik Municipality)

795 80 Rättvik Sweden

E-mail: rattvik@rattvik.se Telephone: +46 248 700 00

Skogsstyrelsen, Gävleborgs distrikt (Swedish Forest Agency, Gävleborg district)

Västra vägen 52 803 24 Gävle Sweden

E-mail: skogsstyrelsen@skogsstyrelsen.se

Telephone: +46 26 23 51 00

20.4. Administering entity of the transition area:

The administering entities of the entire transition area are the same as the administering entities given in Section 20.3.

Part III

Annex

Annex I to the Biosphere Reserve Nomination Form, January 2013–

MABnet Directory of Biosphere Reserves Biosphere Reserve Description

Administrative details

Country: Sweden

Name of BR: Voxnadalen

Year designated:

Administrative authorities: Biosphere Coordination Office and the County Administrative

Boards of Gävleborg and Dalarna. Name Contact: Hanna Alfredsson

Contact address: phone: +46 271 - 57 000

address: Biosphere Reserve Voxnadalen, Ovanåkers kommun, 82880 Edsbyn, Sverige

e-mail: info@voxnadalen.org
Related links: www.voxnadalen.org

Social networks: Facebook: www.facebook.com/biosfarivoxnadalen

Instagram: @Voxnadalen

Description

General description:

Voxnadalen Biosphere Reserve is situated in the northern Scandinavian zone of coniferous forest. The geographical area of the biosphere reserve largely encompasses the catchment area of the River Voxnan and involves two Swedish provinces: Hälsingland and Dalarna. Extensive boreal woodlands dominate the north-western and less populated parts, while open farmland is more common in the south-easterly more densely populated areas. The River Voxnan runs through the whole area.

Voxnadalen is rich in nature and cultural history values. In the biosphere reserve, one of the few untouched coniferous forests in mid-Sweden is still standing (Hamra National Park), while the upper part of the River Voxnan is today the only long unregulated forest river left, with rapids and fall, in southern Norrland. So far, a total of 274 and 16 nationally and internationally red-listed species, respectively, have been observed in the area. Further, the transhumance practice of summer farming is a characteristic feature and an important part of the cultural heritage of the area. The best preserved summer farm buildings of the county, with their pasture and cultivated fields, are situated in the biosphere reserve. One of these summer farms is today protected as a cultural heritage reserve.

Historically, the ecosystem services that the area has generated for farmers have had a significant role to play in the economy, development and cultural history of the area. This is evidenced by the unique, well preserved decorated farmhouses of Hälsingland that are now a valuable historical record of the areas development. The Decorated Farmhouses of Hälsingland were designated a World Heritage Site by UNESCO in 2009.

Characteristic of Voxnadalen is its entrepreneurial spirit and small-scale business activity, and also strong social networks in the form of Free Churches and sports clubs. The areas around the two largest urban centres, Edbsyn and Alfta, have evolved over the years from farming communities into industrialised communities. In addition to forestry and timber processing activity, there are many companies and businesses involved in engineering and the development of modern technology. Volunteer-run community activity is a major force for stimulating engagement and a sense of fellowship in Voxnadalen, where the number of clubs and societies is amongst the highest in Sweden.

Major ecosystem type: Forests, lakes, rivers and streams, wetlands, grassland, farmland and communities

Major habitats & land cover types:

Bioclimatic zone: Semi-arid and Dry Subhumid Location: (latitud & longitud) 61 31'49 N, 15 30'10 E

Total Area (ha): 341,533 ha Core area(s): 7,751 ha Buffer zone(s): 109,606 ha Transition area(s): 224,176 ha Different existing zonation: N/A

Altitudinal range (metres above sea level): 51 m to 686 m

Zonation map(s): See page 6.2 and detailed maps in section 19.1.1. Maps are also found at

www.voxnadalen.org/nomination-form

Main objectives of the biosphere reserve

Brief description (13.1)

The main objective of the Voxnadalen Biosphere Reserve is to act as a neutral and inclusive forum for collaboration, for the benefits of residents and local and regional stakeholders. Collaboration is achieved by taking an integrated approach that incorporates all three aspects of sustainable development – the environmental, the social and the economic – into the process. Three focus areas guide the work of the biosphere reserve – 'Forest as a sustainable development', 'Living water' and 'An open, living landscape' – and represent the areas where Voxnadalen is well placed to provide the World Network of Biosphere Reserves with examples of good practice.

Research

Brief description (16.1.1)

Voxnadalen Biosphere Reserve shall actively support the research and environmental education that takes place at the three adjacent universities University of Gävle, Dalarna University and Mid Sweden University. All three universities conduct research of great relevance for the biosphere reserves three focus areas; 'Forestry as a sustainable resource', 'Living water' and 'An open, living landscape'. The universities conduct research on the Decorated Farmhouses of Hälsingland World Heritage Site, ecotourism, biology, solar energy, energy efficiency in built environments, geographical information systems (GIS) and the development of new bio-based and sustainable materials of cellulose fibers, among others.

Monitoring

Brief description (16.1.1)

In Sweden, environmental monitoring of land, water, air and other natural resources is coordinated at a national and regional level. At the local level both municipalities and voluntary sector organisations, and the two together, conduct projects that contribute to the environmental monitoring of the land and water in Voxnadalen. For example, the municipalities in Voxnadalen have conducted surveys of the River Voxnan and its tributaries to produce new municipal fisheries management plans.

Specific variables

Abiotic		Biodiversity		
Abiotic factors	X	Afforestation/Reforestation	X	
Acidic deposition/Atmospheric factors		Algae		
Air quality	X	Alien and/or invasive species	Х	
Air temperature	X	Amphibians	X	
Climate, climatology		Arid and semi-arid systems		
Contaminants	X	Autoecology		
Drought		Beach/soft bottom systems		
Erosion		Benthos	Х	
Geology	X	Biodiversity aspects	X	
Geomorphology		Biogeography		
Geophysics		Biology	X	
Glaciology		Biotechnology		
Global change	X	Birds	X	
Groundwater	X	Boreal forest systems	X	
Habitat issues	X	Breeding	X	
Heavy metals	X	Coastal/marine systems		
Hydrology	X	Community studies		
Indicators	X	Conservation	X	
Meteorology	X	Coral reefs		
Modeling	X	Degraded areas		
Monitoring/methodologies	X	Desertification		
Nutrients	X	Dune systems		
Physical oceanography		Ecology	X	
Pollution, pollutants		Ecosystem assessment	X	
Siltation/sedimentation		Ecosystem functioning/structure	X	
Soil	X	Ecosystem services	X	
Speleology		Ecotones		
Topography	X	Endemic species		
Toxicology		Ethology		
UV radiation	X	Evapotranspiration	X	
		Evolutionary studies/Palaeoecology		
		Fauna	X	
		Fires/fire ecology	X	
		Fishes	X	
		Flora	X	
		Forest systems	X	
		Freshwater systems	X	
		Fungi	X	
		Genetic resources	X	
		Genetically modified organisms		
		Home gardens	X	
		Indicators		
		Invertebrates	X	
		Island systems/studies		
		Lagoon systems		
		Mammals	X	
		Mangrove systems		

Abiotic	Biodiversity		
	Mediterranean type systems		
	Microorganisms	X	
	Migrating populations	X	
	Modeling	X	
	Monitoring/methodologies	X	
	Mountain and highland systems		
	Natural and other resources	X	
	Natural medicinal products	X	
	Perturbations and resilience	Х	
	Pests/Diseases		
	Phenology	Х	
	Phytosociology/Succession		
	Plankton	X	
	Plants	X	
	Polar systems	Х	
	Pollination	Х	
	Population genetics/dynamics	X	
	Productivity	X	
	Rare/Endangered species	Х	
	Reptiles	X	
	Restoration/Rehabilitation		
	Species (re) introduction		
	Species inventorying	X	
	Sub-tropical and temperate rainforest		
	systems		
	Taxonomy		
	Temperate forest systems	X	
	Temperate grassland systems	X	
	Tropical dry forest systems		
	Tropical grassland and savannah		
	systems		
	Tropical humid forest systems		
	Tundra systems	\mathbb{I}^{-}	
	Vegetation studies	X	
	Volcanic/Geothermal systems		
	Wetland systems	Х	
	Wildlife	X	

Socio-economic		Integrated monitoring	
Agriculture/Other production systems	X	Biogeochemical studies	
Agroforestry		Carrying capacity	
Anthropological studies		Climate change	X
Aquaculture		Conflict analysis/resolution	X
Archaeology	Х	Ecosystem approach	X
Bioprospecting		Education and public awareness	X
Capacity building		Environmental changes	X
Cottage (home-based) industry	Х	Geographic Information System, GIS	X
Cultural aspects	Х	Impact and risk studies	
Demography		Indicators	Х
Economic studies		Indicators of environmental quality	

Socio-economic		Integrated monitoring		
Economically important species	X	Infrastructure development		
Energy production systems	X	Institutional and legal aspects		
Ethnology/traditional	X	Integrated studies		
practices/knowledge				
Firewood cutting	X	Interdisciplinary studies		
Fishery	X	Land tenure		
Forestry	X	Land use/Land cover	Х	
Human health	X	Landscape inventorying/monitoring	Х	
Human migration	X	Management issues		
Hunting	X	Mapping	Х	
Indicators	X	Modelling	X	
Indicators of sustainability		Monitoring/methodologies	X	
Indigenous people's issues		Planning and zoning measures	X	
Industry	X	Policy issues	X	
Livelihood measures	X	Remote sensing		
Livestock and related impacts	X	Rural systems	X	
Local participation	X	Sustainable development/use	Х	
Micro-credits		Transboundary issues/measures		
Mining	X	Urban systems		
Modelling		Watershed studies/monitoring	X	
Monitoring/methodologies	X			
Natural hazards	X			
Non-timber forest products	X			
Pastoralism				
People-Nature relations	X			
Poverty				
Quality economies/marketing				
Recreation	X			
Resource use	X			
Role of women	X			
Sacred sites	Х			
Small business initiatives	Х			
Social/Socio-economic aspects	Х			
Stakeholders' interests	Х			
Tourism	X			
Transports	X			

Annex II to the Biosphere Reserve Nomination Form, January 2013-

Promotion and Communication Materials For the Proposed Biosphere Reserve

This pictures are free to use. The pictures are available at: www.voxnadalen.org/nomination-form



Filename: frontpagepicture.jpg



Filename: jon-lars.jpg



Filename: Vasbo.jpg



Filename: alftacentrum.jpg



Filename: vangsbo.jpg